INSTRUCTIONS FOR COMPLETING THE FLORIDA UNIFORM TRAFFIC CRASH REPORT FORMS

HSMV 90010S



STATE OF FLORIDA Department of Highway Safety and Motor Vehicles Neil Kirkman Building Tallahassee, Florida 32399-0500

Table of Contents

Introduction.	Page 2
Authorities and Statutory Requirements	Page 2
DHSMV Contact Information	Page 2
General Crash Report Information	Page 3
Event Page	Pages 4 - 12
Vehicle Page	Pages 13 – 26
Person Page	Pages 27 - 36
Narrative Page	Page 37
Diagram Page	Pages 38 - 39
Update Page	Page 39
Driver Exchange (HSMV 90006)	Pages 39 - 40
CMV Reporting	
Reporting Crashes	Pages 41 - 43
Commercial Driver License Endorsements	Page 44
GVWR/GCWR	Page 44
Vehicle Configuration	Pages 45 -46
Motor Carrier Information	Page 47
Hazardous Materials	Pages 48 – 49
Recording Parked or Stopped CMVs off the Roadway	Page 50
Appendixes	
Trailers (Appendix B)	Pages 51 - 54
County (Appendix C)	Page 55
City Code (Appendix D)	Pages 56 - 69
State/Country Abbreviation (Appendix E)	Pages 70 - 73
Work Zone Area (Appendix I)	Page 74
Appendix L: Sequence of Events Examples	Pages 75 - 77
Appendix NCIC Vehicle Style	Pages 78 - 83
Appendix NCIC Color Codes	Pages 84 - 85
Basic terms and Qualifications	Pages 86 - 103

Introduction

Authorities

The Florida Legislature The Florida Department of Highway Safety and Motor Vehicles (FLHSMV) The Federal Motor Carrier Safety Administration (FMCSA)

Statutory Requirements

- Title XXIII: Motor Vehicles (Chapters 316-325)
- Provide the most effective highway safety and enforcement programs through the use of appropriate traffic and criminal law enforcement (Chapter 321, F.S.), safety education (s. 321.071, F.S.), and administration of the traffic crash investigation process (Chapter 322 and ss. 316.065-316.069, F.S.).
- Provide assistance to local, state, and federal agencies and highway safety organizations through a comprehensive records and management information system which reflects driver (s. 322.20, F.S.) and vehicle (ss. 319.17 and 320.05, F.S.) status and traffic crash information (ss. 316.065-316.069, F.S.).
- Maintain a professional and effective driver license program which assures that only those drivers who demonstrate the necessary knowledge, skills, and abilities are permitted to operate vehicles on Florida roads (Chapter 322, F.S.); removes from the highways and/or requires further education for those drivers who demonstrate an abuse of the driving privilege (ss. 322.22-322.291, F.S.); and assures that drivers are held financially responsible for their actions (Chapters 324 and 627, Part XI, F.S.).

Florida Department of Highway Safety and Motor Vehicles contact information

Department of Highway Safety and Motor Vehicles (DHSMV) Dept. Headquarters 2900 Apalachee Parkway Tallahassee, FL 32399-0500

General Crash Report Information

Department of Highway Safety and Motor Vehicles (DHSMV) has a goal to reduce the number and severity of crashes on our roadways. The Florida Traffic Crash Report is used by Law Enforcement Officers (LEO) in Florida to report traffic crashes to the DHSMV. Traffic crashes can be reported by the use of a long or short form Florida Traffic Crash Report and must be submitted to DHSMV within 10 days of completing the investigation as required by F.S. 316.066. (The investigating LEO may retain a copy.)

It is important that those who investigate and complete traffic crash reports do so uniformly to ensure accuracy. A crash report must include a motor vehicle.

A Long Form report (HSMV 90010S) in its entirety must include a Narrative/Diagram when the following criteria are met:

- Resulted in death of, personal injury to, or any indication of complaints of pain or discomfort by any of the parties or passengers involved in the crash;
- Leaving the scene involving damage to attended vehicles or property (F.S. 316.061(1));
- Driving while under the influence (F.S. 316.193);
- Rendered a vehicle inoperable to a degree that required a wrecker to remove it from the scene of the crash; or
- Involved a commercial motor vehicle.

The Short Form (HSMV 90010S) designation is used to report other types of traffic crashes. If form HSMV 90010S is used as a Short Form Report, diagrams and narratives are not required, otherwise a Long and Short Form Report have the same requirements. (*Note: Short Form Reports, though not requiring a Narrative/Diagram, may be submitted with either or both a Narrative/Diagram. As of July 1, 2012, the shaded areas on Form HSMV 90010S are no longer applicable.*)

The Florida Traffic Crash Reports are completed by filling in the blanks with required information obtained from an investigation of the event. The investigating officer is required to select and enter a value in the appropriate data field. Some data fields are constructed to accept more than one value if warranted. The values needed to complete the event, vehicle or person sections on form HSMV 90010S, are displayed next to the data fields.

<u>Crash Report Fields:</u> Crash Characteristics Section (Event Page): This section is designed to identify overall characteristics of the Florida Traffic Crash Report (HSMV 90010S). The following are instructions for entering data into this section.

FLORIDA T	RAFFIC CRASH	REPORT		
	T FORM UPDATE		TOTAL # OF VEHICLE SEC	TION(S)
MAIL TO: DEPARTMENT	OF HIGHWAY SAFETY &	MOTOR VEHICLES	TOTAL # OF PERSON SEC	TION(S)
	ECORDS, NEIL KIRKMAN HASSEE. FL 32399-0537	BUILDING	TOTAL # OF NARRATIVE	SECTION(S)
CRASH DATE TIME OF	,	REPORTING AGENCY CASE NUMBER	HSMV CRASH REPO	RT NUMBER
CRASH IDENTIFIERS				
	Y OF CRASH	PLACE OR CITY OF CRASH	CHECK IF WITHIN	TIME REPORTED TIME DISPATCHED
TIME ON SCENE TIME CLEA	RED SCENE CHECK IF	REASON (If Investigation NOT Complete)	CITY UMITS	Notified By: 1 Motorist
ROADWAY INFORMATION (COMPLETED	10//5)		2 Lew Enforcement
CRASH OCCURRED ON STREET, ROAI			TREET ADDRESS # AT LA	TITUDE AND LONGITUDE
FEET MILES N		INTERSECTION WITH STREET, ROAD, HIGHWAY		OR FROM MILEPOST #
Road System Ide		Type of Shoulder	Type of Interse 1 Not at Intersection	ection 5 Traffic Circle
1 Interstate 4 Count 2 U.S. 5 Local 3 State 6 Turnp	ty 8 Private Roadway 9 Parking Lot Hee/Toll 77 Other, Explain In Nerretive	1 Paved 2 Unpaved 3 Curb	2 Four-Way Intersection 3 T-Intersection 4 Y-Intersection	5 Traffic Circle 6 Roundabout 7 Filve-Point, or More 77 Other, Explain in Namative
CRASH INFORMATION (CHE	CK IF PICTURES TAKEN)			
Light Condition 1 Devight 5 Dark-1 2 Dask 6 Dark-1 3 Dewn Lighted 4 Dark-Lighted 77 Offen Nerradiv 85 Unix	r, Explain in Freezing 6 Blowing Ne 1 Clear 7 Severe	sog, Smoke all/ gland, Soll, gland, Soll, gland, Soll, Crosswinds 1 Dry, 1	1 No 2 Yes, School Bus Directly involved 3 Yes, School Bus Indirectly involved 1 From	Manner of Collision/Impact 4 Sideswipe, Same Direction 5 Sideswipe, Opposite Direction 6 Rear to Side to Bear 7 Other, Explain In Nerrative to Front 8 Unknown
First Harmful Event	3 Rain Narrative	4 ice/Frost 88 Unknown	3 Angle with Fixed Object	First Harmful Event
First Harmful Event Lo within Interchange 6/ 1 No 77 2 Yes 8 Urknown 8/	Dvertum/Notover 10 Peda Inne/Explosion 11 Peda mmarzidon 11 Peda Jarge/Equipment 13 Anim sa or Shift 14 Adoto Jarge/Equipment 13 Anim sa or Shift 14 Adoto Job Verticle 15 Paris Job Verticle 15 Work Jan Into Water/Canal 25 Structure Jan Into Water/Canal 25 Structure Canao	strian 19 Impact Attenuato Icycle Cushion say Vehicle (train, 20 Bridge Overhead :	r/Crash 30 Concrete Traffic Barrier 31 Other Traffic Barrier Structure 32 Tree (standing)	Location 1 On Roadway 2 Of Roadway 3 Shoulder 4 Median 6 Gore 7 Separator 8 In Parking Lane or Zone 9 Outside Right-of-way 10 Roadside 88 Unknown
First Harmful Even		Contributing Circumstances:		ibuting Circumstances: Environment
5 Ralls 14 Ent 15 Cro	vay Grade Crossing rance/Exit Ramp ssover - Related	icy, snow 11 Obstr	Travel-Polished Surface Surface Condition (wet, , slush, etc.) uction in Roadway	
2 Intersection 17 Acc	red-Use Path or Trail eleration/Deceleration Lane ough Roadway arr, Explain In Narrative mown	1 NOTE: 45 T-00	c Control Device we, Missing or Obscured Ighwey Work Explain in Narrative 3 Physical O	Conditions 5 Animal(s) in Roadway bstruction(s) 77 Other, Explain in Namative 88 Unknown
Work Zone Related I No 2 Yes 88 Unknown	Crash in Work Zone 1 Before the First Work 7 Warning Sign 2 Advance Warning Area 3 Transition Area 4 Activity Area 5 Termination Area	Type of Work Zone I Lane Couve Lane Couve Shift/Crossover SLane Shift/Crossover SLane Shift/Crossover Substantiatent or Movieg W 77 Other, Explain in Narrath	ork	Law Enforcement In Work Zone 1No 20fflaar Present 3 Law Enforcement Vehicle Only Present
WITNESSES				
NAME		ADDRESS	CITY & STATE	ZIP CODE
NAME		ADORESS	CITY & STATE	ZIP CODE
NAME		ADDRESS	CITY & STATE	ZIP CODE
NON VEHICLE PROPERTY DAMAGE				
VEHICLE # PERSON # PROPERTY DA	MAGE - OTHER THAN VEHICLE	EST. AMOUNT OWNER'S NAME	usiness) ADDRESS	CITY & STATE ZIP CODE
VEHICLE # PERSON # PROPERTY DA	MAGE - OTHER THAN VEHICLE		Business) ADDRESS	CITY & STATE ZIP CODE
HSMV 90010 S (E) (rev 06/1)	3)			

Page ____ of ____

<u>Crash Date</u>: Enter the date of the traffic crash in month, day, and year order in the following manner: (MM/DD/YYYY)

- Display the month by using the numbers 01 through 12.
- Display the day by using the numbers 01 through 31.

- Display the appropriate year as required.

<u>Time of Crash</u>: Enter the time of day or the approximate time of day the traffic crash occurred.

- Midnight is considered AM and noon is considered PM. Use the 12-hour clock system to identify the time of the traffic crash. Do NOT use the 24-hour clock system (a.k.a. military time).

Date of Report: Enter the date of the traffic crash report in the month, day, and year order in the following manner: (MM/DD/YYYY)

- Display the month by using the numbers 01 through 12.
- Display the day by using the numbers 01 through 31.
- Display the appropriate year as required.

<u>Reporting Agency Case Number</u>: This space is used to identify the investigating law enforcement agency's report or file number.

- Enter the report or file number assigned by the agency.
- Enter the same reporting agency number or file number on each page of the report.

<u>HSMV Crash Report Number</u>: This space is used to identify the assigned eight digit crash report number. A crash report number appears on each page of the Florida Traffic Crash Report (HSMV 90010S).

- Enter the crash report number on each page of the Florida Traffic Crash Report.

CRASH IDENTIFIERS

<u>County Code</u>: This space is used to identify the county code (refer to <u>Appendix C.</u>)

- Enter the county code in the space provided.

<u>City Code</u>: This space is used to identify the city code (refer to <u>Appendix D.</u>)

- Enter the city code in the space provided.
- Enter '00' for the city code if the traffic crash occurred outside the corporate limits of the city or in an unincorporated area.

<u>County of Crash</u>: This space is used to identify the county where the traffic crash occurred. The county name must agree with the county code (refer to <u>Appendix C.</u>)

- Enter the county name as required in the space provided.
- Enter 'unknown' in the space if the county of the traffic crash is unknown.

Place or City of Crash: This space is used to identify the place or city where the traffic crash occurred.

- Enter the city name in the space provided. (note: Saint may not be abbreviated 'St.')
- Enter 'unincorporated' for the city name if the traffic crash occurred outside the corporate limits of the city or in an unincorporated area.

<u>Check if Within City Limits</u>: Place an 'X' in the box if the traffic crash occurred inside the corporate limits of the city.

<u>Time Reported</u>: Enter the time of day or the approximate time of day the traffic crash was reported to the investigating agency.

- Midnight is considered AM and noon is considered PM. Use the 12-hour clock system to identify the time of the traffic crash. Do NOT use the 24-hour clock system (a.k.a. military time).

<u>Time Dispatched</u>: Enter the time of day or the approximate time of day the investigating officer was dispatched to the scene of the traffic crash.

- Midnight is considered AM and noon is considered PM. Use the 12-hour clock system to identify the time of the traffic crash. Do NOT use the 24-hour clock system (a.k.a. military time).

<u>Time on Scene</u>: Enter the time of day or the appropriate time of day the investigating officer arrives at the scene of the traffic crash.

- Midnight is considered AM and noon is considered PM. Use the 12-hour clock system to identify the time of the traffic crash. Do NOT use the 24-hour clock system (a.k.a. military time).

<u>Time Cleared Scene</u>: Enter the time of day or the approximate time of day the traffic crash scene was cleared.

- Midnight is considered AM and noon is considered PM. Use the 12-hour clock system to identify the time of the traffic crash. Do NOT use the 24-hour clock system (a.k.a. military time).

Check if Completed/Reason (If Investigation NOT Complete)

- Place an 'X' in the box if the traffic crash investigation is complete.
- If left blank the reason field must be completed.

<u>Notified By</u>: This space identifies that Law Enforcement is completing the traffic crash report and will notify DHSMV. (This will always be Law Enforcement)

- Enter '1' in the space provided if the report is completed by a motorist.
- Enter '2' in the space provided if the report is completed by a member of law enforcement.

otorist
w Enforcement

ROADWAY INFORMATION (CHOOSE AT LEAST 1 OF 4 OPTIONS)

<u>Crash Occurred on Street, Road, Highway</u>: This space is used to identify the name of the street, road or highway where the traffic crash occurred.

- Enter the name of the street, road or highway in the space provided. List the highest class of trafficway first.
 Refer to page 1 of the Florida Traffic Crash Report, HSMV 90010S, under the category 'Road System Identifier' to determine the class of trafficway. The list is in descending order. List the next highest classification, local names, or aliases in parentheses.
- If the traffic crash occurred in a parking lot, enter the address of the parking lot. The 'At Street Address #' must be completed for parking lot crashes.
- If the traffic crash occurred on private property, enter 'private property' and the address.

Option 1:

<u>At Street Address #</u>: This space is used to identify the street address number. This is a required field if the crash occurred in a parking lot.

- Enter the street address number up to ten alpha-numeric characters in the space provided.
- If using the latitude/longitude coordinates this field is not required.
- If using distance and direction from an intersection this field is not required.
- If using distance and direction from an identified milepost this field is not required.

Option 2:

At Latitude and Longitude: This space is used to enter the latitude and longitude of the traffic crash.

- Enter the latitude and longitude coordinates using a float (two numbers to the left of the decimal point and six numbers to the right of the decimal point, i.e. -85.869586).
- If using the street name and street address number this field is not required.
- If using distance and direction from an intersection this field is not required.
- If using distance and direction from an identified milepost this field is not required.

Option 3:

<u>At/From Intersection with Street, Road, Highway</u>: This space is used to identify the distance and direction from an intersection where the traffic crash occurred.

- If using street address and number previously, this field is not required (Example A).
- If using latitude and longitute previously, this field is not required (Example A).
- If not using street address and number, or latitude and longitude, enter miles, direction and nearest intersecting street, road, highway from street road or highway on which the traffic crash occurred (Example B).
- If not using street address and number, or latitude and longitude, enter feet, direction and nearest intersecting street, road, highway from street road or highway on which the traffic crash occurred (Example B).
- If not using street address and number, or latitude and longitude, enter feet, direction and nearest intersecting street, road, highway from street road or highway on which the traffic crash occurred (Example C).

				-,,,,,,,,,,,,,,,,,,,,,,
Example A	Feet	Mile(s)	N S E W	At/From Intersection With Street, Road, Highway
Example B	Feet	Mile(s) <mark>3</mark>	N S E W	At/From Intersection With Street, Road, Highway Call Street
Example C	Feet 45	Mile(s)	N S E W	At/From Intersection With Street, Road, Highway Merritt Drive

At/From Intersection with Street, Road, Highway

Option 4:

<u>Or From Milepost #</u>: This space is used to identify the closest milepost to where the traffic crash occurred.

- Enter the milepost number into the space provided.
- If using the latitude/longitude coordinates this field is not required.
- If using distance and direction from an intersection this field is not required.
- If using a street address this field is not required.

<u>Road System Identifier</u>: This classification is used to identify the primary road system on which the traffic crash occurred. Use the highest road system classification assigned to a particular street, road or highway.

- Enter the road system identifier code in the space provided. The list provided is in descending order for codes I through 9.
- If code 77 is used, a separate notation must be made on the Florida Traffic Crash Report Narrative to explain. This notation must be listed separately below the last sentence of the narrative section.
- The road system identifier code 6 (turnpike/toll) must be entered for various urban expressway toll facilities as well as the Florida Turnpike.

Road System Identifier			
1	Interstate	6	Turnpike/Toll
2	U.S.	7	Forest Road
3	State	8	Private Roadway
4	County	9	Parking Lot
5	Local	77	Other, Explain in Narrative

<u>Type of Shoulder</u>: This classification is used to identify the type of roadway shoulder in the area of the traffic crash.

- Enter the type of shoulder code in the space provided.
- If there are two types of shoulders, such as paved and curbed, then choose the shoulder type that is closest in proximity to the traffic crash point of impact location.

Type of Shoulder			
1	Paved		
2	Unpaved		
3	Curb		

<u>Type of Intersection</u>: This classification is used to identify the type of intersection where the traffic crash occurred.

- Enter the 'Type of Intersection' code in the space provided.
- If code 77 is used, a separate notation must be made on the Florida Traffic Crash Report Narrative to explain. This notation must be listed separately below the last sentence of the narrative section.

Type of Intersection				
1	Not at Intersection	5	Traffic Circle	
2	Four-Way Intersection	6	Roundabout	
3	T-Intersection	7	Five-Point or More	
4	Y-Intersection	77	Other, Explain in Narrative	

<u>Crash Information (Check if Pictures Taken)</u>: This space is used to identify if photographs were taken at the scene of the traffic crash.

- Place an 'X' in the box if pictures were taken at the scene.

Lighting Condition: This classification is used to identify the lighting condition at the time of the traffic crash.

- Enter the lighting condition code in the space provided.
- If code 77 is used, a separate notation must be made on the Florida Traffic Crash Report Narrative to explain.
 This notation must be listed separately below the last sentence of the narrative section.

Lighting Condition			
1	Daylight	5	Dark- Not Lighted
2	Dusk	6	Dark- Unknown Lighting
3	Dawn	77	Other, Explain in Narrative
4	Dark- Lighted	88	Unknown

<u>Weather Condition</u>: This classification is used to identify the weather conditions at the time of the traffic crash.

- Enter the weather condition code at the time of the traffic crash in the space provided.
- If code 77 is used, a separate notation must be made on the Florida Traffic Crash Report Narrative to explain.
 This notion must be listed separately below the last sentence of the narrative section.

Weather Condition			
1	Clear	5	Sleet. Hail, Freezing Rain
2	Cloudy	6	Blowing Sand, Soil, Dirt
3	Rain	7	Severe Crosswinds
4	Fog, Smog, Smoke	77	Other, Explain in Narrative

Roadway Surface Condition: This classification is used to identify the surface condition of the street, road or highway at the time of the traffic crash.

- Enter the road surface condition code in the space provided. -
- -If code 77 is used, a separate notation must be made on the Florida Traffic Crash Report Narrative to explain. This notation must be listed separately below the last sentence of the narrative section.

Road Surface Condition			
1	Dry	7	Sand
2	Wet	8	Water
4	Ice/Frost	77	Other, Explain in Narrative
5	Oil	88	Unknown
6	Mud, Dirt, Gravel		

School Bus Related: This classification is used to identify school bus involvement in a traffic crash.

Enter the school bus related code in the space provided.

School Bus related			
1	No		
2	Yes, School Bus Directly Involved		
3	Yes, School Bus Indirectly Involved		

Manner of Collision/Impact: This classification is used to identify the manner in which two motor vehicles in transport initially came together without regard to direction or force. This data element refers only to traffic crashes where the first harmful event involves a collision between two motor vehicles in transport.

- Enter the manner of collision in the space provided. -
- -If code 77 is used, a separate notation must be made on the Florida traffic Crash Report Narrative to explain. This notation must be listed separately below the last sentence of the narrative section.

Manner of Collision/Impact				
1	Front to Rear	6	Rear to Side	
2	Front to Front	7	Rear to Rear	
3	Angle	77	Other, Explain in Narrative	
4	Sideswipe, Same Direction	88	Unknown	
5	Sideswipe, Opposite Direction			

First Harmful Event: This classification is used to identify the first injury or damage-producing event that characterizes the traffic crash type.

Enter the first harmful event in the space provided. -

First Harmful Event					
Non-C	Non-Collision				
1	Overturn/Rollover	6	Fell/Jumped From Motor Vehicle		
2	Fire/Explosion	7	Thrown or Falling Object		
3	Immersion	8	Ran into Water/Canal		
4	Jackknife	9	Other Non-Collision		
5	Cargo/Equipment Loss or Shift				
Collisi	on Non-Fixed Object				
10	Pedestrian	15	Parked Motor Vehicle		
11	Pedalcycle	16	Work Zone/Maintenance		
12	Railway Vehicle (train, engine)	17	Struck By Falling, Shifting Cargo		
13	Animal	18	Other Non-Fixed Object		
14	Motor Vehicle in Transport				
Collision with Fixed Object					

19	Impact Attenuator/Crash Cushion	30	Concrete Traffic Barrier
20	Bridge Overhead Structure	31	Other Traffic Barrier
21	Bridge Pier or Support	32	Tree (standing)
22	Bridge Rail	33	Utility Pole/Light Support
23	Culvert	34	Traffic Sign Support
24	Curb	35	Traffic Signal Support
25	Ditch	36	Other Post, Pole or Support
26	Embankment	37	Fence
27	Guardrail Face	38	Mailbox
28	Guardrail End	39	Other Fixed Object (wall, building, tunnel,
			etc.)
29	Cable Barrier		

<u>First Harmful Event Location</u>: This classification is used to identify the location of the first harmful event as it relates to its position within or outside the trafficway.

- Enter the first harmful event location in the space provided.

First Harmful Event Location			
1	On Roadway	7	Separator
2	Off Roadway	8	In Parking Lane or Zone
3	Shoulder	9	Outside Right-of-Way
4	Median	10	Roadside
6	Gore	88	Unknown

<u>First Harmful Event Within Interchange</u>: This classification is used to identify whether the first event occurred within an interchange.

- Enter the first harmful event within interchange in the space provided.

First Harmful Event within Interchange		
1	No	
2	Yes	
88	Unknown	

<u>First Harmful Event Relation to Junction</u>: This classification is used to identify the location of the first harmful event in relation to a junction.

- Enter the first harmful event relation to junction in the space provided.
- If code 77 is used, a separate notation must be made on the Florida Traffic Crash Report Narrative to explain. This notation must be listed separately below the last sentence of the narrative section.

First Harmful Event Relation to Junction			
1	Non-Junction	15	Crossover- Related
2	Intersection	16	Shared- Use Path or Trail
3	Intersection- Related	17	Acceleration/Deceleration Lane
4	Driveway/Alley Access Related	18	Through Roadway
5	Railway Grade Crossing	77	Other, Explain in Narrative
14	Entrance/Exit Ramp	88	Unknown

<u>Contributing Circumstances: Road</u>: This classification is used to identify the apparent roadway condition or articles (for instance, Traffic Control Device Inoperative) which may have contributed to the traffic crash.

- Enter the contributing circumstances: road in the space provided.
- If code 77 is used, a separate notation must be made on the Florida Traffic Crash Report Narrative to explain. This notation must be listed separately below the last sentence of the narrative section.

Contributing Circumstances: Road

1	None	11	Obstruction in Roadway
4	Work Zone (construction/maintenance/utility)	12	Debris
6	Shoulders (none, low, soft, high)	13	Traffic Control Device Inoperative, Missing or Obscured
7	Rut, Holes, Bumps	14	Non-Highway Work
9	Worn, Travel-Polished Surface	77	Other, Explain in Narrative
10	Road Surface Condition (wet, icy, snow, slush, etc.)	88	Unknown

<u>Contributing Circumstances: Environment</u>: This classification is used to identify the apparent environmental conditions which may have contributed to the traffic crash.

- Enter the contributing circumstances: environment codes in the space provided.
- If code 77 is used, a separate notation must be made on the Flroida Traffic Crash Report Narrative to explain. This notation must be listed separately below the last sentence of the narrative section.

Contributing Circumstances: Environment				
1	None	5	Animal(s) in Roadway	
2	Weather Conditions	77	Other, Explain in Narrative	
3	Physical Obstruction(s)	88	Unknown	
4	Glare			

<u>Work Zone Related</u>: This classification is used to identify a traffic crash that occurs in or related to a construction, maintenance, or utility work zone, whether or not workers were actually present at the time of the traffic crash. 'Work Zone Related' traffic crashes may also include those involving motor vehicles slowed or stopped because of the work zone, even if the first harmful event occurred before the first warning sign (refer to Appendix I.)

- Enter the work zone related code in the space provided.
- **If '2: Yes' is chosen, then the following code subfields 1-4 are required** (Crash in Work Zone, Type of Work Zone, Workers in Work Zone, Law Enforcement in Work Zone.)

	Work Zone Related
1	No
2	Yes
88	Unknown

<u>Crash in Work Zone</u>: This classification is subfield 1 of 'Work Zone Related' and is used to identify the location of the traffic crash in relation to the work zone.

- Enter the crash in the work zone code in the space provided.

	Crash in Work Zone
1	Before the First Work Zone Warning Sign
2	Advance Warning Area
3	Transition Area
4	Activity Area
5	Termination Area

<u>Type of Work Zone</u>: This classification is subfield 2 of 'Work Zone Related' and is used to identify the type of work zone.

- Enter the type of work zone in the space provided.
- If code 77 is used, a separate notation must be made on the Florida Traffic Crash Report Narrative to explain. This notation must be listed separately below the last sentence of the Narrative Section.

	Type of Work Zone
1	Lane Closure
2	Lane Shift/Crossover
3	Work on Shoulder or Median
4	Intermittent
77	Other, Explain in Narrative

<u>Workers in Work Zone</u>: This classification is subfield 3 of 'Work Zone Related' and is used to identify if there were workers present at the time of the traffic crash.

- Enter the workers in work zone code in the space provided.

	Workers in Work Zone
1	No
2	Yes
88	Unknown

<u>Law Enforcement in Work Zone</u>: This classification is subfield 4 of 'Work Zone Related' and is used to identify if there was a law enforcement presence in the work zone, whether it be an officer and vehicle, or just a law enforcement vehicle at the time of the traffic crash.

- Enter the law enforcement in work zone code in the space provided.

	Law Enforcement in Work Zone
1	No
2	Officer Present
3	Law Enforcement Vehicle Only Present

<u>Witnesses:</u> This space is used to identify anyone who witnessed the traffic crash.

- Enter the name, address, city, state and zip code for each witness.
- If there are no witnesses, leave blank.

<u>Non Vehicle Property Damage</u>: This space is used to identify damage to other kinds of property. Do not record damage to a motor vehicle, attached trailer, or driverless towed vehicle in this section.

- Enter the optional assigned vehicle number (Vehicle Section) that did the damage to the property, such as hitting a pole or a fence. This is not to imply that the vehicle is 'responsible' for the damage, rather this vehicle came in contact with the property damage. Leave blank if a person did the damage.
- Enter the optional assigned person number other than a driver (Person Section) that did the damage to the property, such as a pedestrian/non-motorist being hit by a car and as a result the pedestrian/non-motorist then damages a fence during a fall. Again, this is not to imply 'responsibility' for the property damage, rather this pedestrian/non-motorist came in contact with the property and as a result there was property damage. Leave blank if a vehicle did the damage. This field is for pedestrian/non-motorists and is not to be used for drivers.
- Enter the type of property damaged, such as a fence, telephone pole, mailbox, street marker, animal, tree, or damage to cargo that was being carried by another vehicle.
- Enter the estimated damage amount in dollars.
- Enter the owner's full legal name.
- Enter an 'X' in the 'Check if Business' if property is owned by a company or corporation.
- Enter the address or mailing address of the owner.
- If a company or corporation owns the property, enter the address or mailing address, city, state abbreviation, and zip code of the company or corporation.
- Use the standard, two-letter postal abbreviation for all states (refer to Appendix E.)
- If not applicable, leave blank.

<u>Vehicle Section</u>: This section is designed to identify vehicle information. The following are instructions for entering data into the vehicle section of the Florida Traffic Crash Report (HSMV 90010S). The vehicle data elements are used to describe the characteristics, events and consequences of the motor vehicles involved in the traffic crash.

VEHICLE #		cl	neck if Con	nmercial		REPORTING A	GENCY	CASE NUM	/BER		HSMV CRAS	H REPORT P	UMBER		
		VEHICLE LICEN	E NUMBER	STAT	E 05.04	TRATION EXPIRES	Chart	if George	ot Mill						
1 Vehicle in Transpor 2 Parked Motor Vehic 3 Working Vehicle	ie .	VENICLE DOEN					Check Registr]					_	
Hit and Run 1 No 2 Yes 88 Unknown	YEAR		MAKE	MODE		STYLE		COLO			DAMAGE: 1 Disabiling 2 Functional 3 None	4 Minor 88 Unknow	en 🗌	EST. AI	MOUNT
INSURANCE COMPAN	Y			NSURANCE POLI	CYNUMBE	R Towed of to Dama 1 No 21	ue 81: 65	VE	HICLE RE				1 Rotation 2 Owner R 3 Driver 77 Other, 8		Nacional
NAME OF VEHICLE ON	VNER (C	heck if Business)			CUR	RENT ADDRESS			-	CITY & ST	IATE		r v German, a	ZIP CO	
TRAILER # UCENSE N	UMBER S	TATE REGIS	TRATION EXPI	RES Check If F Registrati	Permanent Son	MN					YEAR	MAKE	LE	NGTH	AXLES
TRAILER # LICENSE N	UMBER S	TATE REGIS	TRATION EXPI	RES Check If F Registrati	Permanent	VIN					YEAR	MAKE	LE	NGTH	AXLES
VEHICLE N S		W Off-Roed (Jinknown		ON S	TREET, ROAD, HIGH	IWAY				ATES	T. SPEED P	OSTED SPE	ED TOT	TAL LANES
HAZ. MAT. RELEASED 1 No 2 Yes	HAZ. 1 No 2 Yes		HAZ. M	AT. NUMBER	HAZ. N	MAT. CLASS		Area of i	nitial Im	· .	18 Undero	erriege 18	Most	~	ed Area
88 Unknown MOTOR CARRIER NAM	88 U	inknown L		US DO	T NUMBER	ł	Ę	<u>4 4</u>	u 1 2 11 1	K	19 Over 20 Winds 21 Trai	turn 19 hield 20		(1= 12 11	17 8
MOTOR CARRIER ADD	RESS			a	ITY & STATI	E		14 T	4 T1 1	0 B.	ZIP COD			NUMBER	
Vehicle Body	Туре				Trafficw	av				Comm	ercial Mot	or Vehici	e Confid	uratio	n
1 Pessenger Car 2 Pessenger Van 3 Pickup 7 Motor Home 8 Bus	17 (4, 18) (4,5 20) 10,	Low Speed Vehik (Sport) Utility Ve Cargo Van (10.0) 536 kg) or less) Motor Coach Other Light Trud 536 kg) or less) Medium/Heavy 1 000 lbs (4.536 kg	0 lbs L s (10,000 lbs frucks (more th	3 Two-	-Wey, Divid ad >4 feet) -Wey, Divid	Divided Divided, with a Furn Lane Ised, Unprotected Median Ised, Positive Media Icway		3 SI	ehicle 10, Hazardou Ingle-Unit	,000 lbs o zs Materi t Truck (2 0,000 lbs t Truck (3 ng Traile	or less Placaro lais (-axile and GV (4,536 kg)) (-or more axile (5)	led 8 Trud 9 Trud WR kg), Ca 10 Bus s) occupi 11 Bus	k Tractor/T k more the mot Classi /Large Van ints, Includ i (seats for ints, Includ ver, Explain known	riple n 10,000 fy (seats fo ing drive more tha	lbs (4,536 x 9-15 r) m 15
11 Motorcycle 12 Moped 13 All Terrain Vehicle	(ATV) 88 (ATV) 88 Comm/No 1 Interstate	Farm Labor Vera Other, Explain in Unknown DN-Commerc a Carrier	Namative	TRAILER 1	TRAILER	2 1 Single Semi T 2 Tandem Sem 3 Tank Trailer 4 Sedte Moun 5 Boat Trailer 6 Utility Trailer 7 House Trailer	Trailer	r 10 Auto 77 Othe Namativ	Vehicle Transpor r, Explain e		3455	o Body 1 An/Enclose topper ole-Trailer Largo Tenk	d Box 13	Intermod Italiner C Vehicle T other Vel Not Appl	ial hassis lowing hide loable
Most Harmful B		e Carrier smmerce/Govern smmerce/Other 1 Non-Collision	ment Iruck	Comm	/GCWR		000 lbs 001-26	88 Unkn (4,536 kg) ,000 lbs (4 1 26,000 lb		2	Bus 81 90 10	latbed Jump Concrete Mit Auto Trans Garbage/Br	ser dis port dis	hicle 10,0 36kg) or playing H Other, Ex	renan Fowing hicle licable 000 lbs r less not IM placard) splain in
	1200	Overturn/Rollow Fire/Explosion Immersion Jackknife	r	Collisio		a Mic 4 No an-Fixed Object	t Applic Co	able Illision Fl	xed Ob)	eot	29 Cab	Garbage/Ro Log le Barrier	88	Unknown	n ergency
Sequence of E	5	Cargo/Equipmen Fell/Jumped From Thrown or Falling Ran Into Water/	t Loss or Shift n Motor Vehici rObject Cenel	ie 11 Ped 12 Rei 13 Ani	ialcycle Iwey Vehic mai	ie (train, engine)	19 k 20 B 21 B 22 B	mpact Atte Inlige Over Inlige Pler Inlige Rall Sulvert	nustor/C fread Stri or Suppo	cresh Cus ucture rt	31 Oth	crete Traffic er Traffic Ba (standing) ty Pole/Ligh fic Sign Sup fic Signal Su	mier	feV	hicie Use
	9	Other Non-Collisi 0-46 Sequence o D Equipment Fells ake failure, etc.)	an	15 Parl 16 Wo Equipp	nent	in Transport Vehicle aintenance ng. Shifting Cargo o	240	Jure Jitch Meanime Juardrall Fr	nt		36 Oth 37 Fen 38 Mai	er Post, Pok De Ibax	i, or Suppo	21	No Yes Unknown
3rd 48	- 443	2 Reparation of U 2 Ran Off Roadwa 3 Ran Off Roadwa	nits iy, Right	Anythi Vehick 18 Oth Vehicle M	ter Non-Fix		28 6	iuardrall E	nd		39 Oth buildin	er Fixed Obj g, tunnel, et	ect (well, ic.) 9 Defect:		Ontchown
Roadway Gra	10 Ros	Cross Median Cross Centerline Downhill Runav adway Alignr	nent	1 Streight A 3 Turning L 4 Backing 5 Turning R 6 Changing	eft	13 Stopped in Traff 14 Slowing 15 Negotiating a Cu	rve	ram		This	lcə For Vəhiclə	Venice	7		
2 Hilcres 3 Uphil 4 Downth 5 Sag (bo		1 Straig 2 Curve 3 Curve	ht Right Left	6 Changing 8 Parked 10 Making 11 Overtaki	U-Turn	16 Leaving Traffic L 17 Entering Traffic 77 Other, Explain in Narrative	ane ane	No Contro School Zo Xevice	xis me Sign/	Device 10 Pers	ng Signal ay Crossing on (including n, Officer,	1 None 2 Brakes 3 Tires 4 Lights ()		12 Suspe 13 Whee 14 Winds Windshie	nid
Speck	al Functio	on 1No Speci	hide 1	Passing Ambulance 0 Fire Truck 1 Farm Labor Tru		88 Unknown 14 Intercity Bus 15 Charter/Tour Bu	- 5	Nevice Traffic Co Ignal Stop Sign Vield Sign	ntrol	Guird	etc) ning Sign rr, Explain in	4 Lights (signal, tai 6 Steering 7 Wipers 9 Exhaust	head, I) K	15 Mirror 16 Truck Frailer Hi Safety Ch	rs Coupling/ tch/ wins , Explain in
	OI VOIIIC	IO 3 Police 7 Texi 8 Military	1	2 School Bus 3 Transit/Comm	uter Bus	16 Shuttle Bus 17 Farm Labor Bus 88 Unknown	'	Yield Sign		88 Unie	own	10 Body, 11 Power	DOORS 1	Narrative 88 Uniono	
VIOLATIONS															
PERSON #	N	IAME OF VIOLATO)R		FL STATU	TE NUMBER				CHARGE			OTA	ION NUM	MBER
PERSON #	N	AME OF VIOLATO	DR		FL STATU	TENUMBER				CHARGE			CITAT	ION NUR	VIBER
PERSON #	N	AME OF VIOLATO)R		FL STATU	TENUMBER				CHARGE			OTA	ION NUM	MBER
HSMV 90010 S (V/P) (rev 06/13) Page of															

<u>Vehicle #</u>: This space is used to assign each vehicle involved in the traffic crash a sequential number beginning with 1.

- Place a number in the box.

<u>Check if Commercial</u>: This space is used to identify if a commercial vehicle was involved in the traffic crash. If this field is populated, 'Commercial Motor Vehicle Configuration,' 'Cargo Body Type,' and 'Comm. Gross Vehicle Weight Rating' are required. (See Vehicle Section (relevant to CMV reporting))

- Place an 'X' in the box if a commercial vehicle was involved.

<u>Motor Vehicle Status</u>: This space is used to identify a motor vehicle status. The term 'in transport' when applied to a motor vehicle means on a roadway or in motion within or outside the trafficway. The term 'working vehicle' refers to a vehicle used as equipment and performing work like cutting trees, painting road lines or spreading gravel. If a working truck is used to transport people or is in route from one place to another and is not painting lines or spreading gravel it is a 'vehicle in transport.'

- Enter the correct code in the box.

1	Vehicle in Transport
2	Parked Motor Vehicle
3	Working Vehicle

<u>Vehicle License Number</u>: This space is used to identify the vehicle license plate number of the vehicle supplying power, not a vehicle being towed. (refer to <u>Appendix E</u>.)

- Enter the vehicle license plate number of the vehicle involved in the space provided. Enter it exactly as it appears on the license plate.
- Enter UK in the space provided if unknown.

<u>State</u>: This space is used to identify the state that issued the vehicle license plate. (Refer to <u>Apendix E</u>)

- Enter the state of issuance. Use the standard, two-letter postal abbreviations for all states.
- Enter UK in the space provided if unknown.
- Enter FF for out of Country states when unknown.

<u>Registration Expires</u>: This space is used to identify the date when the registration expires.

- Enter the date the registration expires as found on the vehicle license plate number or registration. This is not required for foreign countries.

<u>Check if Permanent Registration</u>: This space is used to identify if the registration is permanent and not subject to renewal.

- Enter 'X' if the registration for the vehicle is permanent.

<u>VIN</u>: This space is used to identify the vehicle identification number (VIN) of the vehicle supplying power, not being towed.

- Enter the complete VIN in the space provided.
- Enter UK in the space provided if unknown.

<u>**Hit and Run</u>**: This space is used to identify a hit-and-run driver. A hit-and-run driver is a driver whose vehicle collides with another attended vehicle or non-motorist or causes damage to other property and leaves the scene of a traffic crash.</u>

- Enter the number 1 in the space provided if the driver is not a hit-and-run driver.
- Enter the number 2 in the space provided if the driver is a hit-and-run driver.
- Enter the number 88 in the space provided if unknown.

Hit and Run

1	No
2	Yes
88	Unknown

<u>Year</u>: This space is used to display the four digits of the vehicle year (manufacturer's model year) of any vehicle involved in a traffic crash.

- Enter the vehicle year in the space provided.
- Enter UK in the space provided if the vehicle year is unknown.

<u>Make</u>: This space is used to identify the vehicle manufacturer's trade name (Chevrolet, BMW, Ford, etc.) of any vehicle involved in the traffic crash.

- Enter the first four letters of the complete name of the vehicle make. Do not use a model name (impala, F-150, Stratus). For vehicles with only three letters (BMW, Kia, GMC, etc.) enter the complete name.
- Enter UK in the space provided if the vehicle make is unknown.

<u>Model</u>: This space is used to identify the vehicle manufacturer's assigned code denoting a family of vehicle involved in the traffic crash.

- Enter the code for the model assigned by the motor vehicle manufacturer if known.
- Enter UK in the space provided if the vehicle model is unknown or leave blank.

<u>Style</u>: This space is used to identify the style of a vehicle involved in the traffic crash (consistent with National Crime Information Center (NCIC) codes). (<u>Refer to Appendix NCIC vehicle style.</u>)

- Enter the NCIC vehicle style code.
- Enter UK in the space provided if the vehicle style is unknown.

<u>Color</u>: This space is used to identify the color of a vehicle involved in a traffic crash (consistent with NCIC vehicle color codes). (Refer to Appendix NCIC color codes (1) (2).)

- Enter the NCIC vehicle color code that comes closest to the color of the vehicle involved in the traffic crash. If the car is two-toned, separate colors with a slash (/).

Damage: This space is used to identify the extent of damage a motor vehicle sustained in the traffic crash. 'Disabling' implies damage to the motor vehicle that is sufficient to require the motor vehicle to be towed.

- Enter the damage code in the space provided.

Damage					
1	Disabling				
2	Functional				
3	None				
4	Minor				
88	Unknown				

<u>Est. Amount</u>: This space is used to identify the estimated amount of damage to the vehicle.

- Enter a whole dollar amount only, no cents.

Insurance Company: This space is used to identify the motor vehicle insurance company for the vehicle or driver. The best source for obtaining this information is a valid motor vehicle insurance identification card, a valid insurance policy, a valid insurance binder, or a certificate of self-insurance issued by the Department of Highway Safety and Motor Vehicles.

- Enter the name of the motor vehicle insurance company in the space provided.
- Enter UK in the space provided if unknown.

Insurance Policy Number: This space is used to identify the policy number for the vehicle or driver. The best source for obtaining this information is a valid motor vehicle insurance identification card, a valid insurance policy, a valid insurance binder, or a certificate of self-insurance issued by the Department of Highway Safety and Motor Vehicles.

- Enter the valid policy number, self-insurance certificate number or the word 'binder' in the space provided.
- Enter UK in the space provided if unknown.

<u>Towed Due to Damage</u>: This space is used to identify whether the vehicle involved in the traffic crash is towed from the scene due to disabling damage. 'Yes' is used for vehicles towed due to disabling damage in the traffic crash. 'No' is used for vehicles that are driven from the scene or towed for other reasons (i.e., the driver is arrested or without required license, vehicle is placed out of service because it is unsafe to drive or impounded, etc.) Towing assistance without removal of the vehicle from the scene, such as pulling a vehicle out of a ditch, is not considered to be 'towed' for trhe purposes of this element.

- Enter the correct code in the space provided.

		Towed Due to Damage
1	No	
2	Yes	

<u>Vehicle Removed By</u>: This space is used to identify the name of the person, garage, or wrecker service that removed the vehicle from the scene of the traffic crash and how the vehicle was removed.

- Enter the name of the person, garage, or wrecker service in the space provided.
- Enter 1,2,3, or 4 in the box provided to indicate how the person, garage, or wrecker service that removed the vehicle from the scene of the traffic crash was determined.
- Enter UK in the space provided if unknown.
- If code 77 is used, a separate notation must be made on the Florida traffic Crash Report Narrative to explain. This notation must be listed separately below the last sentence of the narrative section.

Vehicle Removed By				
1	Rotation			
2	Owner Request			
3	Driver			
77	Other, Explain in Narrative			

<u>Name of Vehicle Owner</u>: This space is used to identify the owner and current address of the owner of the vehicle involved in the traffic crash.

- Enter the first name, middle initial, and last name of the person who owns the vehicle.
- Enter only one name if joint ownership is established.
- Enter an 'X' in the 'Check if Business' if vehicle is owned by a company or corporation.
- Enter the full legal name of the company or corporation that owns the vehicle.
- Enter the street address or mailing address, city, state abbreviation, and zip code of the person who owns the vehicle.
- If a company or corporation owns the vehicle, enter the address or mailing address, city, state abbreviation, and zip code of the company or corporation.
- Do not abbreviate the name of the city.
- Use the standard, two-letter postal abbreviation for all states.
- Enter UK in the space provided if unknown.

Trailer or Towed Vehicle General Information: This record is used to identify all trailers or towed vehicles involved in the traffic crash. This information must be completed for traffic crashes involving trailers that are being towed and all other driverless towed vehicles. A towed vehicle is considered a Trailer Type and thus treated on form HSMV 90010S as a trailer. (An unhitched trailer- parked legally or illegally- is considered non vehicle property damage and should be entered in the Non Vehicle Property Damage section- unless the trailer became unhitched during the crash event, in which case it should be entered here.) Any vehicle which is being towed and guided by a driver positioned behind the steering wheel must appear in a separate vehicle section.

<u>License Number</u>: This space is used to identify the vehicle license plate number of the trailer or towed vehicle. This field should be filled out for each trailer involved in the traffic crash.

- Enter the license plate number of the trailer involved in the space provided.
- Enter UK in the space provided if unknown.
- If not applicable, leave blank.

<u>State</u>: This space is used to identify the state that issued the vehicle license plate to the trailer. (Refer to Apendix E)

- Enter the state of issuance. Use the standard, two-letter postal abbreviations for all states.
- Enter UK in the space provided if unknown.
- Enter FF for Out of Country states when unknown.

<u>Registration Expires</u>: This space is used to identify the date when the registration expires; and whether or not the registration is permanent and not subject to renewal.

- Enter the date the registration expires as found on the vehicle license plate number or registration. This is not required for foreign countries.
- Enter an 'X' if the registration for the vehicle is permanent.

<u>VIN</u>: This space is used to identify the vehicle identification number (VIN) assigned to the trailer.

- Enter the complete VIN in the space provided.
- Enter UK in the space provided if unknown.
- If not applicable, leave blank.

Year: This space is used to identify the model year of the trailer.

- Enter the year of the trailer in the space provided.
- Enter UK in the space provided if the trailer year is unknown.
- If not applicable, leave blank.

<u>Make</u>: This space is used to identify the vehicle manufacturer's trade name of the trailer.

Length: This space is used to identify the length of the trailer. Enter length as measured in feet.

Axles: This space is used to identify the number of axles of the trailer.

<u>Vehicle Traveling</u>: This space is used to identify the direction and name of the street, road or highway the vehicle was traveling on when the traffic crash occurred.

- Enter the direction of travel on the street, road or highway at the time of the impact by placing an 'X' in the correct box.

- Enter the name of the street, road or highway the vehicle was travelling on in the space provided. If the impact occurred in a parking lot or on private property, enter the address of the location.
- If not applicable, leave blank.

At Est. Speed: This space is used to identify the estimated speed the vehicle was traveling prior to the traffic crash.

- Enter the estimated speed in the space provided.
- If not applicable, leave blank.

Posted Speed: This space is used to identify the posted speed for the street, road or highway the vehicle was traveling on at the time the traffic crash occurred.

- Enter the posted speed, or if none, the statutory required speed in the space provided.
- If not applicable, leave blank.

Total Lanes: This space is used to identify the number of travel lanes on the roadway(s) of a street, road or highway.

<u>Area of Initial Impact</u>: This space is used to identify the area of initial impact. The area of initial impact is that part of the vehicle that first collides with another vehicle or object.

- On the diagram, circle all areas of initial impact.

Most Damaged Area: This space is used to identify the most damaged area sustained by the vehicle in the traffic crash.

- On the diagram, circle the areas with the most damage.

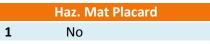
Haz. Mat. Released: This space is used to identify if the hazardous material (placarded cargo) was released from the cargo tank or compartment of the vehicle as a result of the traffic crash. If this field is populated with a '2: Yes' the report will be flagged as involving a CMV. This will result in the fields 'Haz. Mat. Placard,' 'Number,' 'Haz. Mat. Class,' 'Motor-Carrier Name,' 'US DOT Number,' 'Motor Carrier Address,' 'City,' 'State,' and 'Comm. Motor Vehicle Configuration' being required.

- Enter '1' in the space provided if the hazardous material was not released.
- Enter '2' in the space provided if the hazardous material was released.
- Enter '88' in the space provided if unknown.

	Haz. Mat Released
1	No
2	Yes
88	Unknown

Haz. Mat. Placard: This space is used to identify if the vehicle carrying a hazardous material as cargo displayed a hazardous material placard as required by federal law (refer to <u>Appendix K</u>.) If this field is populated with a '2: Yes,' 'Placard Number' and 'Haz. Mat. Class' are required. There are two shapes of placards- diamond and rectangular. Vehicles carrying hazardous materials are required by law to display a placard that identifies the specific name of the hazardous material cargo. In addition, vehicles carrying hazardous materials in tank cars, cargo tanks, or portable tanks are required to display the 4-digit hazardous materials number assigned to the specific material on placards or orange panels.

- Enter '1' in the space provided if a hazardous material placard was not displayed.
- Enter '2' in the space provided if a hazardous material placard was being displayed.
- Enter '88' in the space provided if unknown.



2	Yes	
88	Unknown	

Haz. Mat. Number: This space is used to identify the type of hazardous material being carried, if any (refer to Appendix K).

- Enter the 4-digit number or the name of the hazardous material in the space provided. This information is extracted from the middle of the diamond shaped placard or from the rectangular shaped placard. If the 4-digit number is not displayed, the placard should have one of the following names:
 - Explosives
 - Gases
 - Flammable Liquid
 - Flammable Solid
 - Dangerous
 - Oxidizer
 - Poison
 - Radioactive
 - Corrosive
- If not applicable, leave blank.

Haz. Mat. Class: This space is used to identify the class of hazardous material being carried, if any.

- Enter the 1-digit number located at the bottom of the diamond, if it is displayed, in the space provided. When multiple placards are displayed on the vehicle, enter the information from only one of the placards (refer to <u>Appendix K</u>).
- If not applicable, leave blank.

<u>Motor Carrier Name</u>: This space is used to identify the name of the motor carrier. A motor carrier is 'the business entity, individual, partnership, corporation, or religious organization responsible for the transportation of goods, property or people.'

- Enter the name of the motor carrier in the space provided. If the motor carrier is a person, enter the first name, middle initial and last name. If the motor carrier is a company or corporation, enter the full legal name of the company or corporation.
- Enter 'UK' in the space provided if unknown.
- If not applicable, leave blank.

This space must be completed for any self-propelled vehicle- with or without trailer- being used in commerce to transport cargo, passengers, or any vehicle displaying a hazardous material placard including a van, a light truck with six tires on the ground, a medium truck/heavy truck, a truck-tractor, a bus designated to transport 9 to 15 passengers, and a bus designated to transport over 15 passengers.

The shipping papers that drivers carry in the cab of the truck are the best source for identifying the name of the motor carrier. The name on the side of the truck can be different from the person or company responsible for the movement of the cargo or passengers. It is not unusual for a tractor and a semi-trailer to display different company names.

Example: John Smith owns a truck-tractor (bobtail). He contracts with the White Manufacturing Company to take one of its trailers loaded with goods from New York to Los Angeles. John Smith is the motor carrier because he is the entity that has agreed to carry this particular load.

Example: John Smith, driving his truck-tractor, utilizes a cargo broker to obtain goods from XYZ Incorporated Shipping Company for his return trip to New York. On the return trip, John Smith is again the carrier.

Example: John Smith, driving his truck-tractor, leases his services to Polyester Chemical Company. Polyester Chemical Company has a contract to transport chemicals for a company based in St. Louis and directs John Smith to deliver a semi-trailer from New York to St. Louis. In this case, Polyester Chemical Company is the motor carrier because it told John Smith to deliver the particular load.

Example: John Smith is driving a tractor/semi-trailer. The tractor and semi-trailer are owned by ABC Trucking, so ABC Trucking is the motor carrier.

Example: John Smith is driving a tractor owned by ABC Trucking which has been leased to XYZ Trucking Company. XYZ uses the tractor to pull XYZ trailers in its regular shipping service. In this case, XYZ is the motor carrier because XYZ is directing the carrying of the load.

<u>US DOT Number</u>: This space is used to identify the United States Department of Transportation (US DOT) identification number assigned to the motor carrier. A US DOT number is issued to private fleet and for-hire vehicles involved in interstate commerce. The US DOT identification number is found only on vehicles of interstate private carriers (those trucks operating in the furtherance of any commercial enterprise). The identification number is always preceded by the abbreviation US DOT.

- Enter the US DOT identification number, if applicable, in the space provided. The US DOT number will have six or seven digits.
- Enter 'UK' in the space provided if unknown.
- If not applicable, leave blank.

<u>Motor Carrier Address</u>: This space is used to identify the current physical address or mailing address of the owner of the motor carrier involved in the traffic crash. (Refer to <u>Apendix E</u>)

- Enter the street address or mailing address, city, state abbreviation, and zip code of the motor carrier.
- Do not abbreviate the name of the city.
- Use the standard, two-letter postal abbreviation for all states.
- Enter the phone number of the motor carrier if known.
- Enter 'UK' in the space provided if unknown.
- Enter FF for Out of Country States when unknown.
- If not applicable, leave blank.

<u>Vehicle Body Type</u>: This space is used to identify the general configuration or shape of the motor vehicle distinguished by characteristics such as number of doors, rows of seats, windows, or roof line. Personal conveyances such as skateboards, motorized toy cars, and wheelchairs are not considered motor vehicles.

- Enter the 'Vehicle Body Type' code in the space provided.
- If not applicable, leave blank.
- If code '77 Other, Explain in Narrative' is used, a separate notation must be made on the Florida Traffic Crash Report Narrative to explain. This notation must be listed separately below the last sentence of the narrative section.

Note: A '15: Low Speed Vehicle' is any 4-wheel electric vehicle that has a top speed greater than 20 miles per hour but not greater than 25 miles per hour. A low speed vehicle can be operated on streets under certain conditions, must be licensed for use on the highway, and its operator must have a valid driver license. A golf cart is not considered a low speed vehicle.

Vehicle Body Type				
1	Passenger Car	15	Low Speed Vehicle	
2	Passenger Van	16	(Sport) Utility Vehicle	
3	Pickup	17	Cargo Van (10,000 lbs. (4,536 kg) or less)	
7	Motor Home	18	Motor Coach	

8	Bus	19	Other Light Trucks (10,000 lbs. (4,536 kg) or less)		
11	Motorcycle	20	Medium/Heavy Trucks (more than 10,000 lbs. (4,536 kg))		
12	Moped	21	Farm Labor Vehicle		
13	All Terrain Vehicle (ATV)	77	Other, Explain in Narrative		
		88	Unknown		

Trafficway: This space is used to identify whether or not the trafficway for this vehicle is divided and whether it serves one-way or two-way traffic. (A divided trafficway is one on which roadways for travel in opposite directions are physically separated by a median).

Enter the Trafficway Type code in the space provided.

Trafficway					
1	Two-Way, Not Divided				
2	Two-Way, Not Divided, with a Continuous Left Turn Lane				
3	Two-Way, Divided, Unprotected (painted > 4 feet) Median				
4	Two-Way, Divided, Positive Median Barrier				
5	One-Way Trafficway				

88 Unknown

<u>Commercial Motor Vehicle Configuration</u>: This space is used to identify the general configuration of a commercial motor vehicle.

- Enter the 'Commercial Motor Vehicle Configuration' code in the space provided.
- If code '77 Other, Explain in Narrative' is used, a separate notation must be made on the Florida Traffic Crash Report Narrative to explain. This notation must be listed separately below the last sentence of the narrative section.

	Commercial Motor Vehicle Configuration						
1	Vehicle 10,000 lbs. or less Placarded for Hazardous Materials	8	Tractor/Triple				
2	Single-Unit Truck (2-axle and GVWR more than 10,000 lbs. (4,536 kg))	9	Truck more than 10,000 lbs. (4,536 kg), Cannot Classify				
3	Single-Unit Truck (3 or more axles)	10	Bus/Large Van (seats for 9-15 occupants, including driver)				
4	Truck Pulling Trailer(s)	11	Bus (seats for more than 15 occupants, including driver)				
5	Truck Tractor (bobtail)	77	Other, Explain in Narrative				
6	Truck Tractor/Semi-Trailer	88	Unknown				
7	Truck Tractor/Double Truck						

<u>Comm/Non-Commercial</u>: This space is used to identify a carrier's commercial or non-commercial status.

- Enter the 'Comm/Non-Commercial' code in the space provided.

	Comm/Non-Commercial
1	Interstate Carrier
2	Intrastate Carrier
3	Not in Commerce/Government
4	Not in Commerce/Other Truck

Trailer Type: This space is used to identify the ype of trailer being towed. A vehicle can tow more than one trailer at a time. If a single vehicle is towing more than one trailer, the second trailer type is identified as trailer two. (Refer to Appendix B).

- Enter the 'Trailer Type' code in the space(s) provided.

- If code '77 Explain in Narrative' is used, a separate notation must be made on the Florida Traffic Crash Report Narrative to explain. This notation must be listed separately below the last sentence of the narrative section.

Trailer Type				
1 Sir	ngle Semi Trailer	7	House Trailer	
2 Ta	ndem Semi Trailer	8	Pole trailer	
3 Ta	nk Trailer	9	Towed Vehicle	
4 Sa	ddle Mount/Trailer	10	Auto Transport	
5 Bo	oat Trailer	77	Other, Explain in Narrative	
6 Ut	ility Trailer	88	Unknown	

<u>Comm GVWR/GCWR</u>: This space is used to identify the Gross Vehicle Weight Rating (GVWR), the amount recommended by the manufacturer as the upper limit to the operational weight for a motor vehicle and any cargo (human or other) to be carried. The Gross Combination Weight Rating (GCWR) is the sum of all GVWRs for each unit in a combination unit motor vehicle. For single-unit trucks there is no difference between the GVWR and the GCWR. For combination trucks (truck tractors pulling a single semi-trailer, truck tractors pulling a double or triple trailer, trucks pulling trailers, and trucks pulling other motor vehicles) the GCWR is the total of the GVWRs of all units on the combination.

Enter the Comm GVWR/GCWR code in the space provided.

Comm GVWR/GCWR		
1	10,000 lbs. (4.536 kg) or less	
2	10,001-26,000 lbs. (4,536-11,793 kg)	
3	More than 26,000 lbs. (11,793 kg)	
4	Not Applicable	

<u>Cargo Body Type</u>: This space is used to identify the type of body for buses and trucks more than 10,000 lbs. GVWR. If code '1: No Cargo' is used, that indicated the vehicle has no cargo body (bobtail, light motor vehicle with hazardous materials placard, etc.) (Refer to <u>Cargo Type</u>.)

- Enter the 'Cargo Body Type' code in the space provided.
- If code '77 Other, Explain in Narrative' is used, a separate notation must be made on the Florida Traffic Crash Report Narrative to explain. This notation must be listed separately below the last sentence of the Narrative Section.

Cargo Body Type				
1	No Cargo	10	Auto Transport	
2	Bus	11	Garbage/Refuse	
3	Van/Enclosed Box	12	Log	
4	Hopper	13	Intermodal Container Chassis	
5	Pole-Trailer	14	Vehicle Towing Another Vehicle	
6	Cargo Tank	15	Not Applicable (vehicle 10,000 lbs (4,536 kg) or less not displaying HM placard)	
7	Flatbed	77	Other, Explain in Narrative	
8	Dump	88	Unknown	
9	Concrete Mixer			

<u>Most Harmful Events</u>: This space is used to identify the event that resulted in the most severe injury or, if no injury, the greatest property damage involving this motor vehicle.

- Enter the Most Harmful Event code in the space provided.

<u>Sequence of Events</u>: This space is used to identify the events in sequence related to this motor vehicle, including both non-collision as well as collision events. (<u>Refer to Appendix L</u>)

- Enter the Sequence of Events codes in order of 1st, 2nd, 3rd, and 4th in the space provided.

	Most Harmful Event				
Non-C	Non-Collision				
1	Overturn/Rollover	6	Fell/Jumped From Motor Vehicle		
2	Fire/Explosion	7	Thrown or Falling Object		
3	Immersion	8	Ran into Water/Canal		
4	Jackknife	9	Other Non-Collision		
5	Cargo/Equipment Loss or Shift				
Collisi	on Non-Fixed Object				
10	Pedestrian	15	Parked Motor Vehicle		
11	Pedalcycle	16	Work Zone/Maintenance		
12	Railway Vehicle (train, engine)	17	Struck By Falling, Shifting Cargo		
13	Animal	18	Other Non-Fixed Object		
14	Motor Vehicle in Transport				
Collisi	on with Fixed Object				
19	Impact Attenuator/Crash Cushion	29	Cable Barrier		
20	Bridge Overhead Structure	30	Concrete Traffic Barrier		
21	Bridge Pier or Support	31	Other Traffic Barrier		
22	Bridge Rail	32	Tree (standing)		
23	Culvert	33	Utility Pole/Light Support		
24	Curb	34	Traffic Sign Support		
25	Ditch	35	Traffic Signal Support		
26	Embankment	36	Other Post, Pole or Support		
27	Guardrail Face	37	Fence		
28	Guardrail End	38	Mailbox		
		39	Other Fixed Object (wall, building, tunnel)		
(40-46	Sequence of Events only)				
40	Equipment Failure (blown tire, brake failure, etc.)	44	Cross Median		
41	Separation of Units	45	Cross Centerline		
42	Ran Off Roadway, Right	46	Downhill Runaway		
43	Ran Off Roadway, Left				

Emergency Vehicle Use: This space indicates operation of any motor vehicle that is legally authorized by a government authority to respond to emergencies with or without the use of emergency warning equipment, such as a police vehicle, fire truck or ambulance. Select '1: No' if the motor vehicle authorized by a government authority to respond to emergencies was not on an emergency response when involved in a crash. Select '2: Yes' only if the motor vehicle involved in the crash was on an emergency response, regardless of whether the emergency warning equipment was in use.

- Enter the Emergency Vehicle Use code in the space provided.

	Emergency Vehicle Use
1	No
2	Yes
88	Unknown

<u>Roadway Grade</u>: This space is used to identify the inclination characteristic of the roadway in the direction of travel for this vehicle.

- Enter the Roadway Grade code in the space provided.

	Roadway Grade
1	Level
2	Hillcrest
3	Uphill

4	Downhill
5	Sag (bottom)

<u>Roadway Alignment</u>: This space is used to identify the geometric or layout characteristics of the roadway in the direction of travel for this vehicle.

- Enter the Roadway Alignment code in the space provided.

	Roadway Alignment
1	Straight
2	Curve Right
3	Curve Left

<u>Vehicle Maneuver Action</u>: This space is used to identify the controlled maneuver for this motor vehicle prior to the beginning of the sequence of events.

- Enter the Vehicle Maneuver Action code in the space provided.
- If code '77 Other, Explain in Narrative' is used, a separate notation must be made on the Florida Traffic Crash Report Narrative to explain. This notation must be listed separately below the last sentence of the narrative section.

Vehicle Maneuver Action			
1	Straight Ahead	13	Stopped in Traffic
3	Turning Left	14	Slowing
4	Backing	15	Negotiating a Curve
5	Turning Right	16	Leaving Traffic Lane
6	Changing Lanes	17	Entering Traffic Lane
8	Parked	77	Other, Explain in Narrative
10	Making U-Turn	88	Unknown
11	Overtaking Passing		

<u>Traffic Control Device for This Vehicle</u>: This space is used to identify the type of traffic control device applicable to this motor vehicle at the crash location.

- Enter the Traffic Control Device for this Vehicle in the space provided.
- If code 77 is used, a separate notation must be made on the Florida Traffic Crash Report Narrative to explain. This notation must be listed separately below the last sentence of the narrative section.
- -

Traffic Control Device for This Vehicle			
1	No Controls	9	Railway Crossing
4	School Zone Sign/Device	10	Person (including Flagman, Officer, Guard, etc.)
5	Traffic Control Signal	13	Warning Sign
6	Sto pSign	77	Other, Explain in Narrative
7	Yield Sign	88	Unknown
8	Flashing Signal		

<u>Vehicle Defects</u>: This space is used to identify pre-existing defects or maintenance conditions with this vehicle that might have contributed to the crash.

- Enter up to two Vehicle Defect codes in the space provided.
- If code 77 is used, a separate notation must be made on the Florida Traffic Crash Report Narrative to explain. This notation must be listed separately below the last sentence of the narrative section.

		Vehicle Defects	
1	None	11	Power Train
2	Brakes	12	Suspension

3	Tires	13	Wheels
4	Lights (head, signal, tail)	14	Windows/Windshield
6	Steering	15	Mirrors
7	Wipers	16	Truck Coupling/Trailer Hitch/Safety Chains
9	Exhaust System	77	Other, Explain in Narrative
10	Body, Doors	88	Unknown

Special Function of Motor Vehicle: This classification is used to identify the type of special function being served by this vehicle regardless of whether the function is marked on the vehicle.

- Enter the special function of motor vehicle code in the space provided.

	Special Funct	ion of Moto	or Vehicle
1	No Special Function	12	School Bus
2	Farm Vehicle	13	Transit/Commuter Bus
3	Police	14	Intercity Bus
7	Тахі	15	Charter/Tour Bus
8	Military	16	Shuttle Bus
9	Ambulance	17	Farm Labor Bus
10	Fire Truck	88	Unknown
11	Farm Labor Transport		

<u>Violations:</u> This classification is used to identify each vehicle driver or pedestrian who was given a citation (not a written warning) for a traffic violation by the law enforcement officer who investigated the crash. If the vehicle owner (who was not driving) or a passenger is issued a citation for an infraction, do not enter that information in the violator data fields.

- In the spaces provided, enter the correct person number, as assigned in the Person Section, the name of the violator (driver or non-motorist) who was given the traffic citation, the Florida Statute number, the type of charge, and the citation number.
- If more than three citations are issued, list the subsequent citations at the bottom of the Narrative page.
- Leave each box that is not used blank.

<u>Person Section</u>: The person data elements describe the characteristics, actions, and consequences to the person(s) involved in the crash.

PERSON #				REPORTING AGE	INCY CASE	NUMBER		H5MV CRA	SH REPOI	RTNUMBER		
1 Driver 2 Non-Motorist 3 Passenger	VEHICLE # NAME							PHONEN	UMBER		r Re-exam	
cue	RENT ADDRESS (Number a	ind Street)		CITY 8	STATE						ZIP COC	×
DATE OF BIRTH SE	Male	UCENSE NUMBER			STATE E	EXPIRES	1 Nor	NY SEVERITY	(INJ) 41:	capeditating atal (within 30	Г	7
2 58	Female Unknown			DRIVER			2 Pos 3 Nor	sible Hincapacita	ding 6N	atal (within 3) on-Traffic Fab	ility	
DL Type 1A 2B 3C 4D/Cheuffeur	Required Endors	sements	1et 1 No C	Driver's Ac antributing Action	2	6 Ran off Roa	adway		rd	Condition		_
5 E/Operator 6 E/Oper – Rest 7 None	2 No 3 No Req. End	lorsement	2 Oper Neglige	ated MV in Carele ant Manner	ssor ĝ	7 Disregarde Ign 8 Disregarde farkings	d Other R	antic oad		Time of C 1 Apparenti 3 Asleep or 5 III (sick) or		
Driver Dist	(explain in	side the Vehicle narrative)	2nd 5 Impre 10 Follo	oper Backing oper Turn owed too Closely Red Light we too Fest for Co Stop Sign roper Passing	200	9 Over-Corre teering 0 Swerved or	Avoided	Due -	Rh	5 III (sick) or 6 Selzure, Ep 7 Physically	Fainted sliepsy, Black impaired (depression,	out
2 Electronic Com Devices (cell phor 3 Other Electronic	(outside the etc.) (outside the	Distraction re vehicle, explain e)	11 Ren 12 Dro 13 Ren	Red Light we too Fest for Co Stop Sign	nditions 0 B	o Wind, Slipp Ibject, Non-N	ery Surfac Actorist in	8, MV,		angry, distu	(depression, fed, etc.) Influence of /Drugs/Alcol	
(navigation device Driver Vision Ob	e, DVD player) 7 inettenti	WB WD	15 imp 17 Exa 21 Wro	roper Passing reded Posted Spe ong Side of Wrong ed to Keep in Prop	ed R Way 7	1 Operated M eckless or Ag 7 Other Cont	WV in Erre gressive A ributing A	tic, Manner ction		Medications 77 Other, Ex 88 Unknown	plain in Narn	ative
1 Vision Not Obsc 2 Inclement Weat 3 Parked/Stopped	her 6 Building/Fixe	d Object 10 Glary				D	RIVER O	R PASSEN	GER	_		
4 Trees/Crops/Bus	hes 8 Fog DRIVER OR PASSEN	in Narra	tive	Heimet Ua	e (HU) T-Compliar xcycle Helr	Eye	Protect 1 Yes 2 No	ion (EP)		Restral (RS)	nt System	8
Motor Vehicle Seatin Seat Row	ng Position: Loca Other (LOC	TION: SEAT ROW	OTHER	2 Od 3 No	her Helmet Helmet		3 Not	Applicable	1 Not A 2 None	plicable Used - Motor fer and Lap Be	Vehicle Occu	pant
1 Left 1 Front 2 Middle 2 Second	1 Not Applicable	xck Cab	Ejection ((AD)		. 1	5 Deploye: (knee, air b 5 Deploye: Combinati	eit, etc.)	4 Shouk 5 Lep Be	fer Belt Only U sit Only Used	lsed	
77 Other 4 Fourth (explain in 77 Other Ro			1 Not Fig		1 Not / 2 Not I 3 Depi	Applicable C Deployed 7 oyed-Front 2	Combineti 7 Deployed	on S-Curtain	9 Brookh	int Used - Typ Restraint Syste Restraint Syste		Facing ing
narirative) 88 Unknown 88 Unknown	 6 Riding on Motor Vehi trailing unit) 88 Unknown 	Cie Exterior (non-	4 Not Ap 88 Unkn	own	4 Depl	oved-Side (Unknown		10 Child 77 Othe	Restraint Typ r, Explain in N	e Unknown arrative	
Non-Motorist	Description		orist Location				_	Actio	on Prio	r to Crash	cling on Side	
1 Pedestrian 2 Other Pedestrian building, skater, pe	(wheelchair, person in a destrian conveyance, etc.)	2 Intersec	tion - Unmarked Crossw tion - Other k - Marked Crossw	osswelk 9 Medi 10 Driv	en/Crossing eway Accest refutive Part	is th or Trail				6 In Roadwa	y Other (w Roedway (e	arking,
5 Occupant of Mot	or Vehicle Not in Transport	5 Travel L	ane - Other Locatio Lane r/Roadside	n 12 Non 77 Oth 88 Unk	Trafficway er, Explain	Area in Nerrative	1 Crossin 2 Walting 3 Walking	g Roadway g to Cross Ro g/Cycling Al	oedway	shoulder, mi 8 Going to o 9 Working in	dian) from School Trafficway	- 40. I (K-12)
(parked, etc.) 6 Occupant of a No Transportation Dev 7 Unknown Type o	vice		1 No Improp 2 Dert/Desh	Circumstance			Roedway adjacent 4 Walkin	to Cross R g/Cycling Al with Traffic to travel lar g/Cycling Al	c (in or ne) one	fincident res 10 None	ponse) plain in Narra	
Safety Equipr		192	3 Failure to Y 4 Failure to C	Teld Right-of-Way Xbay Traffic Signs.			Roedway adjacent	g/Cycling Al Against Tra to travel lar		as Unknown		
2 Helmet 3 Protective Pads Used (elbows, knees, shins, etc.)	77 Other, Explain	2nd	Signals or O	floer / Improperty (stan g, playing) inicle Related (wo	ding, 71 81	Entering/Exit shide inattentive (t	talking, eat	ting, etc)	10 imp 11 imp 12 Wr	proper Turn/W proper Passing ong-Way Ridir	lerge ig or Walking	
4 Reflective Clothing (Jacket, backpack, etc.)	88 Unknown		on, pushing,	incle Neiated (wo leaving/approach IOL/DRUG/EMS	ing) lig	Not Visible (d hting, etc.)	Sark clothi	ng, no	88 Un	ver, Explain in known	Narrative	
SUSPECTED ALCO ALCOHOL USE: 1 Test 1 No 2 Test	HOL TESTED: ALCO t Not Given 1 Bio t Refused 2 Bre	od TE	COHOL ST RESULT:	BAC D	ISPECTED RUG USE:	i Te	IG TESTED at Not Giv at Refused	en	DRUG TE 1 Blood 3 Unine	12	RUG TEST RE Positive Negative	SULT:
2 Yes 88 Unknown 88 Un	t Given 3 Uni known, if Tested 77 Ot Name	ne 20 ther, Explain in 88	Completed Unknown	2	Yes Unknown	3 Te	st Given Inknown,		77 Other	Nerrative 8	Pending 8 Unknown	
SOURCE OF TRANSPORT TO N 1 Not Transported 2 EMS 3 Law Enforcement 77 Other, Explain in Narrative		EMS AGENCY NAM	ME OR ID	EMS RUN	NUMBER			MEDICAL FA	ACILITY TR	ANSPORTED	10	
77 Other, Explain in Nerrative PERSON # VEHICLE # NAME	88 Unknown		ADDITIO	NAL PASSENGE DATE OF			NU SEX	LOC: S	R O	EIECT HU	EP ABD	RS
PERSON # VEHICLE # NAME				DATEOR	DININ		-	locis	R 0	EIECT NO	DF 7400	80
CUI	RENT ADDRESS (Number a	ind Street)		CITY 8	STATE	ı				ZIP COD	E	
SOURCE OF TRANSPORT TO M 1 Not Transported	MEDICAL FACILITY	EMS AGENCY NAM	VE OR ID	EMS RUN	NUMBER			MEDICAL FA	ACILITY TR	ANSPORTED	10	
2 EMS 3 Law Enforcement 77 Other, Explain in Narrative PERSON # VEHICLE # NAME	88 Unknown			DATE OF	DIDITU		INJ SEX	LOC: 5	R.O	EIECT HU	EP ABD	RS
CONTRACTOR A DAME				04.12.04					<u> </u>			
cua	RENT ADDRESS (Number a	ind Street)		CITY 8	STATE					ZIP COD	E	
SOURCE OF TRANSPORT TO M 1 Not Transported 2 EMS 3 June Enforcement		EMS AGENCY NAJ	ME OR ID	EMS RUN	NUMBER			MEDICAL F	ACILITY TR	ANSPORTED	10	
2 EMS 3 Law Enforcement 77 Other, Explain in Narrative HSMV 90010 S (V/P) (re												
HOMV SOUTO O (VIP) (IE	- uuriaj											

Page ____ of ____

Person #: Each person involved in the crash shall be given a unique number. For example, if the crash has 7 people involved each should be given a number 1 through 7.

<u>Type of Person</u>: This space is used to identify the type of person involved in the crash.

- Enter the Type of Person code in the space provided.

- Additional passengers may be added at the bottom of the Person and Narrative pages if needed.

	Type of Person
1	Driver
2	Non-Motorist
3	Passenger

Vehicle #: This space is used to associate a person with a vehicle, specifically if the person is a driver or a passenger. The Vehicle # is a unique number assigned to each vehicle involved in a crash and can be located at the top of the vehicle section.

- Enter the Vehicle # that the person (Driver or Passenger) is associated with.
- Leve the Vehicle # blank if the Person Type is Non-Motorist.

Name of Person: This space is used to identify the name of the Person.

- Enter the first name, middle initial, and last name of the person.
- Enter UK in the space provided if unknown.

Phone Number: This space is used to identify the phone number of the Person.

- Enter the phone number, including area code, if known for the person identified in this section.
- Leave blank if unknown.

Recommend Driver Re-Exam: This space is used to identify if the driving ability of a vehicle driver is questionable.

- Enter 'X' in the space provided if the ability of the driver to operate a vehicle is questionable. Section 322.126 (2), (3), Florida Statutes, provides that 'any physician, person, or agency having knowledge of any licensed driver's or applicant's mental or physical disability to drive is authorized to report such knowledge to the Department.' The decision to require the driver to submit to another driver license exam is made by the law enforcement investigator. In making this assessment, the investigator should take into account obvious driver physical effects, coordination, reflexes, and perception. If a driver's ability is questionable, you must explain your reasons in the narrative section. The explanation must be a separate notation following your crash narrative.

<u>Current Address</u>: This space is used to identify the current physical address or mailing address of the person involved in the traffic crash.

- Enter the street address or mailing address, city, state abbreviation, and zip code of the person in the space provided.
- Do not abbreviate the name of the city.
- Use the standard, two-letter postal abbreviation for all states.
- Enter UK in the space provided if unknown.

Date of Birth: This space is used to identify the date of birth of the person involved in a traffic crash. (MM/DD/YYYY)

- Enter the date of birth of the person in month, day and year sequence.
- Enter UK in the space provided if unknown.

<u>Sex</u>: This space is used to identify the sex of the person involved in the crash.

- Enter the Sex code in the space provided.

	Sex	
1	Male	
2	Female	
88	Unknown	

Driver License Number: This space is used to identify the driver license number of the vehicle driver.

- Enter the driver license number exactly as it appears on the driver license in the space provided.
- Enter 'non' in the space provided if the vehicle driver does not have a driver license.
- Enter 'UK' in the space provided if unknown.
- If not applicable, leave blank.

The driver license number is used to identify and update the driver history record. It is very important to enter the current driver license number on the traffic crash report and ensure that this number matches the driver license number on any traffic citations issued as a result of the traffic crash.

<u>State</u>: This space is used to identify the state that issued the driver license. (Refer to <u>Apendix E</u>)

- Enter the state that issued the driver license in the space provided. Use the standard two letter abbreviations for all states.
- Enter 'UK' in the space provided if unknown.
- Enter FF for out of Country states when unknown.
- If not applicable, leave blank.

Expires: This space is used to identify the expiration date of the driver license.

- Enter the date in month, day and year sequence. (MM/DD/YYYY)
- Enter 'UK' in the space provided if unknown.
- If not applicable, leave blank.

Injury Severity (INJ): This space is used to identify the severity of injuries sustained by a person involved in a traffic crash.

- Enter the appropriate injury code in the space provided.
- Non-incapacitating injuries are non-disabling injuries, such as lacerations, scrapes, bruises, etc.
- Incapacitating injuries are disabling injuries, such as broken bones, severed limbs, etc. These injuries usually require hospitalization and transport to medical facility.
- If an injured motorist (Inj. Severity 4, 3, 2, 1) listed on the Crash Report expires within 30 days, an update amending the injury Severity Field to "5- Fatal within 30 days."
- If an injured motorist (Inj. Severity 4, 3, 2, 1) listed on the Crash report expires after 30 days as a result of a Motor Vehicle Related injury, the injury severity listed on the Crash Report remains the same and the officer should then use the narrative to explain the death being more than 30 days.
- If a motorist is listed as inj. "5,4,3,2,1" and expires from a non-motor vehicle related cause (i.e. heart attack, natural causes, suicide, homicide), an update is required to change the Injury Severity Field to "6-Non-Traffic Fatality."

Injury Severity (INJ)				
1	None			
2	Possible			
3	Non-Incapacitating			
4	Incapacitating			
5	Fatal (within 30 days)			
6	Non-traffic Fatality			

<u>Driver</u>

<u>DL Type</u>: This space is used to identify the type (class) of driver license issued to the vehicle driver.

- Enter the driver license type in the space provided.
- Enter code 7 in the space provided if the driver license type is unknown, not required, or if a non-motorist is involved in the traffic crash.

The driver license type (class) codes verify that the driver in question has been tested and licensed to operate certain types of vehicles. Class A, B, and C driver licenses are required in order to drive commercial vehicles. A Class D driver license is required for a chauffeur license and Class E for an operator or restricted operator.

	DL Types
1	A 2B 3C
4	D/CDL (Formally Chauffeur)
5	E/Operator
6	E/Operator Restricted
7	None

<u>Required Endorsements</u>: This space is used to identify if the driver license issued to the vehicle driver required any other special endorsements for the type of vehicle being operated.

- Enter a 1 in the space provided if the driver license presented requires endorsement. For example, the driver is operating a motorcycle and is authorized to operate a motorcycle or transport hazardous materials.
- Enter a 2 in the space provided if the driver license presented requires an endorsement but the driver does not have the proper endorsement. For example, the driver is operating a motorcycle without a motorcycle endorsement or transporting hazardous materials without a hazmat endorsement.
- Enter a 3 in the space provided if an endorsement is not required. For example, the driver is operating an automobile for private transportation.

	Required Endorsements
1	Yes
2	No
3	No Req. Endorsement

Driver's Actions At Time of Crash: This space is used to identify the actions by the driver that may have contributed to the traffic crash. This data element is based on the judgment of the LEO investigating the traffic crash and need not match Violations.

- Enter up to four Driver's Actions At Time of Crash codes in the space provided.

1No Contributing Action17Exceeded Posted Speed	
2 Operated MV in careless Negligent 21 Wrong Side or Wrong Way Manner	
3 Failed to Yield Right of Way 25 Failed to Keep in Proper Lane	
4 Improper Backing 26 Ran off Roadway	
6 Improper Turn 27 Disregard other Traffic Sign	
10Followed too Closely28Disregarded other Road Markings	
11Ran Red Light29Over-Correcting/ Over Steering	
12 Drove too Fast for Conditions 30 Swerved or Avoided: Due to Wind, Slippery Surface, MV, Object, Non-Motorist in Roadway, etc.	
13Ran Stop Sign31Operated MV in Erratic, Reckless or Aggressive Manner	
15 Improper Passing 77 Other Contributing Action	

<u>Condition At Time of Crash</u>: This space is used to identify any relevant condition of the individual (driver or nonmotorist) that is directly related to the traffic crash.

- Enter Condition At Time of Crash code in the space provided.
- If code 77 is used, a separate notation must be made in the Narrative to explain. This notation must be listed separately below the last sentence of the narrative section.

Condition At Time of Crash						
1	Apparently Normal	8	Emotional (depression, angry, disturbed, etc.)			
3	Asleep or Fatigued	9	Under the Influence of Medication/Drugs/Alcohol			
5	III (sick) or Fainted	77	Other, Explain in Narrative			
6	Seizure, Epilepsy, Blackout	88	Unknown			
7	Physically Impaired					

Driver Distracted By: This space is used to identify distractions which may have influenced the driver's performance. The distractions can be inside the motor vehicle (internal) or outside the motor vehicle (external).

Enter Driver Distracted By code in the space provided.

Driver Distracted By							
1	Not Distracted	5	External Distraction (outside the vehicle, explain in narrative)				
2	Electronic Communication Devices (cell phone, etc.)	6	Texting				
3	Other Electronic Device (navigation device, DVD player)	7	Inattentive				
4	Other Inside the Vehicle (explain in narrative)	88	Unknown				

Driver Vision Obstructions: This classification is used to identify if the driver's or non-motorist's vision was obstructed prior to the traffic crash.

- Enter the driver vision obstructions code in the space provided.
- If code 77 is used, a separate notation must be made in the Narrative to explain. This notation must be listed separately below the last sentence of the narrative section.

	Driver Vision Obstructions						
1	Vision not Obscured	7	Signs/Billboards				
2	Inclement Weather	8	Fog				
3	Parked/Stopped Vehicle	9	Smoke				
4	Trees/Crops/Bushes	10	Glare				
5	Load on Vehicle	77	All Other, Explain in Narrative				
6	Building/Fixed Objects						

Driver or Passenger

<u>Motor Vehicle Seating Location</u>: This space is used to identify the location for this occupant in, on, or outside of the motor vehicle prior to the first event in the sequence of events.

- Enter the Seat Location code in the space provided.
- Enter the Row location code in the space provided.
- If appropriate, enter the Other location code in the space provided.

	Motor Vehicle Seating Location				
Seat					
1	Left	77	Other (explain in narrative)		
2	Middle	88	Unknown		
3	Right				
Row					
1	Front	4	Fourth		
2	Second	77	Other row		
3	Third	88	Unknown		
Other					
1	Not Applicable	5	Trailing Unit		
2	Sleeper Section of Truck Cab	6	Riding on Motor Vehicle Exterior (non-		
			trialing unit)		
3	Other Enclosed Cargo Area	88	Unknown		
4	Unenclosed Cargo Area				

<u>Ejection (EJECT)</u>: This space is used to identify an occupant completely or partially thrown from the interior of the motor vehicle, excluding motorcycles, as a result of the traffic crash.

- Enter the Ejection code in the space provided.

Ejection (EJECT)		
1	Not Ejected	
2	Ejected, Totally	
3	Ejected, Partially	
4	Not Applicable	
88	Unknown	

Helmet Use (HU): This space is used to identify the helmet use by a motorcyclist at the time of the crash. A motorcycle passenger is considered a motorcyclist.

- Enter the Helmet Use code in the space provided.

Helmet Use (HU)			
1	DOT- Compliant Motorcycle Helmet		
2	Other Helmet		
3	No Helmet		

Eye Protection (EP): This space is used to identify if eye protection was used by a motorcyclist.

- Enter the Eye Protection code in the space provided.

Eye Protection			
1	Yes		
2	No		
3	Not Applicable		

<u>Air Bag Deployed (ABD)</u>: This space is used to identify the deployment status of an air bag relative to the position in the vehicle for this occupant.

- Enter the Air Bag Deployed code in the space provided.

Air Bag Deployed (ABD)				
1	Not Applicable	5 Deployed- Otl	her (knee, air belt, etc.)	
2	Not Deployed	6 Deployed- Co	mbination	
3	Deployed- Front	7 Deployed- Cu	rtain	
4	Deployed- Side	88 Deployment U	Jnknown	

<u>Restraint System (RS)</u>: This space is used to identify the restraint equipment in use by the occupant at the time of the traffic crash.

- Enter the Restraint System code in the space provided.
- If code 77 is used, a separate notation must be made in the Narrative to explain. This notation must be listed separately below the last sentence of the narrative section.

Restraint System (RS)				
1	Not Applicable (non-motorist)	7	Child Restraint System- Forward	
			Facing	
2	None Used- Motor Vehicle Occupant	8	Child Restraint System- Rear Facing	
3	Shoulder and Lap Belt Used	9	Booster Seat	
4	Shoulder Belt only Used	10	Child Restraint type Unknown	
5	Lap Belt Only Used	77	Other, Explain in Narrative	
6	Restraint Used- Type Unknown			

Non-Motorist

Non-Motorist Description: This space is used to identify the non-motorist (non-occupant of vehicle in transport) involved in a traffic crash.

- Enter the Non-Motorist Description code in the space provided.

Non-Motorist Description				
1	Pedestrian	5	Occupant of Vehicle Not in Transport (parked, etc.)	
2	Other Pedestrian (wheelchair, person in a building, skater, pedestrian conveyance, etc.)	6	Occupant of Non-Motor Vehicle Transportation Device	
3	Bicyclist	7	Unknown Type of Non-Motorist	
4	Other Cyclist			

Non-Motorist Location At Time of Crash: This space is used to identify the location of the non-motorist with respect to the roadway at the time of the traffic crash.

- Enter the Non-Motorist Location At Time of Crash code in the space provided.

	Non-Motorist Location At Time of Crash			
1	Intersection- Marked Crosswalk	8	Sidewalk	
2	Intersection- Unmarked Crosswalk	9	Median/ Crossing Island	
3	Intersection- Other	10	Driveway Access	
4	Midblock- Marked Crosswalk	11	Shared-Use Path or Trail	
5	Travel Lane- Other Location	12	Non-Trafficway Area	
6	Bicycle Lane	77	Other, Explain in Narrative	
7	Shoulder/ Roadside	88	Unknown	

Action Prior To Crash: This space is used to identify the action of the non-motorist immediately prior to the traffic crash.

- Enter Action Prior To Crash code in the space provided.
- If code 77 is used, a separate notation must be made in the Narrative to explain. This notation must be listed separately below the last sentence of the narrative section.

	Action Prior To Crash			
1	Crossing Roadway	7	Adjacent to Roadway (e.g., shoulder, median)	
2	Waiting to Cross Roadway	8	Going to or from School (K-12)	
3	Walking/ Cycling Along Roadway with Traffic (in or Adjacent to travel lane)	9	Working in Trafficway (incident response)	

4	Walking/ Cycling Along Roadway Against Traffic (in or adjacent to travel lane)	10	None
5	Walking/ Cycling on Sidewalk	77	Other, Explain in Narrative
6	In Roadway- Other (working, playing, etc.)	88	Unknown

<u>Safety Equipment</u>: This space is used to identify the safety equipment(s) used by the non-motorist.

- Enter up to two Safety Equipment codes in the space(s) provided.
- If code 77 is used, a separate notation must be made in the Narrative to explain. This notation must be listed separately below the last sentence of the narrative section.

Safety Equipment			
1	None	5	Lighting
2	Helmet	6	Not Applicable
3	Protective Pads Used (elbows, knees, shins, etc.)	77	Other, Explain in Narrative
4	Reflective Clothing (jacket, backpack, etc.)	88	Unknown

Non-Motorist Actions/Circumatances: This space is used to identify the actions/circumstances of the non-motorist that may have contributed to the traffic crash. This data element is based on the judgment of the law enforcement officer investigating the traffic crash.

- Enter up to two Non-Motorist Actions/Circumstances codes in the space(s) provided.
- If code 77 is used, a separate notation must be made in the Narrative to explain. This notation must be listed separately below the last sentence of the narrative section.

	Non-Motorist Actions/Circumstances				
1	No Improper Action	8	Inattentive (talking, eating, etc.)		
2	Dart/Dash	9	Not Visible (dark clothing, no lighting, etc.)		
3	Failure to Yield Right-of-Way	10	Improper Turn/Merge		
4	Failure to Obey Traffic Signs, Signals or Officer	11	Improper Passing		
5	In Roadway Improperly (standing, lying, working, playing)	12	Wrong-Way Riding or Walking		
6	Disabled Vehicle Related (working on, pushing, leaving/approaching)	77	Other, Explain in Narrative		
7	Entering/Exiting Parked/Standing Vehicle	88	Unknown		

ALCOHOL/DRUG/EMS

<u>Suspected Alcohol Use</u>: This classification is used to identify a driver or non-motorist involved in the traffic crash suspected by law enforcement to have used alcohol.

- Enter the Suspected Alcohol Use code in the space provided.

	Suspected Alcohol Use
1	No
2	Yes
88	Unknown

<u>Alcohol Tested</u>: This classification is used to indicate the presence of alcohol by test.

- Enter the Alcohol Tested code in the space provided.

•		
	Alcohol Tested	
1	Test Not Given	
2	Test Refused	
3	Test Given	
88	Unknown, if Tested	

<u>Alcohol Test Type</u>: This classification is used to indicate the presence of alcohol by test type.

- Enter the Alcohol Test Type code in the space provided.
- If code 77 is used, a separate notation must be made in the Narrative to explain. This notation must be listed separately below the last sentence of the narrative section.

	Alcohol Test Type
1	Blood
2	Breath
3	Urine
77	Other, Explain in Narrative

Alcohol Test Result: This classification is used to indicate the presence of alcohol by test result.

- Enter the Alcohol Test Result code in the space provided.

	Alcohol Test Result	
1	Pending	
2	Completed	
88	Unknown	

BAC: This space is used to identify the results of any test a LEO required to determine if a person involved in a traffic crash is under the influence of alcohol. (If there is a BAC value 'Alcohol Test Result' CANNOT be '1 Pending')

- Enter the alcohol test results in the space provided.
- If not applicable, leave blank.
- Use the Florida Traffic Crash Update Report, HSMV 90010S, to report the results when they are known. **Results must be listed in this space**, not explained in the narrative.

<u>Suspected Drug Use</u>: This classification is used to identify a driver or non-motorist involved in the traffic crash suspected by law enforcement to have used drugs.

- Enter the Suspected Drug Use code in the space provided.

	Suspected Drug Use
1	No
2	Yes
88	Unknown

Drug Tested: This classification is used to indicate the presence of drugs by test. Excludes drugs administered post-crash.

- Enter the Drug Tested code in the space provided.

	Drug Tested
1	Test Not Given
2	Test Refused
3	Test Given
88	Unknown, if Tested

<u>Drug Test Type</u>: This classification is used to indicate the presence of drugs by test type. Excludes drugs administered post-crash.

- Enter the Drug Test Type code in the space provided.
- If code 77 is used, a separate notation must be made in the Narrative to explain. This notation must be listed separately below the last sentence of the narrative section.

Alcohol Test Type

1	Blood
3	Urine
77	Other, Explain in Narrative

Drug Test Result: This classification is used to indicate the presence of drugs by test result. Excludes drugs administered post-crash.

- Enter the Drug Test Result code in the space provided.

Drug Test Result				
1	Positive			
2	Negative			
3	Pending			
88	Unknown			

<u>Source of Transportation to Medical Facility</u>: This classification is used to identify the type and identity of the unit providing transport to the medical facility receiving the patient.

- Enter the Source of Transportation to Medical Facility code in the space provided.
 - If code 77 is used, a separate notation must be made in the Narrative to explain . This notation must be listed separately below the last sentence of the narrative section.

Source	Source of Transportation TO Medical Facility					
1	Not Transported					
2	EMS					
3	Law Enforcement					
77	Other, Explain in Narrative					
88	Unknown					

<u>EMS Agency Name or ID</u>: This space is used to identify the name of the agency that transported the injured drivers, nonmotorist, or passengers to a medical facility or hospital.

- Enter the complete name or ID of the agency.
- Enter 'N/A' if the injured parties refused transport to a medical facility or hospital.

EMS Run Number: This space is used to identify the EMS call number or incident number.

- Enter the EMS Run Number related to the crash.

<u>Medical Facility Transported To</u>: This space is used to identify the name of the hospital or facility that received the injured driver, non-motorist, or passengers.

- Enter the complete name of the hospital or facility.
- If emergency medical personnel (EMS) responded to the traffic crash scene to provide first aid to the injured parties but the parties refused to go to a medical facility with EMS, then enter 'Refused Transport' in the space provided.

<u>Narrative Section</u>: This describes the traffic crash scene. It is always used in conjunction with the Florida Traffic Crash Report, Long Form, HSMV 90010S. The investigating agency report number and the eight digit HSMV crash report number must be identical to all other report pages.

		NARR	ATIVE			REPOR	TING AGI	INCY CASE NUMB	ER		HSMV CI	iash rei	ORTINUN	ABER .			
																	\dashv
																	٦
																	\neg
																	\dashv
																	\neg
																	\dashv
																	┥
																	\neg
																	_
																	-
ADDITIO PERSON # V	VAL PAS	SENGERS				C	ATE OF	BIRTH	IN	SEX	LOC: S	R	ELECT	HU	EP /	ABD	RS
		CURRENT ADDRESS (N	umber and (Street)			CITY	STATE					2	IP CODE			_
SOLINGE OF	TRANSPOL			MS AGENCY P	AME OR ID			N NUMBER			ME	DICAL EA	CILITY TR	ANSPORT	ED TO		
1 Not Trans 2 EMS 3 La 77 Other, Ex	ported w Enforce plain in N	RT TO MEDICAL FACILITY ment arrative 88 Unknown			traine on io									And On the			
PERSON # V	EHICLE #	NAME					DATE O	BIRTH	IN	SEX	LOC: S	R (ELECT	HU	EP /	ABD	RS
		CURRENT ADDRESS (N	umber and 5	Street)			CITY	STATE					z	IP CODE			
SOURCE OF 1 Not Trans 2 EMS 3 La	TRANSPO ported w Enforce	RT TO MEDICAL FACILITY ment arrative 88 Unknown	E	MS AGENCY I	AME OR ID		EMS RU	N NUMBER			ме	DICAL FA	CILITY TR	ANSPORT	ED TO		┥
77 Other, Ex ADDITIO PERSON #	plain in N VAL VIO	Arrative 88 Unknown	VIOLATOR			FL STATUTE NUM	VIBER			CHARG				aī		NUMBE	R
PERSON #			VIOLATOR			FL STATUTE NUM				CHARG						NUMBE	
			nobrion			PESIKIOTE NOR				CHANG	•			- C1/		-	<u> </u>
REPORTI ID/BADGE N	NG OFFI UMBER	GER RANK & NAME						DEPARTME	INT					FHP :	80 P	0 014	ER
HSMV	30010 S (N/D) (rev 05/13)															
						Page of											

Use this section to chronological describe the sequence of events prior to, at, and post collision for each vehicle, drivers and non-motorists. Ensure that the correct section number is used when referring to specific vehicles, drivers or nonmotorists. If additional space is needed, use an additional narrative page.

<u>Reporting Officer</u>: This space is used to identify the investigator and investigating law enforcement agency.

- Enter investigating officer's ID or badge number.
- Enter investigating officer's rank and name in the space provided.
- Enter the complete name of the investigating agency and place an 'X' in the appropriate box (FHP, SO, PD or OTHER).

<u>Diagram Section</u>: This space is used to illustrate the traffic crash scene. The Diagram should be prepared based on the standard operating procedures of the submitting agency.

DIAGRAM	REPORTING AGENCY CASE NUMBER	HSMV CRASH REPORT NUMBER

HSMV 90010 S (N/D) (rev 06/13)

- Location of traffic crash (road names).
- Roadway width of each lane and roadway markings.
- North directional arrow being placed upward or to the right when looking at the page.
- Any physical evidence on the roadway (skid marks, rust, holes, standing water, etc.)
- Each vehicle's position prior to, at, and post crash. This would include where the vehicle was located at final rest upon the officer's arrival on the scene even if the vehicle was moved.

<u>Update Section</u>: This report is used to update or upgrade information previously recorded on a Florida Traffic Crash Report.

When completing this section, code entries must correspond to the vehicle, driver or non-motorist section they are intended to represent and must be updated every 30 days until the investigation is closed. Refer to procedures for entering data on the Long Form, Narrative/Diagram when completing this form.

<u>FOR PRINTED AND MAILED CRASH REPORT UPDATES ONLY – NOT UPDATES SUBMITTED ELECTRONICALLY</u>: Provide the following information when this form is used to update a vehicle, driver, non-motorist section of a Florida Traffic Crash Report (Only the updated information and data to link the Update report with the Long Form and Narrative/Diagram are required):

- Enter an 'X' in the box marked 'Update.'
- *Enter the date of the crash:* The date should be identical to the date of the traffic crash on the Florida Traffic Crash Report, Long Form, HSMV 90010S, unless the date of the traffic crash is being corrected.
- *Enter the county/city code:* The code should be identical to county/city codes on the Florida Traffic Crash Report, Long Form, HSMV 90010S, unless the county/city code is being corrected.
- *Enter the investigating agency report number:* The number must be identical to the investigating agency report or file number on the Florida Traffic Crash Report, Long Form, HSMV 90010S, and Narrative/Diagram pages.
- *Enter the eight digit HSMV Crash Report Number:* The number must be identical to the HSMV crash report number on the Florida Traffic Crash Report, Long Form, HSMV 90010S, and Narrative/Diagram pages.
- Enter the vehicle or person section number that you intend to update.
- *Enter the updated information:* For example, alcohol/drug test results from .000 to .010. Any information that is not updated should be left blank.
- Enter rank, name, and signature of reporting officer.
- Enter the reporting officer's ID or badge number.
- *Enter the complete name of the reporting agency and place an 'X' in the appropriate box* (FHP, SO, PD or OTHER).

<u>Driver Report of Traffic Crash/Driver Exchange of Information (HSMV 90011S)</u>: This form is used ONLY as a Driver Report of Traffic Crash, or Driver Exchange of Information form.

Time and location data, and the vehicle and pedestrian sections should be completed based upon the information requested for each field. This form is used to exchange driver information between the parties involved in a traffic crash.

If an officer decides not to report the crash, then the driver(s) must complete the form and send a copy to the Department.

- The officer should remove Sheet 1 and place an 'X' in the box at the top that identifies the report as a Driver Report of Traffic Crash.
- Place an 'X' in the box at the bottom of Sheet 1 that states 'You must read and comply with the instructions on the back of this page.'

Use this form as a driver exchange of information when a HSMV 90011S form is completed. If this form is not used as a driver exchange, then the officer must provide each driver and/or non-motorist with the other party's driver and vehicle information.

Reportable Crashes

<u>Any</u> truck that has a gross vehicle weight rating (GVWR) of more than 10,000 pounds or a gross combination weight rating (GCWR) of more than 10,000 pounds used on public	Or	Any motor vehicle with seating to transport nine (9) or more people, including the driver's seat	Or	<u>Any</u> motor vehicle displaying a hazardous materials placard (regardless of weight)
highways				

Interstate Commerce: trade, traffic or transportation in the United States.	Intrastate Commerce: a carrier that operates entirely within a state.
 Between a place in a state and a place outside of such state (including a place outside of the U.S. Between two places in a state through another state or a place outside of the U.S. Between two places in a state as part of trade, traffic or transportation originating or terminating outside the state or the U.S. Required to have a USDOT number 	 May or may not be required to have a USDOT number. Originate and terminate within the State. USDOT numbers are in the process of being assigned to intrastate motor carriers in a number of states. This should include state two-character abbreviations on the end (i.e. USDOT 123456FL).
Qualifying Commercial Motor Vehicles	Private Use Vehicles
 A trucking company or individual owner/operator hauling the goods of a business for a fee. (For-Hire Carrier) A manufacturing company hauling its own products to retail stores, or a retail store delivering products to its buyers. A farm hauling its produce to or from the market. A motor coach, airport shuttle, or hotelowned shuttle bus or limousine service transporting passengers. A government-owned truck or bus. A school bus transporting students to/from school or school-related activities. 	 A non-commercial, individual horse owner transporting hay bales from his pasture on one side of the road to his stables on the other side in a truck with a GVWR greater than 10,000 lbs. A homeowner carrying recyclables to a drop-off point in a personally owned pickup truck with a GVWR greater than 10,000 lbs. A family of 10 persons taking a trip in the family's 12-passenger van. A personally owned pickup truck hauling a boat, camper, horse, or utility trailer with a GCWR in excess of 10,000 lbs. not operating in commerce or as part of a business. A family operating a personally owned and registered recreational vehicle or motor home in excess of 10,000 lbs. GVWR.

Private use vehicles are defined as personally-owned trucks or passenger vehicles meant for personal use only, even if greater than 10,000 lbs. If it is a business vehicle, regardless of the circumstances of use, it qualifies to be reported.

Identifying the Responsible Motor Carrier

<u>Motor Carrier</u>: the business entity, individual, partnership, corporation, or religious organization responsible for the transportation of goods, property or people.

For-Hire Carrier: a person engaged in the transportation of goods or passengers for compensation.

<u>Private Motor Carrier</u>: a person who provides transportation of property or passengers, by commercial motor vehicle, and is not a for-hire motor carrier.

Ways to identify motor carriers- most often, the required information can be found on the driver's side door. In order to ensure that the crash is applied to the appropriate motor carrier's record, it is essential that the following information be accurately obtained (full carrier name, physical address, USDOT#)

- 1) Shipping papers
- 2) Lease/rental agreements
- 3) Driver's log
- 4) Vehicle registration

Common problems in identifying the correct information- shipping papers are only required for hazardous material cargo; the driver may say that there are no shipping papers or trip manifest, even when they may be in the vehicle; USDOT# is not available on the shipping papers or the driver's log for the carrier responsible for the load.

Ways to Identify Motor Carriers: Driver Interview

- Are you the Motor Carrier responsible for this load? If not, who is?
- Is the name and USDOT# on the side of your vehicle that of the motor carrier?
- What documentation do you have on board to verify the motor carrier?
- Are your services leased to another carrier?
- Are you using a cargo broker?
- Where is the motor carrier's principle place of business?

http://safer.fmcsa.dot.gov/CompanySnapshot.aspx

U.S. Department of Transportation Federal Motor Carrier Safety Administration Safety and Fitness Electronic Records (SAFER) System				
Company Snapshot The Company Snapshot is a concise electronic record of a company's identification, size, commodity information, and safety record, including the safety rating (if any), a roadside out-of-service inspection summary, and crash information. The Company Snapshot is available via an ad-hoc query (one carrier at a time) free of charge. Search Criteria Users can search by DOT Number, MC/MX Number or Company Name.				
O USDOT Number O MC/MX Number O Name				
Enter Value:				
Markings of Search	Page 12			

- 1) Legal or single trade name of the CMV
- 2) Motor Carrier ID number, preceded by 'USDOT'
- 3) If the name of any person other than the operating carrier appears, the name of the operating carrier must appear and be preceded by 'Operated By.'
- 4) Other identifying information may be displayed on the vehicle if it is <u>not inconsistent</u> with the information required.

Rented and Leased CMVs

- Trip and long-term leasing can cause the names and numbers on the door of a CMV to be different from the names on the shipping papers.
- A company can lease a tractor(s) or the owner's services to pull its load with the company's trailer(s).
- The carrier name and the USDOT# on the driver's side of the tractor may be for the owner of the tractor(s), not the company responsible for the load. (This also applies to leased single-unit trucks.)
- A short-term rental agreement for less than 30 days is required to be inside the vehicle.
- A carrier is required to have the carrier's full name and USDOT# on the side of the vehicle within 30 days of a long-term lease. The USDOT# should also appear on the lease agreement <u>or</u> the outside of the vehicle (even if the rental period is less than 30 days).
- A company can extend a short-term lease in an effort to keep from adding the company name and USDOT# on the vehicle.

Group A (Combination Vehicle)

Any combination of vehicles with a gross combination weight rating (GCWR), or a gross combination weight of 26,001 pounds or more, provided the gross vehicle weight rating (GVWR) of the vehicle(s) being towed is in excess of 10,000 pounds.



Examples: Double/Triple tractors Tank vehicles

Commercial Motor Vehicle Groups

Group B (Heavy Straight Vehicle) Any single vehicle with a GVWR of 26,001 pounds or more, or any such vehicle towing a vehicle not in excess of 10,000 pounds GVWR.



Examples: Concrete Mixers Dump Trucks Flat Beds and School Buses Van/Enclosed Box

Group C (Small Vehicle)

Any single vehicle, or combination of vehicles, that meets neither the definition of Group A nor Group B, but is designated to transport 16 or more passengers including the driver, or is used in the transportation of materials found to be hazardous which require the motor vehicle to be placarded. This includes any quantity of chemical or biological material or agent posing a threat to national security, including toxins.



Exemptions to Being Required to Have a CDL-

- 1) Active duty military possessing a military license, operating a military vehicle.
- 2) Firefighters meeting approved training standards and operating authorized emergency vehicles.
- 3) Farmers
- 4) Individuals operating motor homes or other vehicles used exclusively to transport personal possessions or family members, for non-business purposes.

Comm	Commercial Driver's License (CDL) Endorsements				
Double/Triple Trailers (T)					
Passenger Vehicles (P)					
Tank Vehicles (N)					
Hazardous Materials (H) (any size vehicle)					
School Buses (S)					
Tank & Hazardous Materials (X)	Contraction Contraction				

GVWR/GCWR

<u>Gross Vehicle Weight Rating</u>: (GVWR) is the value specified by the manufacturer as the recommended maximum loaded weight of a single motor vehicle.

<u>Gross Combination Weight Rating</u>: (GCWR) is the value specified by the manufacturer(s) as the recommended maximum loaded weight of a combination (articulated) motor vehicle.

The weight ratings, including GVWR, can be found on the certification label located on the:

- 1) Driver's door or door frame
- 2) Cab behind driver's seat
- 3) Driver-side visor

Second-stage manufacturers may add an additional GVWR plate, which can be a yellow sticker located on the door frame.



Trucks, Pickups, Vans, SUVs Buses * Single Unit Trucks * Tractors * Trailers *North American Border Cross Vehicles*


Vehicle Configuration					
Bus (9-15 Seats, Including Driver)					
Truck/Trailer (Single-Unit Truck Pulling a Trailer)					
Bus (16 or More Seats, Including Driver)					
Truck Tractor (Bobtail)					
Single-Unit (2 Axles, 6 Tires)					
Tractor/Semi Trailer (One Trailer)					
Single-Unit (3 or More Axles)					
Truck Tractor/Double (Two Trailers)					
Truck Tractor/Triple (Three Trailers)					

Cargo Body Type					
Bus (9-15 Seats, Including Driver)					
Van/Enclosed Box					
Bus (16 or More Seats, Including Driver)					
Cargo Tank					
Flat Bed					
Dump					
Concrete Mixer					
Auto Transporter					
Garbage/Refuse					

Grain, Chips, Gravel	States and states
Pole	00-00 0.00
Log	
Intermodal Chassis	
Vehicle Towing Motor Vehicle	A State of the second s
No Cargo Body	

How to Find the Responsible Carrier and Correct U.S. DOT Number				
SIDE OF THE VEHICLE: in most cases, this is good for name and number. Look for a number preceded by the letters: USDOT.	DON'T STOP: keep on lookingThe information on the side of the truck may not be the U.S.DOT number, name, or address of the responsible motor carrier.	 DRIVER INTERVIEW: 1. Is the vehicle leased or rented? 2. Who is the motor carrierresponsible for this load? 3. Who is directing and controlling the movement of this vehicle? 4. Where is the motor carrier's principal place of business? 		
LEASE AGREEMENT: identifies the name of the lesse and their US.DOT number.	DRIVER'S LOG: contains the name of the motor carrier and the citty and State for the carrier's principal place of business.	SHIPPING PAPERS: provide the name of the motor carrier responsible for the load, but not the carrier's U.S.DOT number.		

How to Find	How to Find the Responsible Carrier and Correct U.S. DOT Number			
EXAMPLE 1: John Smith owns his own truck tractor, operating under John Smith Trucking. He contracts with White Manufacturing to take one of its trailers loaded with goods from New York to Los Angeles.	Who is the Motor Carrier:A) John Smith?B) White Manufacturing?	John Smith is the motor carrier, because he is the entity that has agreed to carry this particular load.		
EXAMPLE 2: John Smith, driving his truck tractor, utilizes a cargo broker, K&S Trucking, to obtain goods from Intermodal Inc. shipping company for his return trip back to New York.	Who is the Motor Carrier:A) John Smith?B) K&S Trucking?C) Intermodal Inc.?	John Smith is the motor carrier, because K&S transferred the responsibility of the load to John Smith.		
EXAMPLE 3: John Smith, driving his truck tractor, leases his services to Polyester Chemical Company. Polyester directs Smith to deliver a semi-trailer from New York to St. Louis.	Who is the Motor Carrier: A) John Smith? B) Polyester?	The lease agreement between Polyester and Mr. Smith makes Polyester the motor carrier responsible for the load.		
EXAMPLE 4: John Smith is driving a tractor/semi-trailer owned and operated by ABC Trucking. EXAMPLE 5: John Smith is driving a	 Who is the Motor Carrier: A) John Smith? B) ABC Trucking? Who is the Motor Carrier: 	ABC Trucking is the motor carrier. John Smith is just a driver for ABC Trucking. In this case XYZ is the motor carrier,		
tractor owned by ABC Trucking, which has been leased to XYZ Trucking. XYZ uses the tractor to pull XYZ trailers to its regular shippinbg service.	A) John Smith?B) ABC Trucking?C) XYZ Trucking?	because XYZ is directing the carrying of the load.		



Placards should be on all four sides of the vehicle. For containers with bulk packages inside, if the required ID# marking is not visible, the transport vehicle must be marked on each side and each end.

The four-digit number may be on an orange panel or a white "square-on-opint" panel. If no four-digit number appears on the placard, enter the Placard Name.

The Class Number can be a one- or two-digit number with a decimal in the middle. It is critical for identifying and studying various types of hazardous materials involved in traffic crashes.

Was hazardous cargo released? The intent of this question is to determine whether any of the placarded material was released or escaped from its transport container into the environment. Fuel or oil carried by the vehicle for its own use is NOT considered cargo and should not be reported in this section.

<u>Hazardous Material</u>: a substance or material which has been designated by the U.S. Department of Transportation, or other authorizing entity, as capable of posing an unreasonable risk to health, safety and property when transported in commerce. Any motor vehicle transporting hazardous materials in quantities above the thresholds established by the U.S. Department of Transportation, or other authorized entity, is required to display a hazardous materials placard.

<u>Hazardous Materials Number</u>: the four-digit number from the placard located either on an orange panel or a white 'square-on-point' panel.

<u>Hazardous Materials Placard</u>: a sign required to be affixed to any motor vehicle transporting hazardous materials in quantities above the thresholds established by the U.S. Department of Transportation, or other authorized entity. The placard identifies the hazard class division number, 4-digit hazardous material identification number, or the name of the hazardous material being transported.

<u>Hazardous Materials Class Number</u>: a one- or two-digit number with a decimal in the middle. The number is critical for identifying and studying various types of hazardous materials involved in traffic crashes.

Locating the 1-Digit Class Number-

- The class number is located at the bottom of the hazardous material placard.
- The number may be a single-digit or two-digit number with a decimal in the middle. In instances where the Class Number appears as a two-digit number with a decimal in the middle, only the single-digit should be recorded on the crash report (example: the number '5.1' would be entered on the crash report as '5').
- Class number should also be visible on the <u>required</u> shipping papers.

4-Digit ID Number-

- Commonly referred to as the 'UN' or 'NA' number.
- On cargo tanks the hazardous material ID number may also be found on an orange panel adjacent to the placard.

<u>Hazardous Materials Released</u>: any material other than fuel or oil carried by the vehicle for its own use should be considered cargo.

How do you report a crash involving cargo carrying multiple hazardous materials cargo? If more than one hazardous material is being transported, record the information for the highest quantity of hazardous material transported.

<u>Bulk Package</u>: a package with no immediate form of containment. Bulk packages must be placarded unless cleaned and purged (example: a gas container that is empty, but has not been cleaned or purged, must remain placarded).

- For containers with bulk packages inside, if the required ID# marking on the bulk package is not visible, the transport vehicle must be marked on each side and each end.

Scenario 1: A tractor/semi-trailer is stopped on the shoulder of an open trafficway, with or without a driver, and is struck in the rear by a car which runs off the roadway. The car is towed due to disabling damage.	 Is this a motor vehicle traffic accident? Yes. The car is 'in-transport' on an open trafficway, losing control and causing a harmful event by striking the tractor/semi-trailer. The CMV stopped on the shoulder will be a traffic unit on the crash report.
Scenario 2: A 26,000 lb. single-unit truck is stopped at a gas pump in a gas station off the trafficway. A second 16,000 lb. single-unit truck loses control in the travel lane, runs off the road and enters the gas station striking the truck at the pump causing injury to both drivers, requiring immediate transportation to a hospital.	 Is this a motor vehicle traffic accident? Yes. The second truck is 'in-transport' and loses control on the trafficway, resulting in a harmful event. .
Scenario 3: A tractor/semi-trailer is stopped in a designated parking lane on a ramp to a rest area. The driver begins to pull forward in an effort to leave the parking space. The vehicle strikes and injures a pedestrian standing behind a truck parked in the space in front of the tractor/trailer. The pedestrian is transported to a medical treatment facility.	 Is this a motor vehicle traffic accident? Yes. This is a motor vehicle traffic accident. The tractor/semi-trailer becomes 'in-transport' when it begins to move within the trafficway. The parking lane on the ramp is part of the trafficway.
	-

<u>Parked Motor Vehicle</u>: a motor vehicle not in-transport. A vehicle 'in-transport' is a vehicle which is in motion within a trafficway or on the roadway. To be 'parked' the vehicle must be parked off the roadway.

Appendix B: Trailers

Single Semi Trailer



Tandem Semi Trailer



Tank Trailer





Saddle mount



Boat Trailer



Utility Trailer



House Trailer



Pole Trailer



Towed Vehicle



Auto Transport



Appendix C: County Codes

County Name	County Code	County Name	County Code
Alachua	11	Lee	18
Baker	52	Leon	13
Вау	23	Levy	39
Bradford	45	Liberty	67
Brevard	19	Madison	35
Broward	10	Manatee	15
Calhoun	58	Marion	14
Charlotte	53	Martin	42
Citrus	47	Miami-Dade	01
Clay	48	Monroe	38
Collier	64	Nassau	41
Columbia	29	Okaloosa	43
DeSoto	34	Okeechobee	57
Dixie	54	Orange	07
Duval	2	Osceola	26
Escambia	9	Palm Beach	06
Flagler	61	Pasco	28
Franklin	59	Pinellas	04
Gadsden	21	Polk	05
Gilchrist	55	Putnam	22
Glades	60	Santa Rosa	33
Gulf	66	Sarasota	16
Hamilton	56	Seminole	17
Hardee	30	St. Johns	20
Hendry	49	St. Lucie	24
Hernando	40	Sumter	44
Highlands	27	Suwannee	31
Hillsborough	3	Taylor	37
Holmes	51	Union	63
Indian River	32	Volusia	08
Jackson	25	Wakulla	65
Jefferson	46	Walton	36
Lafayette	62	Washington	50
Lake	12	Unknown	68

Appendix D: City Code

County Code	City Code	County Name	City Name
01	00	Miami-Dade	
01	29	Miami-Dade	Aventura
01	30	Miami-Dade	Bal Harbor
01	32	Miami-Dade	Bay Harbor Islands
01	31	Miami-Dade	Miami-Dade County Schools
01	33	Miami-Dade	Biscayne Gardens
01	34	Miami-Dade	Biscayne Park
01	35	Miami-Dade	Pine Crest Village
01	36	Miami-Dade	Cutler Bay Police
01	36	Miami-Dade	Coconut Grove
01	37	Miami-Dade	Carol City
01	38	Miami-Dade	Coral Gables
01	40	Miami-Dade	Coral Way Village
01	41	Miami-Dade	Miami-Dade Police
01	42	Miami-Dade	Cutler Ridge
01	44	Miami-Dade	El Portal
01	45	Miami-Dade	Bunche Park
01	46	Miami-Dade	Florida City
01	47	Miami-Dade	Browns Village
01	48	Miami-Dade	Golden Beach
01	50	Miami-Dade	Golden Glades
01	51	Miami-Dade	Palmetto Bay
01	52	Miami-Dade	Goulds
01	54	Miami-Dade	Hialeah
01	55	Miami-Dade	Doral
01	56	Miami-Dade	Hialeah Gardens
01	57	Miami-Dade	Miami Gardens
01	58	Miami-Dade	Homestead
01	59	Miami-Dade	Homestead AFB
01	60	Miami-Dade	Indian Creek Village
01	61	Miami-Dade	Islandia
01	62	Miami-Dade	Key Biscayne
01	63	Miami-Dade	Kendall
01	64	Miami-Dade	Medley
01	65	Miami-Dade	Leisure City
01	66	Miami-Dade	Miami
01	67	Miami-Dade	Miami TP
01	68	Miami-Dade	Miami Beach
01	69	Miami-Dade	Miami Lakes
01	70	Miami-Dade	Miami Shores
01	71	Miami-Dade	Norwood
01	72	Miami-Dade	Miami Springs
01	73	Miami-Dade	Miccosukee Indian Reserv.
01	74	Miami-Dade	Naranja
01	76	Miami-Dade	North Bay
01	77	Miami-Dade	Olympia Heights
01	78	Miami-Dade	North Bay Village
01	79	Miami-Dade	Palmetto Estates
01	80	Miami-Dade	North Miami
01	81	Miami-Dade	Pinewood

01	82	Miami-Dade	North Miami Beach
01	83	Miami-Dade	Ojus
01	84	Miami-Dade	Opa-Locka
01	85	Miami-Dade	Perrine
01	86	Miami-Dade	Richmond Heights
01	87	Miami-Dade	South Miami
01	88	Miami-Dade	Sunny Isles Beach
01	88	Miami-Dade	Sunny Isles
01	89	Miami-Dade	Surfside
01	90	Miami-Dade	Sweetwater
01	91	Miami-Dade	Unincorporated Cnt
01	91	Miami-Dade	Miami
01	92	Miami-Dade	Virginia Gardens
01	93	Miami-Dade	West Miami
01	94	Miami-Dade	University of Miami
01	95	Miami-Dade	S Miami Heights
01	96	Miami-Dade	Uleta
01	97	Miami-Dade	Westwood Lakes
01	98	Miami-Dade	Westview
01	99	Miami-Dade	FL International University
02	00	Duval	
02	25	Duval	Jacksonville
02	30	Duval	Atlantic Beach
02	32	Duval	Baldwin
02	34	Duval	Bayard
02	36	Duval	Dinsmore
02	38	Duval	Jacksonville
02	38	Duval	Duval STA
02	40	Duval	Jacksonville Beach
02	42	Duval	Mandarin
02	44	Duval	Neptune Beach
02	46	Duval	Jacksonville University
02	48	Duval	Cecil Field NAS
02	50	Duval	Jacksonville NAS
02	52	Duval	Mayport NAS
02	60	Duval	University of North FL
03	00	Hillsborough	
03	38	Hillsborough	Clair-Mel
03	39	Hillsborough	Brandon
03	40	Hillsborough	Plant City
03	41	Hillsborough	Sweet Water Creek
03	42	Hillsborough	Progress Village
03	43	Hillsborough	Rocky Creek
03	44	Hillsborough	Leto
03	45	Hillsborough	Ruskin
03	46	Hillsborough	E Lake Orient Park
03	47	Hillsborough	Egypt Lake
03	48	Hillsborough	Lake Carroll
03	49	Hillsborough	Lake Magdalene
03	50	Hillsborough	Tampa
03	51	Hillsborough	Palm River
		Hillsborough Hillsborough	•
03	51	-	Palm River

03	56	Hillsborough	Univ. of Tampa
03	58	Hillsborough	MacDill AFB
03	60	Hillsborough	Tampa International Airport
04	00	Pinellas	i anipa nicei nacionali in porc
04	30	Pinellas	Bellair
04	32	Pinellas	Bellair Beach
04	34	Pinellas	Bellair Bluffs
04	36	Pinellas	Clearwater
04	38	Pinellas	Dunedin
04	40	Pinellas	Gulfport
04	42	Pinellas	Indian Rocks Beach
04	44	Pinellas	Kenneth City
04	46	Pinellas	Largo
04	47	Pinellas	Lealman
04	48	Pinellas	Madeira Beach
04	50	Pinellas	N Redington Beach
04	52	Pinellas	Oldsmar
04	54	Pinellas	Pinellas Park
04	56	Pinellas	Redington Beach
04	58	Pinellas	Redington Shores
04	60	Pinellas	Safety Harbor
04	61	Pinellas	Seminole Park
04	62	Pinellas	South Pasadena
04	64	Pinellas	St Petersburg
04	65	Pinellas	St Pete/Clearwater Airport
04	66	Pinellas	St Petersburg Beach
04	68	Pinellas	Tarpon Springs
04	70	Pinellas	Treasure Island
04	72	Pinellas	Eckerd College
04	74	Pinellas	Indian Shores
04	76	Pinellas	Seminole
04	78	Pinellas	Pinellas County Campus PD
05	00	Polk	
05	30	Polk	Auburndale
05	31	Polk	Combee Settlement
05	32	Polk	Bartow
05	33	Polk	East Aurburndale
05	34	Polk Polk	Davenport
05 05	35 36	Polk	Winston Dundee
05	37	Polk	
05	38	Polk	Cypress Gardens
05	40	Polk	Eagle Lake
05	40	Polk	Eagle Peak Frostproof
05	42 43	Polk	Highland Park Village
05	43	Polk	Fort Meade
05	44 46	Polk	Haines City
05	40	Polk	Hillcrest Heights
05	47	Polk	Lake Alfred
05	50	Polk	Lake Hamilton
05			
	52	Polk	Lakeland
	52 53	Polk Polk	Lakeland Lake Holloway
05 05	52 53 54	Polk Polk Polk	Lakeland Lake Holloway Lake Wales

05	55	Polk	West Winter Haven
05	56	Polk	Mulberry
05	60	Polk	
05	61	Polk	Polk City Wahneta
		Polk	
05 05	62 64	Polk	Winter Haven
		Polk Palm Beach	FL Southern College
06	00		Colf Village
06	24	Palm Beach	Golf Village
06	26	Palm Beach	Golfview
06	28	Palm Beach	Atlantis
06	30	Palm Beach	Belle Glade
06	31	Palm Beach	Belvedere Homes
06	32	Palm Beach	Boca Raton
06	34	Palm Beach	Boynton Beach
06	36	Palm Beach	Briny Breezes
06	38	Palm Beach	Cloud Lake
06	40	Palm Beach	Delray Beach
06	41	Palm Beach	Glen Ridge
06	42	Palm Beach	Greenacres City
06	44	Palm Beach	Gulf Stream
06	46	Palm Beach	Haverhill
06	48	Palm Beach	Highland Beach
06	50	Palm Beach	Hypoluxo
06	52	Palm Beach	Juno Beach
06	54	Palm Beach	Jupiter
06	56	Palm Beach	Jupiter Inlet Colony
06	58	Palm Beach	Lake Clarke Shores
06	60	Palm Beach	Lake Park
06	62	Palm Beach	Lake Worth
06	64	Palm Beach	Lantana
06	65	Palm Beach	Loxahatchee Groves
06	66	Palm Beach	Manalapan
06	68	Palm Beach	Mangonia Park
06	70	Palm Beach	North Palm Beach
06	72	Palm Beach	Ocean Ridge
06	74	Palm Beach	Pahokee
06	75	Palm Beach	Palm Beach AFB
06	76	Palm Beach	Palm Beach
06	78	Palm Beach	Palm Beach Gardens
06	80	Palm Beach	Palm Beach Shores
06	82	Palm Beach	Palm Springs
06	84	Palm Beach	Riviera Beach
06	86	Palm Beach	Royal Palm Beach
06	88	Palm Beach	South Bay
06	89	Palm Beach	Wellington
06	90	Palm Beach	South Palm Beach
06	92	Palm Beach	Tequesta Village
06	93	Palm Beach	West Gate
06	94	Palm Beach	West Palm Beach
06	95	Palm Beach	FL Atlantic University
06	96	Palm Beach	Palm Beach School Board
07	00	Orange	
07	30	Orange	Apopka
07	30	Orange	/ popila

07	31	Orange	Bay Lake
07	32	Orange	Belle Isle
07	33	-	
07	34	Orange	Orange Trans Authority Eatonville
		Orange	
07	35	Orange	Edgewood Fairview Shores
07	36	Orange	
07	39	Orange	Mount Dora
07	40	Orange	Maitland
07	41	Orange	Oakland
07	42	Orange	Ocoee
07	43	Orange	Orlovista
07	44	Orange	Azalea park
07	45	Orange	Sky Lake
07	46	Orange	Orlando
07	47	Orange	Conway
07	48	Orange	Pine Hills
07	49	Orange	Holden Hills
07	50	Orange	Windermere
07	51	Orange	Lockhart
07	52	Orange	Winter Garden
07	53	Orange	Lake Buena Vista
07	54	Orange	Winter Park
07	55	Orange	University of Central FL
07	56	Orange	McCoy AFB
07	57	Orange	Orlando TP
07	58	Orange	Orlando AFB
07	70	Orange	Union Park
•	70	Urange	UNUTFAIK
08	00	Volusia	
		-	Daytona Beach
08	00	Volusia	
08 08 08 08 08 08	00 30	Volusia Volusia Volusia Volusia	Daytona Beach
08 08 08	00 30 32	Volusia Volusia Volusia	Daytona Beach Daytona Beach Shores
08 08 08 08 08 08	00 30 32 33	Volusia Volusia Volusia Volusia	Daytona Beach Daytona Beach Shores Daytona Beach Airport
08 08 08 08 08 08 08 08 08 08	00 30 32 33 34	Volusia Volusia Volusia Volusia Volusia	Daytona Beach Daytona Beach Shores Daytona Beach Airport De Bary
08 08 08 08 08 08 08 08 08 08	00 30 30 32 33 34 36 36	Volusia Volusia Volusia Volusia Volusia Volusia	Daytona Beach Daytona Beach Shores Daytona Beach Airport De Bary De Land
08 08 08 08 08 08 08 08 08 08 08 08 08 08	00 30 32 33 34 36 37 37	Volusia Volusia Volusia Volusia Volusia Volusia Volusia	Daytona Beach Daytona Beach Shores Daytona Beach Airport De Bary De Land Deltona
08 08 08 08 08 08 08 08 08 08 08 08 08 08 08 08	00 30 32 33 34 36 37 38	Volusia Volusia Volusia Volusia Volusia Volusia Volusia Volusia	Daytona Beach Daytona Beach Shores Daytona Beach Airport De Bary De Land Deltona Edgewater
08 08 08 08 08 08 08 08 08 08 08 08 08 08 08 08 08 08 08 08	00 30 32 33 34 36 37 38 39 39	Volusia Volusia Volusia Volusia Volusia Volusia Volusia Volusia Volusia	Daytona Beach Daytona Beach Shores Daytona Beach Airport De Bary De Land Deltona Edgewater De Leon Springs
08 08 08 08 08 08 08 08 08 08 08 08 08 08 08 08 08 08 08 08 08 08 08 08	00 30 32 33 34 36 37 38 39 40	Volusia Volusia Volusia Volusia Volusia Volusia Volusia Volusia Volusia Volusia	 Daytona Beach Daytona Beach Shores Daytona Beach Airport De Bary De Land Deltona Edgewater De Leon Springs Holly Hill
08 08 08 08 08 08 08 08 08 08 08 08 08 08 08 08 08 08 08 08 08 08 08 08 08 08 08 08	00 30 32 33 34 36 37 38 39 40 41	Volusia Volusia Volusia Volusia Volusia Volusia Volusia Volusia Volusia Volusia Volusia	 Daytona Beach Daytona Beach Shores Daytona Beach Airport De Bary De Land Deltona Edgewater De Leon Springs Holly Hill Ormond By The sea
08 08 08 08 08 08 08 08 08 08 08 08 08 08 08 08 08 08 08 08 08 08 08 08 08 08 08 08 08 08	00 30 32 33 34 36 37 38 39 40 41 42	Volusia Volusia Volusia Volusia Volusia Volusia Volusia Volusia Volusia Volusia Volusia Volusia Volusia Volusia	 Daytona Beach Daytona Beach Shores Daytona Beach Airport De Bary De Land Deltona Edgewater De Leon Springs Holly Hill Ormond By The sea Lake Helen
08 08 08 08 08 08 08 08 08 08 08 08 08 08 08 08 08 08 08 08 08 08 08 08 08 08 08 08 08 08	00 30 32 33 34 36 37 38 39 40 41 42 44	Volusia Volusia Volusia Volusia Volusia Volusia Volusia Volusia Volusia Volusia Volusia Volusia Volusia Volusia	 Daytona Beach Daytona Beach Shores Daytona Beach Airport De Bary De Land Deltona Edgewater De Leon Springs Holly Hill Ormond By The sea Lake Helen New Smyrna Beach
08 08	00 30 32 33 34 36 37 38 39 40 41 42 44 46	Volusia	 Daytona Beach Daytona Beach Shores Daytona Beach Airport De Bary De Land Deltona Edgewater De Leon Springs Holly Hill Ormond By The sea Lake Helen New Smyrna Beach Oak Hill
08 08	00 30 32 33 34 36 37 38 39 40 41 42 44 46 48	Volusia Volusia Volusia Volusia Volusia Volusia Volusia Volusia Volusia Volusia Volusia Volusia Volusia Volusia Volusia Volusia Volusia Volusia	 Daytona Beach Daytona Beach Shores Daytona Beach Airport De Bary De Land Deltona Edgewater De Leon Springs Holly Hill Ormond By The sea Lake Helen New Smyrna Beach Oak Hill Orange City
08 08	00 30 32 33 34 36 37 38 39 40 41 42 44 46 48 50	Volusia	 Daytona Beach Daytona Beach Shores Daytona Beach Airport De Bary De Land Deltona Edgewater De Leon Springs Holly Hill Ormond By The sea Lake Helen New Smyrna Beach Oak Hill Orange City Ormond Beach
08 08	00 30 32 33 34 36 37 38 39 40 41 42 44 46 48 50 52	Volusia	 Daytona Beach Daytona Beach Shores Daytona Beach Airport De Bary De Land Deltona Edgewater De Leon Springs Holly Hill Ormond By The sea Lake Helen New Smyrna Beach Oak Hill Orange City Ormond Beach Pierson
08 08	00 30 32 33 34 36 37 38 39 40 41 42 44 46 48 50 52 54	Volusia	 Daytona Beach Daytona Beach Shores Daytona Beach Airport De Bary De Land Deltona Edgewater De Leon Springs Holly Hill Ormond By The sea Lake Helen New Smyrna Beach Oak Hill Orange City Ormond Beach Pierson Ponce Inlet
08 08	00 30 32 33 34 36 37 38 39 40 41 42 44 46 48 50 52 54 56 58	Volusia	 Daytona Beach Daytona Beach Shores Daytona Beach Airport De Jaytona Beach Airport De Bary De Land Deltona Edgewater De Leon Springs Holly Hill Ormond By The sea Lake Helen New Smyrna Beach Oak Hill Orange City Ormond Beach Pierson Ponce Inlet Port Orange Seville
08 08	00 30 32 33 34 36 37 38 39 40 41 42 44 46 48 50 52 54 56 58 60	Volusia	 Daytona Beach Daytona Beach Shores Daytona Beach Airport De Bary De Land Deltona Edgewater De Leon Springs Holly Hill Ormond By The sea Lake Helen New Smyrna Beach Oak Hill Orange City Ormond Beach Pierson Ponce Inlet Port Orange Seville South Daytona
08 08	00 30 32 33 34 36 37 38 39 40 41 42 44 46 48 50 52 54 56 58 60 61	Volusia	 Daytona Beach Daytona Beach Shores Daytona Beach Airport De Bary De Land Deltona Edgewater De Leon Springs Holly Hill Ormond By The sea Lake Helen New Smyrna Beach Oak Hill Orange City Ormond Beach Pierson Ponce Inlet Port Orange Seville South Daytona South Peninsula
08 08	00 30 32 33 34 36 37 38 39 40 41 42 44 46 48 50 52 54 56 58 60 61 62	Volusia	 Daytona Beach Daytona Beach Shores Daytona Beach Airport De Bary De Land Deltona Edgewater De Leon Springs Holly Hill Ormond By The sea Lake Helen New Smyrna Beach Oak Hill Orange City Ormond Beach Pierson Ponce Inlet Port Orange Seville South Daytona South Peninsula Bethune Cookman CL
08 08	00 30 32 33 34 36 37 38 39 40 41 42 44 46 48 50 52 54 56 58 60 61 62 64	Volusia	 Daytona Beach Daytona Beach Shores Daytona Beach Airport De Bary De Land Deltona Edgewater De Leon Springs Holly Hill Ormond By The sea Lake Helen New Smyrna Beach Oak Hill Orange City Ormond Beach Pierson Ponce Inlet Port Orange Seville South Daytona South Peninsula
08 08	00 30 32 33 34 36 37 38 39 40 41 42 44 46 48 50 52 54 56 58 60 61 62	Volusia	 Daytona Beach Daytona Beach Shores Daytona Beach Airport De Bary De Land Deltona Edgewater De Leon Springs Holly Hill Ormond By The sea Lake Helen New Smyrna Beach Oak Hill Orange City Ormond Beach Pierson Ponce Inlet Port Orange Seville South Daytona South Peninsula Bethune Cookman CL

09 32 Examplia Century 09 40 Escambia Myrtle Grow 09 45 Escambia Env. Enforement 09 50 Escambia Pensacola 09 62 Escambia Warington 09 63 Escambia University of West FL 09 66 Escambia Corry Field NAS 09 66 Escambia Saufier Field NAS 09 70 Escambia Ellyson Field NAS 09 70 Escambia Saufier Field NAS 09 70 Escambia Saufier Field NAS 10 25 Broward FL Atlantic University 10 25 Broward Corout Creek 10 28 Broward Corout Creek 10 30 Broward Dania 10 31 Broward Dania 10 33 Broward Dania 10 34 Broward Dania 10 35 Broward Dania 10 36 Broward Darie 10 37 Broward Coller Manor 10 38 Broward	09	30	Escambia	Cantonment
19 40 Escambia Myrtle force 09 45 Escambia Env. Enforcement 09 50 Escambia Pensacola 09 62 Escambia Warrington 09 63 Escambia University of West FL 09 66 Escambia Ellyson field NAS 09 68 Escambia Ellyson field NAS 09 70 Escambia Ellyson field NAS 09 72 Escambia Ellyson field NAS 10 25 Broward Cocout Creek 10 25 Broward Cocout Creek 10 28 Broward Cocout Creek 10 30 Broward Dania 10 31 Broward Dania 10 32 Broward Dania 10 33 Broward Darie 10 34 Broward Darie 10 35 Broward Coller Manor 10 36 Broward Carle Springs 10 37 Broward Darie 10 38 Broward Hallandia 10 39 Broward Hallandia				
0945EscambiaEnv. Enforment0950EscambiaPensacola0962EscambiaWest Pensacola0964EscambiaCorry Field NAS0966EscambiaCorry Field NAS0968EscambiaEscambia0970EscambiaSaufley Field NAS0972EscambiaEscambia NAS1000BrowardFL Atlantic University1025BrowardFL Atlantic University1028BrowardCocont Creek1030BrowardCooper City1031BrowardCoarl Springs1033BrowardDania1035BrowardDerifeld1036BrowardDerifeld1037BrowardBradewerd1038BrowardDerifeld1039BrowardCarler Manor1038BrowardHalendale1041BrowardHalendale1042BrowardHalendale1043BrowardHalendale1044BrowardHalendale1045BrowardHalendale1046BrowardHalendale1047BrowardHalendale1048BrowardLauderdale1048BrowardLauderdale1056BrowardHalendale10				•
0950EscambiaPensacola0962EscambiaWarrington0963EscambiaUniversity of West Fe.0966EscambiaCorry Field NAS0968EscambiaEllyson Field NAS0970EscambiaSaufley Field NAS0972EscambiaEscambia1025BrowardFe.1028BrowardCocout Creek1030BrowardCooper City1031BrowardCooper City1032BrowardDania1034BrowardDania1035BrowardColler Manor1036BrowardDarie1037BrowardDarie1038BrowardCaller Manor1039BrowardCarler Manor1036BrowardCarler Manor1037BrowardCarler Manor1038BrowardFL auderdale1041BrowardHallandale1042BrowardHallandale1043BrowardLaderdale1044BrowardLaderdale1045BrowardLaderdale1046BrowardHallandale1047BrowardLaderdale1048BrowardLaderdale1054BrowardLaderdale Lakes1066Brow				-
0962EscambiaWarington0963EscambiaWest Pensacola0964EscambiaCorry Field NAS0968EscambiaSaufley Field NAS0970EscambiaSaufley Field NAS0972EscambiaSaufley Field NAS1000BrowardField NAS1025BrowardCoront Creek1028BrowardCoront Creek1030BrowardCoront Creek1031BrowardCoront Creek1033BrowardDania1034BrowardDania1035BrowardDania1036BrowardDavie1037BrowardDavie1038BrowardDavie1039BrowardCarel Springs1036BrowardDeerfield1037BrowardBraadwey Park1038BrowardCarer Ranch Est1040BrowardHalibadale1041BrowardHalibadale1042BrowardLauderdale by the Sea1043BrowardLauderdale by the Sea1044BrowardHalibadale1045BrowardLauderdale by the Sea1046BrowardLauderdale1046BrowardLauderdale1047BrowardLauderdale <tr< td=""><td></td><td></td><td></td><td></td></tr<>				
0963EscambiaWest Finacola0964EscambiaUniversity of West FL0966EscambiaCorry Field NAS0970EscambiaEllyson Field NAS0972EscambiaEscambia1000BrowardFL Atlantic University1025BrowardCoconut Creek1028BrowardCoconut Creek1030BrowardCooper City1031BrowardDania1032BrowardDania1033BrowardDavie1034BrowardDavie1035BrowardDevie1036BrowardDevie1037BrowardDevie1038BrowardDerefield1039BrowardCarver Ranch Est1040BrowardHalandale1042BrowardHalandale1044BrowardHalandale1045BrowardLavefrale1046BrowardHalandale1054BrowardLavefrale1054BrowardLavefrale1066BrowardLavefrale1063BrowardLavefrale1054BrowardLavefrale1054BrowardLavefrale1066BrowardPermone1066BrowardPermone<				
0964ExambiaUniversity of West FL0966EscambiaCorry Field NAS0968EscambiaSuffey Field NAS0970EscambiaSuffey Field NAS1000BrowardFL Atlantic University1025BrowardCoronut Creek1028BrowardCoconut Creek1030BrowardCooper City1031BrowardCoral Springs1032BrowardDavie1033BrowardDavie1034BrowardDavie1035BrowardDavie1036BrowardDavie1037BrowardColler Manor1038BrowardColler Manor1039BrowardCarver Ranch Est1039BrowardHaluderdale1044BrowardHaliboro Beach1045BrowardHaliboro Beach1046BrowardLaversite1048BrowardLaverdale Lakes1050BrowardLaverdale Lakes1052BrowardLaverdale Lakes1054BrowardMargate1066BrowardMargate1066BrowardMargate1066BrowardMargate1066BrowardPermbroke Park1068BrowardPermbroke Park<				_
0966EscambiaCorry Fiel NAS0968EscambiaEllyson Field NAS0972EscambiaEscambia NAS1000BrowardEscambia NAS1025BrowardFL Atlantic University1028BrowardCorout Creek1029BrowardBrowardale1030BrowardCorout Creek1031BrowardCorout Creek1032BrowardDania1033BrowardDaviek1034BrowardDaviek1035BrowardDeerfield1036BrowardDeerfield1037BrowardDeerfield1038BrowardCarver Ranch Est1039BrowardCarver Ranch Est1041BrowardHallandale1042BrowardHallandale1043BrowardLaderdale1044BrowardHollywood1045BrowardLaderdale the Sea1046BrowardLaderdale the Sea1056BrowardLaderdale the Sea1063BrowardMargate1064BrowardMargate1065BrowardMargate1066BrowardMargate1066BrowardPernbroke Park1066BrowardPernbroke Park <trr>10</trr>				
0968EscambiaElyson Field NAS0970EscambiaSaufley Field NAS1000BrowardEscambia NAS1025BrowardFL Atlantic University1028BrowardCoconut Creek1029BrowardBroward1030BrowardCoaper City1031BrowardCoal Springs1032BrowardDania1033BrowardDavie1034BrowardDavie1035BrowardDavie1036BrowardDeerfield1037BrowardBroadview Park1038BrowardCarver Ranch Est1039BrowardHalandale1040BrowardHalisboro Beach1041BrowardHollywood Rdg Farm1043BrowardLauderdale by the Sea1046BrowardLauderdale by the Sea1048BrowardLauderdale by the Sea1050BrowardLauderdale by the Sea1054BrowardMargate1063BrowardMargate1064BrowardMargate1065BrowardMargate1066BrowardMargate1066BrowardPombroke Park1068BrowardPombroke Park1066BrowardPombroke P				
0970EscambiaSardley Field NAS0972EscambiaEscambia1025BrowardFL Atlantic University1028BrowardCoconut Creek1029BrowardBrowardale1030BrowardCoorel Springs1031BrowardCoral Springs1032BrowardDania1033BrowardDevice1034BrowardDavie1035BrowardDavie1036BrowardDavie1037BrowardCollier Manor1038BrowardBroadview Park1039BrowardCarver Ranch Est1040BrowardHallandale1041BrowardHallandale1042BrowardHallandale1043BrowardHallandale1044BrowardHallandale1045BrowardLake Forest1046BrowardLakeford1054BrowardLauderdale by the Sea1054BrowardMargate1063BrowardMargate1064BrowardMargate1065BrowardMargate1066BrowardMargate1066BrowardPembroke Park1068BrowardPembroke Park1068Broward </td <td></td> <td></td> <td></td> <td></td>				
0972EscambiaEscambia NAS1000BrowardFL Atlantic University1025BrowardCoconut Creek1029BrowardBrowardale1030BrowardCooper City1031BrowardCoal Springs1032BrowardDania1033BrowardWest Park1034BrowardDavie1035BrowardDeerfield1036BrowardDeerfield1037BrowardCarver Ranch Est1038BrowardCarver Ranch Est1039BrowardCarver Ranch Est1040BrowardHallondale1042BrowardHollywood Rdg Farm1043BrowardLake Forest1044BrowardLake Forest1052BrowardLaderdale1052BrowardLaderdale1053BrowardLaderdale1064BrowardLaderdale1065BrowardMargate1066BrowardMargate1068BrowardMargate1068BrowardMargate1068BrowardMargate1068BrowardMargate1068BrowardMargate1068BrowardMargate1068BrowardMarg				
1000BrowardFL Atlantic University1025BrowardCoconut Creek1029BrowardCooper City1030BrowardCooper City1031BrowardCooral Springs1032BrowardDania1033BrowardWest Park1034BrowardDavie1035BrowardDavie1036BrowardDavie1037BrowardBrediew Park1038BrowardCarver Ranch Est1037BrowardBradview Park1038BrowardCarver Ranch Est1039BrowardCarver Ranch Est1040BrowardHallandale1041BrowardHallsboro Beach1042BrowardHollywood Rdg Farm1044BrowardLake Forest1045BrowardLake Forest1046BrowardLakefreet1052BrowardLaderdale by the Sea1054BrowardLaderdale1063BrowardMargate1063BrowardMargate1064BrowardLaderdale1065BrowardMargate1066BrowardMargate1068BrowardPompano Beach1068BrowardPompano Beach10				-
1025BrowardFL Atlantic University1028BrowardCoconut Creek1029BrowardBrowardale1030BrowardCoal Springs1031BrowardDania1032BrowardDania1033BrowardDania1034BrowardDavie1035BrowardDavie1036BrowardDeerfield1037BrowardBroadview Park1038BrowardDearfield1039BrowardCarver Ranch Est1040BrowardHallandale1041BrowardHallandale1042BrowardHallandale1043BrowardHallandale1044BrowardHollywood Mdg Farm1045BrowardLaderdale by the Sea1046BrowardLaderdale by the Sea1052BrowardLaderdale by the Sea1054BrowardLaderdale by the Sea1066BrowardMargate1063BrowardMargate1066BrowardPompano Benk Highands1066BrowardPompano Benk Highands1066BrowardPompano Benk Highands1066BrowardPompano Beach1066BrowardPompano Beach1066Broward<				
1028BrowardCoconut Creek1029BrowardBrowardale1030BrowardCooper City1031BrowardCoral Springs1032BrowardDania1033BrowardWest Park1034BrowardDavie1035BrowardCollier Manor1036BrowardDeerfield1037BrowardBroadview Park1038BrowardFt Lauderdale1039BrowardCarver Ranch Est1040BrowardHaliandale1041BrowardHaliandale1042BrowardHollywood1044BrowardHollywood1045BrowardLauderdale by the Sea1050BrowardLauderdale by the Sea1052BrowardLauderdale by the Sea1056BrowardMargate1061BrowardMargate1062BrowardMargate1063BrowardNorth Lauderdale1064BrowardPembroke Park1065BrowardPembroke Park1066BrowardPembroke Park1066BrowardPembroke Park1067BrowardPembroke Park1068BrowardPembroke Park1066BrowardPembroke Park <td></td> <td></td> <td></td> <td>EL Atlantic University</td>				EL Atlantic University
1029BrowardBrowardale1030BrowardCooper City1031BrowardCoral Springs1032BrowardDania1033BrowardDavie1034BrowardDavie1035BrowardCollier Manor1036BrowardDeerfield1037BrowardBradiew Park1038BrowardRadiew Park1039BrowardCarver Ranch Est1040BrowardHaliandale1041BrowardHaliandale1042BrowardHollywood1043BrowardLadefdale by the Sea1044BrowardLadefdale by the Sea1045BrowardLadeforest1046BrowardLadeforest1050BrowardLadefale by the Sea1052BrowardLadefale by the Sea1056BrowardMargate1061BrowardMargate1062BrowardMargate1063BrowardPompano Bch Highlands1064BrowardPompano Bch Highlands1065BrowardPompano Bch Highlands1066BrowardPompano Bch Highlands1066BrowardPompano Beach1068BrowardPompano Beach1068Broward				-
1030BrowardCooper City1031BrowardCoral Springs1032BrowardDania1033BrowardWest Park1034BrowardDavie1035BrowardCollier Manor1036BrowardDeerfield1037BrowardBroadview Park1038BrowardCarver Ranch Est1039BrowardCarver Ranch Est1040BrowardHallandale1041BrowardHillsbore Beach1042BrowardHollywood1046BrowardLaderdale1047BrowardLaderdale1048BrowardLaderdale1050BrowardLaderdale by the Sea1052BrowardLaderdale by the Sea1054BrowardLaderhill1063BrowardMargate1064BrowardMargate1065BrowardMargate1066BrowardMargate1067BrowardPembroke Park1068BrowardPembroke Park1068BrowardPembroke Park1066BrowardPembroke Park1067BrowardPompano Bch Highlands1068BrowardPembroke Park1068BrowardPompano Bch Highlands <t< td=""><td></td><td></td><td></td><td></td></t<>				
1031BrowardCoral Springs1032BrowardDania1033BrowardWest Park1034BrowardDavie1035BrowardCollier Manor1036BrowardDerfield1037BrowardBroadview Park1038BrowardHauerdale1039BrowardHalindale1040BrowardHalindale1041BrowardHalindale1042BrowardHollywood1043BrowardHollywood1044BrowardHollywood1045BrowardLake Forest1046BrowardLaderdale by the Sea1047BrowardLaderdale by the Sea1052BrowardLaderdale by the Sea1054BrowardLage point1061BrowardMargate1062BrowardMelrose Park1063BrowardNorth Lauderdale1064BrowardNorth Lauderdale1065BrowardPembroke Park1068BrowardPorth Lauderdale1068BrowardNorth Andrews Ter1068BrowardNorth Andrews Ter1068BrowardPembroke Park1068BrowardPorthand Village1068BrowardPorthand Villa				
1032BrowardDania1033BrowardWest Park1034BrowardDavie1035BrowardCollier Manor1036BrowardDeerfield1037BrowardDeerfield1038BrowardFt Lauderdale1039BrowardCarver Ranch Est1040BrowardHallandale1041BrowardHalinotale1042BrowardHollywood Rdg Farm1044BrowardHollywood Rdg Farm1045BrowardLaderdale Lake Forest1046BrowardLaderdale Lakes1047BrowardLaderdale Lakes1050BrowardLaderdale by the Sea1052BrowardLaderhill1054BrowardMargate1061BrowardMargate1062BrowardMargate1063BrowardNorth Laderdale1064BrowardNorth Andrews Ter1065BrowardPompano Bch Highlands1066BrowardPompano Bch Highlands1068BrowardPembroke Park1068BrowardPompano Bch Highlands1068BrowardPompano Bch Highlands1068BrowardPompano Bch Highlands1068BrowardPembroke Pines10 <td></td> <td></td> <td></td> <td></td>				
1033BrowardWest Park1034BrowardDavie1035BrowardCollier Manor1036BrowardDeerfield1037BrowardBroadview Park1038BrowardCarver Ranch Est1039BrowardCarver Ranch Est1040BrowardHallandale1041BrowardHallandale1042BrowardHollywood1043BrowardHollywood1044BrowardHollywood1045BrowardLade forest1046BrowardLade forest1050BrowardLade forest1052BrowardLaderdale by the Sea1054BrowardLay Lake Village1061BrowardMargate1062BrowardMargate1063BrowardMargate1064BrowardPompano Bch Highlands1065BrowardPompano Bch Highlands1066BrowardPompano Bch Highlands1067BrowardPembroke Park1068BrowardPembroke Pines1069BrowardPembroke Pines1069BrowardPembroke Pines1069BrowardPembroke Pines1069BrowardPembroke Pines1069BrowardPem				
1034BrowardDavie1035BrowardCollier Manor1036BrowardDeerfield1037BrowardBroadview Park1038BrowardFt Lauderdale1039BrowardCarver Ranch Est1040BrowardHallandale1041BrowardHacienda1042BrowardHollywood1044BrowardHollywood Rdg Farm1045BrowardLake Forest1046BrowardLauderdale Lakes1047BrowardLauderdale Lakes1050BrowardLauderdale Lakes1052BrowardLauderdale Lakes1053BrowardLay Lake Village1056BrowardMelrose Park1061BrowardMelrose Park1063BrowardMelrose Park1064BrowardPembroke Park1065BrowardPembroke Park1066BrowardNorth Lauderdale1067BrowardReverland Village1068BrowardPembroke Park1069BrowardNorth Andrews Ter1068BrowardPembroke Park1069BrowardPenbroke Park1067BrowardPenbroke Park1068BrowardPenbroke Park1069B				
1035BrowardCollier Manor1036BrowardDeerfield1037BrowardBroadview Park1038BrowardFt Lauderdale1039BrowardCarver Ranch Est1040BrowardHaliandale1041BrowardHalisono Beach1042BrowardHollywood1044BrowardHollywood Rdg Farm1045BrowardLake Forest1047BrowardLauderdale by the Sea1048BrowardLauderdale Lakes1050BrowardLauderdale Lakes1052BrowardLauderdale by the Sea1054BrowardLave Like Village1061BrowardMargate1062BrowardMargate1063BrowardNorth Lauderdale1064BrowardPompano Bch Highlands1065BrowardPembroke Park1066BrowardPembroke Park1068BrowardPembroke Pines1068BrowardPembroke Pines1069BrowardPintation1071BrowardParkland1072BrowardParkland1074BrowardSea Ranch Lakes1075BrowardParkland				
1036BrowardDeerfield1037BrowardBroadview Park1038BrowardFt Lauderdale1039BrowardCarver Rach Est1040BrowardHaliandale1041BrowardHalisboro Beach1042BrowardHollywood1044BrowardHollywood1046BrowardLake Forest1047BrowardLaderdale by the Sea1048BrowardLuderdale Lakes1050BrowardLuderdale by the Sea1052BrowardLaudertail1054BrowardLaudertail1066BrowardMargate1061BrowardMargate1063BrowardMiramar1064BrowardPompano Bch Highlands1065BrowardPompano Bch Highlands1066BrowardPompano Bch Highlands1067BrowardPompano Bch Highlands1068BrowardPompano Bch Highlands1069BrowardRiverland Village1070BrowardParkland1071BrowardParkland1072BrowardPompano Beach1074BrowardSea Ranch Lakes1075BrowardSeminole Indian Reserv.				
1037BrowardBroadview Park1038BrowardFt Lauderdale1039BrowardCarver Ranch Est1040BrowardHallandale1041BrowardHalloro Beach1042BrowardHollywood1044BrowardHollywood1046BrowardHollywood1047BrowardLake Forest1048BrowardLauderdale by the Sea1050BrowardLauderdale Lakes1052BrowardLauderhill1054BrowardLagy Lake Village1061BrowardMargate1062BrowardMargate1063BrowardMerose Park1064BrowardOxth Lauderdale1065BrowardPompano Bch Highlands1066BrowardPembroke Park1067BrowardPembroke Park1068BrowardPembroke Park1068BrowardPembroke Park1069BrowardPembroke Pines1069BrowardRiverland Village1070BrowardParkland1071BrowardParkland1072BrowardSea Ranch Lakes1073BrowardSea Ranch Lakes1074BrowardSea Ranch Lakes1075Broward <td></td> <td></td> <td></td> <td></td>				
1038BrowardFt Lauderdale1039BrowardCarver Ranch Est1040BrowardHallandale1041BrowardHallandale1042BrowardHillsboro Beach1044BrowardHollywood1044BrowardHollywood Rdg Farm1046BrowardLake Forest1047BrowardLake Forest1050BrowardLauderhale by the Sea1052BrowardLauderhill1054BrowardLay Lake Village1060BrowardMargate1061BrowardMargate1063BrowardMargate1064BrowardOakland Park1065BrowardPembroke Park1066BrowardPembroke Park1065BrowardNorth Andrews Ter1066BrowardNorth Andrews Ter1067BrowardNorth Andrews Ter1068BrowardPembroke Park1070BrowardParkland1071BrowardParkland1072BrowardSea Ranch Lakes1074BrowardSea Ranch Lakes1075BrowardSeminole Indian Reserv.				
1039BrowardCarver Ranch Est1040BrowardHallandale1041BrowardHacienda1042BrowardHollywood1044BrowardHollywood Rdg Farm1046BrowardLake Forest1047BrowardLauderdale by the Sea1048BrowardLauderdale by the Sea1050BrowardLauderdale Lakes1052BrowardLauderhill1054BrowardLay Lake Village1060BrowardMargate1061BrowardMargate1062BrowardMiramar1063BrowardOakland Park1064BrowardNorth Lauderdale1065BrowardPembroke Park1066BrowardPompano Bch Highlands1067BrowardNorth Andrews Ter1068BrowardPembroke Pines1069BrowardPembroke Pines1070BrowardParkland1072BrowardParkland1074BrowardSea Ranch Lakes1075BrowardSeminole Indian Reserv.				
1040BrowardHallandale1041BrowardHacienda1042BrowardHillsboro Beach1042BrowardHollywood1044BrowardHollywood Rdg Farm1046BrowardLake Forest1047BrowardLave Forest1050BrowardLuderdale by the Sea1052BrowardLauderhill1054BrowardLary Lake Village1056BrowardLighthouse Point1060BrowardMergate1061BrowardMergate1062BrowardNorth Lauderdale1063BrowardNorth Lauderdale1063BrowardNorth Lauderdale1063BrowardNorth Lauderdale1064BrowardPompano Bch Highlands1065BrowardPembroke Park1066BrowardPembroke Park1067BrowardPembroke Park1068BrowardPembroke Pines1069BrowardPintation1070BrowardPintation1071BrowardParkland1072BrowardSea Ranch Lakes1075BrowardSeminole Indian Reserv.				
1041BrowardHacienda1042BrowardHillsboro Beach1044BrowardHollywood1046BrowardHollywood Rdg Farm1046BrowardLake Forest1047BrowardLauderdale by the Sea1050BrowardLauderdale by the Sea1052BrowardLauderdale Lakes1052BrowardLauderdale Lakes1054BrowardLay Lake Village1056BrowardLighthouse Point1060BrowardMelrose Park1061BrowardMelrose Park1063BrowardOakland Park1063BrowardPembroke Park1065BrowardPembroke Park1066BrowardNorth Lauderdale1067BrowardNorth Andrews Ter1068BrowardPembroke Park1069BrowardPembroke Pines1070BrowardPlantation1071BrowardParkland1072BrowardParkland1075BrowardSemano Beach				
1042BrowardHillsboro Beach1044BrowardHollywood1046BrowardHollywood Rg Farm1047BrowardLake Forest1047BrowardLauderdale by the Sea1050BrowardLuderdale Lakes1052BrowardLauderhill1054BrowardLay Lake Village1056BrowardLighthouse Point1060BrowardMargate1061BrowardMelrose Park1062BrowardNorth Lauderdale1063BrowardOakland Park1064BrowardPompano Bch Highlands1065BrowardPembroke Park1066BrowardNorth Andrews Ter1068BrowardPembroke Pines1069BrowardPixerland Village1070BrowardPlantation1071BrowardParkland1072BrowardSea Ranch Lakes1075BrowardSeminole Indian Reserv.				
1044BrowardHollywood1046BrowardHollywood Rdg Farm1047BrowardLake Forest1048BrowardLauderdale by the Sea1050BrowardLuderdale Lakes1052BrowardLauderhill1054BrowardLay Lake Village1056BrowardLighthouse Point1060BrowardMargate1061BrowardMiramar1063BrowardNorth Lauderdale1063BrowardOakland Park1065BrowardPompano Bch Highlands1066BrowardPompano Bch Highlands1067BrowardNorth Andrews Ter1068BrowardPembroke Park1067BrowardPlantation1070BrowardPlantation1071BrowardParkland1072BrowardParkland1075BrowardSeminole Indian Reserv.				
1046BrowardHollywood Rdg Farm1047BrowardLake Forest1048BrowardLauderdale by the Sea1050BrowardLuderdale Lakes1052BrowardLauderhill1054BrowardLazy Lake Village1056BrowardLighthouse Point1060BrowardMargate1061BrowardMelrose Park1062BrowardNorth Lauderdale1063BrowardOakland Park1065BrowardPompano Bch Highlands1066BrowardPembroke Park1067BrowardNorth Andrews Ter1068BrowardPembroke Pines1069BrowardPiverland Village1070BrowardPenbroke Pines1071BrowardParkland1072BrowardParkland1074BrowardSeminole Indian Reserv.				
1047BrowardLake Forest1048BrowardLauderdale by the Sea1050BrowardLuderdale Lakes1052BrowardLauderhill1054BrowardLazy Lake Village1056BrowardLighthouse Point1060BrowardMargate1061BrowardMelrose Park1062BrowardMiramar1063BrowardNorth Lauderdale1063BrowardOakland Park1064BrowardPompano Bch Highlands1065BrowardPembroke Park1066BrowardPompano Bch Highlands1066BrowardPembroke Park1067BrowardNorth Andrews Ter1068BrowardPembroke Pines1069BrowardPintation1070BrowardPlantation1071BrowardParkland1072BrowardSea Ranch Lakes1074BrowardSeminole Indian Reserv.				
1048BrowardLauderdale by the Sea1050BrowardLuderdale Lakes1052BrowardLauderhill1054BrowardLazy Lake Village1056BrowardLighthouse Point1060BrowardMargate1061BrowardMelrose Park1062BrowardMiramar1063BrowardNorth Lauderdale1063BrowardOakland Park1065BrowardPompano Bch Highlands1066BrowardPembroke Park1067BrowardNorth Andrews Ter1068BrowardPembroke Pines1070BrowardPintation1071BrowardParkland1072BrowardParkland1074BrowardSea Ranch Lakes1075BrowardSeminole Indian Reserv.				
1050BrowardLuderdale Lakes1052BrowardLauderhill1054BrowardLazy Lake Village1056BrowardLighthouse Point1060BrowardMargate1061BrowardMelrose Park1062BrowardMiramar1063BrowardNorth Lauderdale1063BrowardOakland Park1064BrowardOakland Park1065BrowardPembroke Park1066BrowardPembroke Park1067BrowardPembroke Park1068BrowardPembroke Pines1069BrowardRiverland Village1070BrowardPintation1071BrowardParkland1072BrowardSea Ranch Lakes1074BrowardSeminole Indian Reserv.				
1052BrowardLauderhill1054BrowardLazy Lake Village1056BrowardLighthouse Point1060BrowardMargate1061BrowardMelrose Park1062BrowardMiramar1063BrowardNorth Lauderdale1064BrowardOakland Park1065BrowardPompano Bch Highlands1066BrowardPembroke Park1067BrowardNorth Andrews Ter1068BrowardPembroke Pines1069BrowardPinetaion1070BrowardPinetaion1071BrowardParkland1072BrowardSea Ranch Lakes1074BrowardSeminole Indian Reserv.				•
1054BrowardLazy Lake Village1056BrowardLighthouse Point1060BrowardMargate1061BrowardMelrose Park1062BrowardMiramar1063BrowardNorth Lauderdale1064BrowardOakland Park1065BrowardPompano Bch Highlands1066BrowardPembroke Park1067BrowardNorth Andrews Ter1068BrowardPembroke Pines1069BrowardPintation1070BrowardPintation1071BrowardParkland1072BrowardSea Ranch Lakes1074BrowardSeminole Indian Reserv.				
1056BrowardLighthouse Point1060BrowardMargate1061BrowardMelrose Park1062BrowardMiramar1063BrowardNorth Lauderdale1064BrowardOakland Park1065BrowardPompano Bch Highlands1066BrowardPembroke Park1067BrowardNorth Andrews Ter1068BrowardPembroke Pines1069BrowardPintation1070BrowardPlantation1071BrowardParkland1072BrowardSea Ranch Lakes1074BrowardSeminole Indian Reserv.				
1060BrowardMargate1061BrowardMelrose Park1062BrowardMiramar1063BrowardNorth Lauderdale1064BrowardOakland Park1065BrowardPompano Bch Highlands1066BrowardPembroke Park1067BrowardNorth Andrews Ter1068BrowardPembroke Pines1069BrowardRiverland Village1070BrowardPlantation1071BrowardPompano Beach1072BrowardSea Ranch Lakes1074BrowardSeminole Indian Reserv.				, .
1061BrowardMerose Park1062BrowardMiramar1063BrowardNorth Lauderdale1064BrowardOakland Park1065BrowardPompano Bch Highlands1066BrowardPembroke Park1066BrowardPembroke Park1067BrowardNorth Andrews Ter1068BrowardPembroke Pines1069BrowardRiverland Village1070BrowardPlantation1071BrowardParkland1072BrowardSea Ranch Lakes1074BrowardSeminole Indian Reserv.				-
1062BrowardMiramar1063BrowardNorth Lauderdale1064BrowardOakland Park1065BrowardPompano Bch Highlands1066BrowardPembroke Park1067BrowardNorth Andrews Ter1068BrowardPembroke Pines1069BrowardPinebroke Pines1070BrowardPlantation1071BrowardParkland1072BrowardSea Ranch Lakes1074BrowardSeminole Indian Reserv.				-
1063BrowardNorth Lauderdale1064BrowardOakland Park1065BrowardPompano Bch Highlands1066BrowardPembroke Park1067BrowardNorth Andrews Ter1068BrowardPembroke Pines1069BrowardRiverland Village1070BrowardPlantation1071BrowardParkland1072BrowardSea Ranch Lakes1074BrowardSeminole Indian Reserv.				
1064BrowardOakland Park1065BrowardPompano Bch Highlands1066BrowardPembroke Park1067BrowardNorth Andrews Ter1068BrowardPembroke Pines1069BrowardRiverland Village1070BrowardPlantation1071BrowardParkland1072BrowardSea Ranch Lakes1075BrowardSeminole Indian Reserv.				
1065BrowardPompano Bch Highlands1066BrowardPembroke Park1067BrowardNorth Andrews Ter1068BrowardPembroke Pines1069BrowardRiverland Village1070BrowardPlantation1071BrowardParkland1072BrowardSea Ranch Lakes1074BrowardSeminole Indian Reserv.				
1066BrowardPembroke Park1067BrowardNorth Andrews Ter1068BrowardPembroke Pines1069BrowardRiverland Village1070BrowardPlantation1071BrowardParkland1072BrowardPompano Beach1074BrowardSea Ranch Lakes1075BrowardSeminole Indian Reserv.				
1067BrowardNorth Andrews Ter1068BrowardPembroke Pines1069BrowardRiverland Village1070BrowardPlantation1071BrowardParkland1072BrowardPompano Beach1074BrowardSea Ranch Lakes1075BrowardSeminole Indian Reserv.				
1068BrowardPembroke Pines1069BrowardRiverland Village1070BrowardPlantation1071BrowardParkland1072BrowardPompano Beach1074BrowardSea Ranch Lakes1075BrowardSeminole Indian Reserv.				
1069BrowardRiverland Village1070BrowardPlantation1071BrowardParkland1072BrowardPompano Beach1074BrowardSea Ranch Lakes1075BrowardSeminole Indian Reserv.				
1070BrowardPlantation1071BrowardParkland1072BrowardPompano Beach1074BrowardSea Ranch Lakes1075BrowardSeminole Indian Reserv.				
1071BrowardParkland1072BrowardPompano Beach1074BrowardSea Ranch Lakes1075BrowardSeminole Indian Reserv.				-
1072BrowardPompano Beach1074BrowardSea Ranch Lakes1075BrowardSeminole Indian Reserv.				
1074BrowardSea Ranch Lakes1075BrowardSeminole Indian Reserv.				
1075BrowardSeminole Indian Reserv.				
10 76 Broward Sunrise				
	10	76	Broward	Sunrise

10	77	Broward	Tamarac
10	78	Broward	West Hollywood
10	79	Broward	Weston
10	80	Broward	Wilton Manors
11	00	Alachua	
11	30	Alachua	Alachua
11	31	Alachua	Santa Fe Comm College
11	32	Alachua	Archer
11	34	Alachua	Gainesville
11	36	Alachua	Hawthorne
11	38	Alachua	High Springs
11	39	Alachua	La Crosse
11	40	Alachua	Micanopy
11	42	Alachua	Newberry
11	50	Alachua	University of Florida
11	60	Alachua	Waldo
12	00	Lake	
12	28	Lake	Astatula
12	30	Lake	Clermont
12	32	Lake	Eustis
12	34	Lake	Fruitland Park
12	36	Lake	Groveland
12	38	Lake	Howey in the Hills
12	40	Lake	Lady Lake
12	42	Lake	Leesburg
12	50	Lake	Mascotte
12	52	Lake	Minneola
12	53	Lake	Montverde
12	54	Lake	Mount Dora
12	60	Lake	Tavares
12	62	Lake	Umatilla
13	00	Leon	
13	30	Leon	Florida A&M University
13	40	Leon	Florida State University
13	50	Leon	Tallahassee
14	00	Marion	
14	30	Marion	Belleview
14	32	Marion	Dunnellon
14	34	Marion	McIntosh
14	39	Marion	West End
14	40	Marion	Ocala
14	40	Marion	Marion STA
14	42	Marion	Reddick
14	50	Marion	Silver Springs
15	00	Manatee	
15	30	Manatee	Anna Maria
15	32	Manatee	Bradenton
15	34	Manatee	Bradenton Beach
15	35	Manatee	Cedar Hammock
15	36	Manatee	Holmes Beach
15	38	Manatee	Longboat Key
15	40	Manatee	Oneco
		Manatee	Palmetto
15	42	Wallatee	Faimetto

		••	
15	43	Manatee	Parrish
15	44	Manatee	Memphis
15	46	Manatee	Samoset
15	48	Manatee	Bayshore Gardens
15	50	Manatee	West Bradenton
16	00	Sarasota	
16	38	Sarasota	Gulf Gate East
16	39	Sarasota	Kensington Park
16	40	Sarasota	Longboat Key
16	41	Sarasota	Nokomis/Laurel
16	42	Sarasota	North Port
16	43	Sarasota	Sarasota S
16	44	Sarasota	Sarasota Springs
16	45	Sarasota	Siesta Key
16	46	Sarasota	Venice South
16	47	Sarasota	Englewood
16	48	Sarasota	North Port
16	49	Sarasota	Sarasota SE
16	50	Sarasota	Sarasota
16	50	Sarasota	Sarasota STA
16	51	Sarasota	Sarasota-Manatee A
16	52	Sarasota	Ridgewood Heights
16	60	Sarasota	Venice
17	00	Seminole	
17	30	Seminole	Altamonte Springs
17	32	Seminole	Casselberry
17	38	Seminole	Lake Mary
17	40	Seminole	Longwood
17	44	Seminole	Oviedo
17	60	Seminole	Sanford
17	70	Seminole	Winter Springs
17	31	Seminole	Seminole Airport
18	00	Lee	Seminole Airport
18	30	Lee	Bonita Springs
18	40	Lee	Fort Myers
18	40	Lee	Cape Coral
18	41	Lee	Fort Myers Beach
18	42	Lee	Fort Myers SE
18	43	Lee	Ft Myers VL/PIN MN
18	44 45		
		Lee	Lehigh Acres
18	46	Lee	Fort Myers SW
18	47	Lee	North Fort Myers
18	50	Lee	Sanibel
18	55	Lee	Tice
18	56	Lee	Lee County Airport Police
19	00	Brevard	
19	28	Brevard	Canova Beach
19	30	Brevard	Cape Canaveral
19	32	Brevard	Сосоа
19	34	Brevard	Cocoa Beach
19	36	Brevard	Eau Gallie
19			
	38	Brevard	Indialantic
19	38 40	Brevard Brevard	Indialantic Indian Harbour Beach

19	41	Brevard	Mims
19	42	Brevard	Melbourne
19	43	Brevard	West Melbourne
19	44	Brevard	Melbourne Beach
19	45	Brevard	Merritt Island
19	46	Brevard	Palm Bay
19	47	Brevard	June Park
19	48	Brevard	Patrick AFB
19	49	Brevard	Cocoa West
19	50	Brevard	Rockledge
19	51	Brevard	S Patrick Shores
19	52	Brevard	Satellite Beach
19	53	Brevard	West Eau Gallie
19	54	Brevard	Titusville
19	56	Brevard	FL Institute of Technology
19	60	Brevard	Malabar
19	62	Brevard	Palm Shores
19	64	Brevard	Kennedy Space Center
19	65	Brevard	Melbourne Village
19	66	Brevard	Melbourne AA
20	00	St Johns	
20	30	St Johns	FL Memorial CLG
20	40	St Johns	Hastings
20	42	St Johns	Marineland
20	46	St Johns	Ponte Vedra
20	50	St Johns	St Augustine
20	50	St Johns	St Johns STA
		20101113	
	51	St Johns	
20	51	St Johns	FL School for Deaf & Blind
20 20			
20	51 52	St Johns St Johns	FL School for Deaf & Blind
20 20 21	51 52 00	St Johns St Johns Gadsden	FL School for Deaf & Blind St Augustine Beach
20 20 21 21	51 52 00 30	St Johns St Johns <mark>Gadsden</mark> Gadsden	FL School for Deaf & Blind St Augustine Beach Chattahoochee
20 20 21 21 21 21 21	51 52 00 30 32	St Johns St Johns Gadsden Gadsden Gadsden Gadsden	FL School for Deaf & Blind St Augustine Beach Chattahoochee Greensboro Gretna
20 20 21 21 21 21 21 21	51 52 00 30 32 34	St Johns St Johns Gadsden Gadsden Gadsden Gadsden Gadsden	FL School for Deaf & Blind St Augustine Beach Chattahoochee Greensboro Gretna Havana
20 20 21 21 21 21 21 21 21 21	51 52 00 30 32 34 40 45	St Johns St Johns Gadsden Gadsden Gadsden Gadsden Gadsden Gadsden	FL School for Deaf & Blind St Augustine Beach Chattahoochee Greensboro Gretna Havana Midway
20 20 21 21 21 21 21 21 21 21 21	51 52 00 30 32 34 40 45 50	St Johns St Johns Gadsden Gadsden Gadsden Gadsden Gadsden Gadsden Gadsden	FL School for Deaf & Blind St Augustine Beach Chattahoochee Greensboro Gretna Havana Midway Quincy
20 20 21 21 21 21 21 21 21 21 21 21	51 52 00 30 32 34 40 45 50 50	St Johns St Johns Gadsden Gadsden Gadsden Gadsden Gadsden Gadsden Gadsden Gadsden	FL School for Deaf & Blind St Augustine Beach Chattahoochee Greensboro Gretna Havana Midway
20 20 21 21 21 21 21 21 21 21 21 21 21 21 22	51 52 00 30 32 34 40 45 50 50 50 00	St Johns St Johns Gadsden Gadsden Gadsden Gadsden Gadsden Gadsden Gadsden	FL School for Deaf & Blind St Augustine BeachChattahoocheeGreensboroGretnaHavanaMidwayQuincyGadsden STA
20 20 21 21 21 21 21 21 21 21 21 21 21 21 22	51 52 00 30 32 34 40 45 50 50 50 50 50 50 50 30	St Johns St Johns Gadsden Gadsden Gadsden Gadsden Gadsden Gadsden Gadsden Gadsden Putnam	FL School for Deaf & Blind St Augustine BeachChattahoocheeChattahoocheeGreensboroGretnaHavanaMidwayQuincyGadsden STACrescent City
20 20 21 21 21 21 21 21 21 21 21 21 21 21 22 22	51 52 00 30 32 34 40 45 50 50 50 00	St Johns St Johns Gadsden Gadsden Gadsden Gadsden Gadsden Gadsden Gadsden Gadsden Putnam Putnam	FL School for Deaf & Blind St Augustine BeachChattahoocheeGreensboroGretnaHavanaMidwayQuincyGadsden STA
20 20 21 21 21 21 21 21 21 21 21 21 21 22 22	51 52 00 30 32 34 40 45 50 50 50 50 50 50 50 30 30 35 40	St Johns St Johns Gadsden Gadsden Gadsden Gadsden Gadsden Gadsden Gadsden Putnam Putnam Putnam	FL School for Deaf & Blind St Augustine BeachChattahoocheeChattahoocheeGreensboroGretnaHavanaMidwayQuincyGadsden STACrescent CityInterlachenPalatka
20 20 21 21 21 21 21 21 21 21 21 21 21 22 22	51 52 00 30 32 34 40 45 50 50 50 50 50 50 50 50 50 50 50 50 50	St Johns St Johns Gadsden Gadsden Gadsden Gadsden Gadsden Gadsden Gadsden Putnam Putnam Putnam Putnam Putnam	FL School for Deaf & Blind St Augustine BeachChattahoocheeGreensboroGretnaHavanaMidwayQuincyGadsden STACrescent CityInterlachenPalatkaSchool Police Department
20 20 21 21 21 21 21 21 21 21 21 21 22 22 22	51 52 00 30 32 34 40 45 50 50 50 50 50 50 50 50 50 50 50 50 50	St JohnsSt JohnsSt JohnsGadsdenGadsdenGadsdenGadsdenGadsdenGadsdenGadsdenGadsdenPutnam	FL School for Deaf & Blind St Augustine BeachChattahoocheeChattahoocheeGreensboroGretnaHavanaMidwayQuincyGadsden STACrescent CityInterlachenPalatka
20 20 21 21 21 21 21 21 21 21 21 21 21 22 22	51 52 00 30 32 34 40 45 50 50 50 50 50 50 50 50 50 50 50 50 50	St JohnsSt JohnsSt JohnsGadsdenGadsdenGadsdenGadsdenGadsdenGadsdenGadsdenGadsdenPutnam	FL School for Deaf & Blind St Augustine BeachChattahoocheeGreensboroGretnaHavanaMidwayQuincyGadsden STACrescent CityInterlachenPalatkaSchool Police DepartmentWelaka
20 20 21 21 21 21 21 21 21 21 21 21 21 22 22	51 52 00 30 32 34 40 45 50 50 50 50 50 50 50 50 50 50 50 50 50	St JohnsSt JohnsSt JohnsGadsdenGadsdenGadsdenGadsdenGadsdenGadsdenGadsdenGadsdenPutnamPutnamPutnamPutnamPutnamPutnamPutnamPutnamPutnamBay	FL School for Deaf & BlindSt Augustine BeachChattahoocheeGreensboroGretnaHavanaMidwayQuincyGadsden STACrescent CityInterlachenPalatkaSchool Police DepartmentWelakaBayview
20 20 21 21 21 21 21 21 21 21 21 21 22 22 22	51 52 00 30 32 34 40 45 50 50 50 50 50 50 50 50 50 50 50 50 50	St JohnsSt JohnsSt JohnsGadsdenGadsdenGadsdenGadsdenGadsdenGadsdenGadsdenGadsdenGadsdenPutnamPutnamPutnamPutnamPutnamPutnamPutnamBayBayBay	FL School for Deaf & Blind St Augustine BeachChattahoocheeGreensboroGretnaHavanaMidwayQuincyGadsden STACrescent CityInterlachenPalatkaSchool Police DepartmentWelakaBayviewCalloway
20 20 21 21 21 21 21 21 21 21 21 21 22 22 22	51 52 00 30 32 34 40 45 50 50 50 50 50 50 50 50 50 50 50 50 50	St JohnsSt JohnsSt JohnsSt JohnsGadsdenGadsdenGadsdenGadsdenGadsdenGadsdenGadsdenGadsdenGadsdenPutnamPutnamPutnamPutnamPutnamPutnamBayBayBayBayBayBay	FL School for Deaf & Blind St Augustine BeachChattahoocheeGreensboroGretnaHavanaMidwayQuincyGadsden STACrescent CityInterlachenPalatkaSchool Police Department WelakaWelakaCallowayHighland Park
20 20 21 21 21 21 21 21 21 21 21 21 22 22 22	51 52 00 30 32 34 40 45 50 50 50 50 50 50 50 50 50 50 50 50 50	St JohnsSt JohnsSt JohnsGadsdenGadsdenGadsdenGadsdenGadsdenGadsdenGadsdenGadsdenGadsdenGadsdenPutnamPutnamPutnamPutnamPutnamPutnamBay	FL School for Deaf & Blind St Augustine BeachChattahoochee GreensboroGretnaHavanaMidway QuincyQadsden STACrescent CityInterlachen PalatkaSchool Police Department WelakaWelakaCalloway Highland Park Cedar Grove
20 20 21 21 21 21 21 21 21 21 21 21 22 22 22	51 52 00 30 32 34 40 45 50 50 50 50 50 50 50 50 50 50 50 50 50	St JohnsSt JohnsSt JohnsGadsdenGadsdenGadsdenGadsdenGadsdenGadsdenGadsdenGadsdenGadsdenGadsdenPutnamPutnamPutnamPutnamPutnamBay	FL School for Deaf & Blind St Augustine BeachSt Augustine BeachChattahoocheeGreensboroGretnaHavanaMidwayQuincyGadsden STACrescent CityInterlachenPalatkaSchool Police DepartmentWelakaBayviewCallowayHighland ParkCedar GroveLynn Haven
20 20 21 21 21 21 21 21 21 21 21 22 22 22 22	51 52 00 30 32 34 40 45 50 50 50 50 50 50 50 50 50 50 50 50 50	St JohnsSt JohnsSt JohnsGadsdenGadsdenGadsdenGadsdenGadsdenGadsdenGadsdenGadsdenGadsdenGadsdenGadsdenPutnamPutnamPutnamPutnamPutnamBay	FL School for Deaf & Blind St Augustine BeachChattahoocheeGreensboroGretnaHavanaMidwayQuincyGadsden STACrescent CityInterlachenPalatkaSchool Police DepartmentWelakaCallowayHighland ParkCedar GroveLynn HavenMexico Beach
20 20 21 21 21 21 21 21 21 21 21 22 22 22 22	51 52 00 30 32 34 40 45 50 50 50 50 50 50 50 50 50 50 50 50 50	St JohnsSt JohnsSt JohnsGadsdenBadsdenPutnamPutnamPutnamPutnamBay	FL School for Deaf & Blind St Augustine BeachSt Augustine BeachChattahoocheeGreensboroGretnaHavanaMidwayQuincyGadsden STACrescent CityInterlachenPalatkaSchool Police DepartmentWelakaBayviewCallowayHighland ParkCedar GroveLynn Haven
20 20 21 22 22 22 22 22 23	51 52 00 30 32 34 40 45 50 50 50 50 50 50 60 30 35 40 40 45 60 40 45 60 60 28 30 35 40 40 45 60 30 31 32 31 32 34 40 40 50 50 50 50 50 50 50 50 50 50 50 50 50	St JohnsSt JohnsSt JohnsSt JohnsGadsdenGadsdenGadsdenGadsdenGadsdenGadsdenGadsdenGadsdenGadsdenGadsdenPutnamPutnamPutnamPutnamPutnamBayBa	FL School for Deaf & Blind St Augustine BeachChattahoocheeGreensboroGretnaHavanaMidwayQuincyGadsden STACrescent CityInterlachenPalatkaSchool Police Department WelakaWelakaCallowayHighland Park Cedar GroveLynn Haven Mexico Beach Panama City

23	60	Вау	Tyndall AFB
23	62	Bay	Panama City Beach
24	00	St Lucie	
24	30	St Lucie	Fort Pierce NW
24	40	St Lucie	Fort Pierce
24	50	St Lucie	Port St Lucie
24	52	St Lucie	St Lucie Village
25	00	Jackson	
25	28	Jackson	Alford
25	30	Jackson	Cottondale
25	40	Jackson	Graceville
25	42	Jackson	Grand Ridge
25	46	Jackson	Malone
25	50	Jackson	Marianna
25	50	Jackson	Jackson STA
25	51	Jackson	Sneads
25	52	Jackson	Bascom
26	00	Osceola	
26	40	Osceola	Kissimmee
26	50	Osceola	St Cloud
27	00	Highlands	
27	30	Highlands	Avon Park
27	40	Highlands	Lake Placid
27	50	Highlands	Sebring
27	50	Highlands	Highlands STA
27	51	Highlands	Sebring Airport Police
28	00	Pasco	
28	26	Pasco	Beacon Square
28	28	Pasco	Buena Vista
28	30	Pasco	Miami-Dade City
28	30	Pasco	Pasco STA
28	32	Pasco	Jasmine Estates
28	34	Pasco	East Richey Lakes
28	35	Pasco	Land O'Lakes
28 28	40 50	Pasco	New Port Richey
28	60	Pasco Pasco	Port Richey San Antonio
28	62	Pasco	St Leo
28	70	Pasco	Zephyrhills
28 29	00	Columbia	Zephyrnins
29	49	Columbia	Watertown
29	50	Columbia	Fort White
29	51	Columbia	Lake City
30	00	Hardee	Lake City
30	40	Hardee	Bowling Green
30	60	Hardee	Wauchula
30	80	Hardee	Zolfo Springs
31	00	Suwannee	
31	30	Suwannee	Branford
31	40	Suwannee	Live Oak
31	41	Suwannee	Suwannee STA
32	00	Indian River	
32	36	Indian River	Fellsmere
32	50		

		·	
32	38	Indian River	Gifford
32	40	Indian River	Indian River Shores
32	42	Indian River	Orchid
32	50	Indian River	Sebastian
32	52	Indian River	Vero Beach
32	52	Indian River	Indian River STA
32	54	Indian River	Vero Beach South
32	60	Indian River	Wabasso
33	00	Santa Rosa	
33	25	Santa Rosa	Milton Campus
33	40	Santa Rosa	Gulf Breeze
33	42	Santa Rosa	Jay
33	50	Santa Rosa	Milton
33	50	Santa Rosa	Santa Rosa STA
33	52	Santa Rosa	Whiting Field
33	54	Santa Rosa	Eglin AFB
34	00	De Soto	
34	30	De Soto	Arcadia
34	30	De Soto	De Soto STA
35	00	Madison	
35	30	Madison	Greenville
35	32	Madison	Lee
35	40	Madison	Madison
35	40	Madison	Madison STA
36	00	Walton	
36	40	Walton	DeFuniak Springs
36	40	Walton	Walton STA
36	42	Walton	Santa Rosa Beach
36	50	Walton	Eglin AFB
36	52	Walton	Freeport
36	54	Walton	Florala
36	60	Walton	Paxton
36	62	Walton	Port Washington
37	00	Taylor	
37	40	Taylor	Steinhatchee
37	50	Taylor	Perry
38	00	Monroe	Terry
38	30	Monroe	Islamorada
38	40	Monroe	Key Colony Beach
38	40	Monroe	Key Largo
38	41 42	Monroe	
38	42	Monroe	Key West Monroe STA
38	42 43	Monroe	Plantation
38	44	Monroe	Layton Marathon
38	45	Monroe	
38	46	Monroe	Munson Island
38	48	Monroe	Boca Chica
38	50	Monroe	Boca Chica NAS
38	52	Monroe	Tavernier
39	00	Levy	
39	30	Levy	Bronson
39	31	Levy	Department of Agriculture
39	32	Levy	Cedar Key

39	34	Levy	Chiefland
39	40	Levy	Inglis
39	40	Levy	Otter Creek
39	42	Levy	Fanning Springs
39	60	Levy	Williston
39	62	Levy	Yankeetown
40	00	Hernando	
40	30	Hernando	Brooksville
40	40	Hernando	Weeki Wachee
41	00	Nassau	
41	30	Nassau	Callahan
41	40	Nassau	Fernandina Beach
41	40	Nassau	Nassau STA
41	42	Nassau	Hilliard
41	60	Nassau	Yulee
42	00	Martin	Turce
42	39	Martin	Hobe Sound
42	40	Martin	Indiantown
42	41	Martin	Jensen Beach
42	42	Martin	Jupiter Island
42	50	Martin	Ocean Breeze Park
42	52	Martin	Ocean Ridge Park
42	53	Martin	Palm City
42	54	Martin	Port Salerno
42	56	Martin	Port St Lucie
42	60	Martin	Sewalls Point
42	62		Stuart
	UZ	IVIartin	Sludii
		Martin Martin	
42	62	Martin	Martin STA
			Martin STA
42 43 43	62 00	Martin Okaloosa Okaloosa	
42 43 43	62 00 28 30	Martin Okaloosa Okaloosa Okaloosa	Martin STA Cinco Bayou
42 43 43	62 00 28	Martin Okaloosa Okaloosa	Martin STA Cinco Bayou Crestview Ft Walton Beach
42 43 43 43 43	62 00 28 30 32	Martin Okaloosa Okaloosa Okaloosa Okaloosa Okaloosa	Martin STA Cinco Bayou Crestview Ft Walton Beach Okaloosa County Airport
42 43 43 43 43 43 43	62 00 28 30 32 33	Martin Okaloosa Okaloosa Okaloosa Okaloosa	Martin STA Cinco Bayou Crestview Ft Walton Beach Okaloosa County Airport Eglin AFB
42 43 43 43 43 43 43 43	62 00 28 30 32 33 34	Martin Okaloosa Okaloosa Okaloosa Okaloosa Okaloosa Okaloosa	Martin STA Cinco Bayou Crestview Ft Walton Beach Okaloosa County Airport Eglin AFB Ocean City
42 43 43 43 43 43 43 43 43 43	62 00 28 30 32 33 34 34 36	Martin Okaloosa Okaloosa Okaloosa Okaloosa Okaloosa Okaloosa Okaloosa	Martin STA Cinco Bayou Crestview Ft Walton Beach Okaloosa County Airport Eglin AFB
42 43 43 43 43 43 43 43 43 43 43	62 00 28 30 32 33 34 36 40	Martin Okaloosa Okaloosa Okaloosa Okaloosa Okaloosa Okaloosa Okaloosa Okaloosa	Martin STA Cinco Bayou Crestview Ft Walton Beach Okaloosa County Airport Eglin AFB Ocean City Mary Esther
42 43 43 43 43 43 43 43 43 43 43 43	62 00 28 30 32 33 34 36 40 42	Martin Okaloosa Okaloosa Okaloosa Okaloosa Okaloosa Okaloosa Okaloosa Okaloosa Okaloosa	Martin STA Cinco Bayou Crestview Ft Walton Beach Okaloosa County Airport Eglin AFB Ocean City Mary Esther Niceville
42 43 43 43 43 43 43 43 43 43 43	62 00 28 30 32 33 34 34 36 40 42 44	Martin Okaloosa Okaloosa Okaloosa Okaloosa Okaloosa Okaloosa Okaloosa Okaloosa Okaloosa Okaloosa	Martin STA Cinco Bayou Crestview Ft Walton Beach Okaloosa County Airport Eglin AFB Ocean City Mary Esther Niceville Laurel Hill
42 43 43 43 43 43 43 43 43 43 43	62 00 28 30 32 33 33 34 36 40 40 42 44 44	Martin Okaloosa Okaloosa Okaloosa Okaloosa Okaloosa Okaloosa Okaloosa Okaloosa Okaloosa Okaloosa Okaloosa	Martin STA Cinco Bayou Crestview Ft Walton Beach Okaloosa County Airport Eglin AFB Ocean City Mary Esther Niceville Laurel Hill Shalimar Destin
42 43 43 43 43 43 43 43 43 43 43	62 00 28 30 32 33 34 36 40 40 42 44 44 46 55	Martin Okaloosa Okaloosa Okaloosa Okaloosa Okaloosa Okaloosa Okaloosa Okaloosa Okaloosa Okaloosa Okaloosa Okaloosa	Martin STA Cinco Bayou Crestview Ft Walton Beach Okaloosa County Airport Eglin AFB Ocean City Mary Esther Niceville Laurel Hill Shalimar Destin Valparaiso
42 43 43 43 43 43 43 43 43 43 43	62 00 28 30 32 33 34 36 40 42 44 42 44 46 55 60	Martin Okaloosa Okaloosa Okaloosa Okaloosa Okaloosa Okaloosa Okaloosa Okaloosa Okaloosa Okaloosa Okaloosa Okaloosa Okaloosa Okaloosa	Martin STA Cinco Bayou Crestview Ft Walton Beach Okaloosa County Airport Eglin AFB Ocean City Mary Esther Niceville Laurel Hill Shalimar Destin
42 43 43 43 43 43 43 43 43 43 43	62 00 28 30 32 33 34 36 40 42 44 46 55 60 62	Martin Okaloosa Okaloosa Okaloosa Okaloosa Okaloosa Okaloosa Okaloosa Okaloosa Okaloosa Okaloosa Okaloosa Okaloosa Okaloosa	Martin STA Cinco Bayou Crestview Ft Walton Beach Okaloosa County Airport Eglin AFB Ocean City Mary Esther Niceville Laurel Hill Shalimar Destin Valparaiso
42 43 43 43 43 43 43 43 43 43 43	62 00 28 30 32 33 34 36 40 40 42 44 46 55 60 60 62 00	Martin Okaloosa Okaloosa Okaloosa Okaloosa Okaloosa Okaloosa Okaloosa Okaloosa Okaloosa Okaloosa Okaloosa Okaloosa Okaloosa Okaloosa Okaloosa Okaloosa	Martin STA Cinco Bayou Crestview Ft Walton Beach Okaloosa County Airport Eglin AFB Ocean City Mary Esther Niceville Laurel Hill Shalimar Destin Valparaiso Eglin AFB
42 43 43 43 43 43 43 43 43 43 43	62 00 28 30 32 33 34 36 40 40 42 44 46 55 60 62 60 62 00 30	Martin Okaloosa Okaloosa Okaloosa Okaloosa Okaloosa Okaloosa Okaloosa Okaloosa Okaloosa Okaloosa Okaloosa Okaloosa Okaloosa Okaloosa Okaloosa Okaloosa Sumter	Martin STA Cinco Bayou Crestview Ft Walton Beach Okaloosa County Airport Eglin AFB Ocean City Mary Esther Niceville Laurel Hill Shalimar Destin Valparaiso Eglin AFB
42 43 43 43 43 43 43 43 43 43 43	62 00 28 30 32 33 34 36 40 42 44 42 44 46 55 60 60 62 60 62 00 30 30 32	Martin Okaloosa Okaloosa Okaloosa Okaloosa Okaloosa Okaloosa Okaloosa Okaloosa Okaloosa Okaloosa Okaloosa Okaloosa Okaloosa Okaloosa Sumter Sumter	Martin STA Cinco Bayou Crestview Ft Walton Beach Okaloosa County Airport Eglin AFB Ocean City Mary Esther Niceville Laurel Hill Shalimar Destin Valparaiso Eglin AFB Bushnell Center Hill
42 43 43 43 43 43 43 43 43 43 43	62 00 28 30 32 33 34 36 40 42 44 46 55 60 60 62 60 62 00 30 32 34	Martin Okaloosa Okaloosa Okaloosa Okaloosa Okaloosa Okaloosa Okaloosa Okaloosa Okaloosa Okaloosa Okaloosa Okaloosa Okaloosa Sumter Sumter Sumter	Martin STA Cinco Bayou Crestview Ft Walton Beach Okaloosa County Airport Eglin AFB Ocean City Mary Esther Niceville Laurel Hill Shalimar Destin Destin Valparaiso Eglin AFB Bushnell Center Hill Coleman
42 43 43 43 43 43 43 43 43 43 43	62 00 28 30 32 33 34 36 40 40 42 44 46 55 60 62 60 62 00 30 30 32 34 60	Martin Okaloosa Okaloosa Okaloosa Okaloosa Okaloosa Okaloosa Okaloosa Okaloosa Okaloosa Okaloosa Okaloosa Okaloosa Okaloosa Okaloosa Sumter Sumter Sumter Sumter	Martin STA Cinco Bayou Crestview Ft Walton Beach Okaloosa County Airport Eglin AFB Ocean City Mary Esther Niceville Laurel Hill Shalimar Destin Valparaiso Eglin AFB Bushnell Center Hill Coleman Webster
42 43 43 43 43 43 43 43 43 43 43	62 00 28 30 32 33 33 34 36 40 42 42 44 46 55 60 62 60 62 00 30 32 30 32 34 60 62	Martin Okaloosa Okaloosa Okaloosa Okaloosa Okaloosa Okaloosa Okaloosa Okaloosa Okaloosa Okaloosa Okaloosa Okaloosa Okaloosa Okaloosa Sumter Sumter Sumter Sumter Sumter	Martin STA Cinco Bayou Crestview Ft Walton Beach Okaloosa County Airport Eglin AFB Ocean City Mary Esther Niceville Laurel Hill Shalimar Destin Valparaiso Eglin AFB Bushnell Center Hill Coleman Webster
42 43 43 43 43 43 43 43 43 43 43	62 00 28 30 32 33 33 34 36 40 42 42 44 46 55 60 60 62 00 30 32 34 60 62 00 30 32 34 60 62 00 62 00 00 00 00 00 00 00 00 00 00 00 00 00	Martin Okaloosa Okaloosa Okaloosa Okaloosa Okaloosa Okaloosa Okaloosa Okaloosa Okaloosa Okaloosa Okaloosa Okaloosa Okaloosa Sumter Sumter Sumter Sumter Sumter Sumter Sumter	Martin STA Cinco Bayou Crestview Ft Walton Beach Okaloosa County Airport Eglin AFB Ocean City Mary Esther Niceville Laurel Hill Shalimar Destin Valparaiso Eglin AFB Bushnell Center Hill Coleman Webster Wildwood
42 43 43 43 43 43 43 43 43 43 43	62 00 28 30 32 33 34 36 40 40 42 40 42 44 46 55 60 62 62 00 62 00 30 30 32 34 60 62 30 32 34 60 62 00 60 62 00 60 62 00 62 00 62 00 60 60 62 00 62 00 62 00 62 00 62 00 62 00 62 00 62 00 62 00 62 00 62 00 62 00 62 00 62 00 60 62 00 62 00 60 62 00 62 00 62 00 62 00 62 00 62 00 00 00 00 00 00 00 00 00 00 00 00 00	Martin Okaloosa Sumter Okaloosa Sumter	Martin STA Cinco Bayou Crestview Ft Walton Beach Okaloosa County Airport Eglin AFB Ocean City Mary Esther Niceville Laurel Hill Shalimar Destin Valparaiso Eglin AFB Bushnell Center Hill Coleman Webster Wildwood Brooker Hampton
42 43 43 43 43 43 43 43 43 43 43	62 00 28 30 32 33 34 36 40 40 42 44 46 55 60 62 00 62 00 30 30 32 34 60 62 30 32 34 60 62 00 62 00 62 00 62 00 62 00 62 00 62 00 62 00 62 00 62 00 62 00 62 35 35 37	Martin Okaloosa Sumter S	Martin STA Cinco Bayou Crestview Ft Walton Beach Okaloosa County Airport Eglin AFB Ocean City Mary Esther Niceville Laurel Hill Shalimar Destin Destin Valparaiso Eglin AFB Bushnell Center Hill Coleman Webster Wildwood

46 00 Jefferson Monticello 46 40 Jefferson Jefferson STA 47 40 Citrus Crystal River 47 40 Citrus Homosasa 47 41 Citrus Homosasa 48 00 Clay Homosasa 48 00 Clay Green Cove Springs 48 40 Clay Green Cove Springs 48 40 Clay Keytone Heights 48 42 Clay Keytone Heights 48 42 Clay Weytone Heights 48 42 Clay Moldeburg 48 42 Clay Weytone Heights 48 46 Clay Weintern 49 50 Hendry Clewiston 49 50 Hendry Clewiston 50 20 Washington Vernon 50 50 Washington Vernon 51 <th>45</th> <th>40</th> <th>Bradford</th> <th>Bradford STA</th>	45	40	Bradford	Bradford STA
46 40 Jefferson Jefferson STA 47 40 Citrus Crystal River 47 41 Citrus Homosassa 47 42 Citrus Inverness 48 00 Clay Crystal River 48 38 Clay Doctors Inlet 48 40 Clay Green Cove Springs 48 40 Clay Clay Stat 48 42 Clay Orage Park 48 42 Clay Orage Park 48 42 Clay Middleburg 48 46 Clay Middleburg 48 46 Clay Middleburg 49 00 Hendry Clewiston 49 40 Hendry Clewiston 49 50 Hendry Clay 50 20 Washington Carywille 50 30 Washington Vernon 50 30 Washington Vernon 50 30 Washington Vernon 50 30 Washington Vernon 50 60 Washington Vernon 51 30 <t< td=""><td></td><td></td><td></td><td></td></t<>				
4700CitrusCrystal River4741CitrusHomosassa4742CitrusHomosassa4800CiayInverness4838ClayDactos Inlet4840ClayGreen Cove Springs4840ClayGreen Cove Springs4840ClayOrange Park4842ClayKeystone Heights4843ClayPenny Farns4844ClayOrange Park4846ClayMiddleburg4900HendryLee Field NAS4848ClayMiddleburg4900HendryLa Belle5000WashingtonCaryville5020WashingtonCaryville5030WashingtonCaryville5060WashingtonVernon5060WashingtonVernon5130HolmesBonifay5130HolmesBonifay5130HolmesPence De Loon5250BakerMacCenny5352CharlottePorthardorda5354CharlottePorthardorda5440DivieCross City5440DiviePorsehoe Beach5550GitchristFanning Springs5460GitchristFanning Springs5550GitchristF				
4740CitrusCrystal River4741CitrusHomosassa4742CitrusInverness4800ClayInverness4838ClayDoctors Inlet4840ClayGreen Cove Springs4840ClayGreen Cove Springs4840ClayClay STA4842ClayMerstone Heights4842ClayOrange Park4846ClayDer Field NAS4846ClayDer Field NAS4846ClayDer Field NAS4848ClayDer Field NAS4900HendryClewiston4940HendryClewiston4930HendryClewiston5020WashingtonCaryvile5030WashingtonVernon5050WashingtonWernon5030HolmesBonfay5130HolmesBonfay5130HolmesMerlones5130CharlottePonce De Loon5250BakerGlen St. Mary5354CharlotteEnglewod5440DixieCross Citry5440DixieCross Citry5440DixieTorsche Beach5550GichristFraning Springs5460BikerFraning Springs <td></td> <td></td> <td></td> <td>Jefferson STA</td>				Jefferson STA
47 41 Citrus Homosassa 47 42 Citrus Inverness 48 38 Clay Doctors Inlet 48 38 Clay Doctors Inlet 48 40 Clay Core Springs 48 40 Clay Keystone Heights 48 40 Clay Keystone Heights 48 42 Clay Keystone Heights 48 42 Clay Keystone Heights 48 43 Clay Clay State Clay 48 44 Clay Derny Farms 48 46 Clay Lee Field NAS 48 48 Clay Middleburg 49 00 Hendry Lee Heild NS 49 00 Hendry Lee Heild NS 50 20 Washington Clayville 50 30 Washington Clayville 50 30 Holmes Bonifay 51 30 Holmes Bonifay 51 36 </td <td></td> <td></td> <td></td> <td></td>				
47 42 Citrus Inverness 48 00 Clay Octors Inlet 48 38 Clay Green Cove Springs 48 40 Clay Green Cove Springs 48 40 Clay Green Cove Springs 48 40 Clay Clay STA 48 42 Clay Keystone Heights 48 42 Clay Orange Park 48 46 Clay Lee Field NAS 48 46 Clay Mideburg 48 47 Clay Penny Farms 48 48 Clay Mideburg 49 40 Hendry Lewiston 49 50 Hendry La Belle 50 20 Washington Chrylile 50 30 Washington Vernon. 50 50 Washington Wasuau 51 30 Holmes Bonifay 51 30 Holmes Port Charlotte 52 50 Baker				
4800ClayDoctors Inlet4838ClayDoctors Inlet4840ClayClay STA4840ClayClay STA4842ClayClay STA4842ClayMathematical State4844ClayOrange Park4846ClayLee Field NAS4847ClayPenny Farms4847ClayMedieburg4900HendryLee Field NAS4950HendryLee Belle5020WashingtonCaryville5030WashingtonChrylie5030WashingtonChrylie5030WashingtonChrylie5060WashingtonVeron5060WashingtonVeron5130HolmesBonifay5130HolmesHolmes STA5130HolmesWestville5130HolmesWestville5130BakerMaclenny5260BakerMaclenny5350CharlottePort Charlotte5440DixieCross City5440DixieCross City A STA5450DixieFarning Springs5550GilchristFarning Springs5550GilchristFarning Springs5550GilchristFarning Springs </td <td></td> <td></td> <td></td> <td></td>				
4838ClayDectors Inlet4840ClayGray Cray Springs4840ClayClay STA4842ClayKeytone Heights4846ClayVarge Park4846ClayLee Field NAS4847ClayPenny Farms4848ClayMiddleburg4900HendryLee Field NAS4950HendryLee Bield5000WashingtonClewiston5030WashingtonCaryville5030WashingtonCrayville5030WashingtonVernon5060WashingtonVernon5050WashingtonVernon5130HolmesBonifay5130HolmesBonifay5130HolmesBonifay5136HolmesPonce De Leon5136HolmesPonce De Leon5260BakerMacclenny5352CharlottePont Charlotte5440DivieCross City ASTA5440DivieCross City ASTA5446GichristBell5550GickristFanning Springs5446GichristBell5550GickristFanning Springs5460DivieTrenton5550GickristFanning Springs </td <td></td> <td></td> <td></td> <td>Inverness</td>				Inverness
48 40 Clay Green Cove Springs 48 40 Clay Clay STA 48 42 Clay Keystone Heights 48 44 Clay Orage Park 48 46 Clay Penny Farms 48 47 Clay Penny Farms 48 48 Clay Midleburg 49 00 Hendry Clewiston 49 50 Hendry Clewiston 50 20 Washington Caryville 50 30 Washington Caryville 50 30 Washington Vernon 50 60 Washington Vernon 50 50 Washington Vernon 51 30 Holmes Bolifay 51 30 Holmes Ponce De Leon 51 36 Holmes Ponce De Leon 52 50 Baker Macclenny 53 52 Charlotte Prolexoid 54 Charlotte Pordenide			-	
4840ClayClay STA4842ClayKeytone Heights4844ClayOrange Park4846ClayPenny Farms4847ClayPenny Farms4900HendryClewiston4900HendryClewiston4900HendryLa Belle5020WashingtonCaryville5030WashingtonChipley5030WashingtonChipley5060WashingtonVernon5060WashingtonWatsu5130HolmesBonifay5130HolmesBonifay5130HolmesBonifay5130HolmesBonifay5132HolmesPonce De Leon5200BakerGlen St. Mary5250BakerMacclenny5352CharlottePunta Gorda5352CharlottePunta Gorda5440DixieCross City AF STA5440DixieCross City AF STA5440DixieForsshoe Beach5550GichristFaning Springs5550GichristFaning Springs5550GichristFaning Springs5550GichristFaning Springs5550GichristFaning Springs5640HamiltonH			-	
4842ClayKeystone Heights4846ClayDrage Park4846ClayDrage Park4847ClayPendy Farms4848ClayPendy Farms4900HendryLee Field NAS4950HendryLee Veiston4950HendryLee Veiston5000WashingtonCaryville5020WashingtonChipley5030WashingtonChipley5050WashingtonVernon5050WashingtonWasuau5130HolmesBonifay5130HolmesBonifay5130HolmesBonifay5132HolmesPonce De Leon5250BakerGien St. Mary5135CharlottePunta Gorda5250BakerMacClenny5352CharlottePuta Gorda5354CharlottePoltevold5440DixieCross City AF STA5450DixieCross City AF STA5450DixieFareton5550GichristTrenton5550GichristTrenton5550GichristTrenton5640HamiltonHamilton KA				· -
48 44 Clay Orange Park 48 46 Clay Penny Farms 48 48 Clay Penny Farms 49 00 Hendry Clewiston 49 40 Hendry Clewiston 49 50 Hendry Lewiston 50 00 Washington Chipley 50 30 Washington Chipley 50 30 Washington Vernon 50 50 Washington Vernon 50 50 Washington Vernon 50 60 Washington Vernon 51 30 Holmes Holmes STA 51 30 Holmes Vestville 51 30 Holmes Vestville 51 30 Holmes Vestville 51 32 Holmes Vestville 51 36 Holmes Vestville 52 50 Baker Glen St. Mary 53 52 Charlotte Porte				-
48 46 Clay Lee Field NAS 48 47 Clay Penny Farms 49 00 Hendry Clewiston 49 40 Hendry La Belle 50 00 Washington Caryville 50 20 Washington Caryville 50 20 Washington Caryville 50 30 Washington Ebro 50 50 Washington Vernon 50 60 Washington Vernon 50 50 Washington Vernon 50 60 Washington Vernon 51 30 Holmes Bonifay 51 30 Holmes Esto 51 36 Holmes Ponce De Leon 52 60 Baker Gen St. Mary 52 50 Baker Inglewood 53 52 Charlotte Ponta Gorda 53 52 Charlotte Ponta Gorda 54 00 Dixie				
48 47 Clay Penny Farms 48 Clay Middleburg 49 00 Hendry Clewiston 49 50 Hendry Clewiston 49 50 Hendry Clewiston 50 00 Washington Caryville 50 20 Washington Chipley 50 30 Washington Ebro 50 50 Washington Vernon 50 60 Washington Wasau 51 30 Holmes Bonifay 51 30 Holmes Bonifay 51 30 Holmes Ponce De Leon 51 30 Holmes Ponce De Leon 51 36 Holmes Ponce De Leon 52 50 Baker Glen St. Mary 52 50 Baker Borda 53 52 Charlotte Ponta Gorda 53 52 Charlotte Ponta Gorda 54 40 Divie Cross City 54 40 Divie Cross City 54 40 Divie Cross City 54 50 Divie Cross City AF STA			•	-
48 48 Clay Middleburg 49 00 Hendry Clewiston 49 50 Hendry La Belle 50 00 Washington Caryville 50 20 Washington Clayetton 50 20 Washington Clayetton 50 20 Washington Clayetton 50 30 Washington Vernon 50 60 Washington Wausau 50 60 Washington Wausau 51 30 Holmes Bonifay 51 30 Holmes Bonifay 51 30 Holmes Westville 51 32 Holmes Westville 51 32 Bold Holmes Westville 51 32 Bold Holmes Westville 51 36 Holmes More ce Leon 52 50 Baker Maclenny 52 50 Charlotte Port Charlotte 53 <				
49 00 Hendry Clewiston 49 50 Hendry La Belle 50 00 Washington Caryville 50 30 Washington Caryville 50 30 Washington Ebro 50 40 Washington Ebro 50 50 Washington Vernon 50 60 Washington Washington 51 30 Holmes Bonifay 51 36 Holmes Ponce De Leon 52 00 Baker Solo 52 50 Baker Maccenny 53 50 Charlotte Englewood 53 52 Charlotte Polewood 54 Charlotte Englewood Solo 54 Charlotte Englewood So				
4940HendryClewiston4950HendryLa Belle5000WashingtonCaryville5020WashingtonChipley5030WashingtonEbro5050WashingtonVernon5060WashingtonWernon5060WashingtonWernon5100HolmesImage and the set of t				Middleburg
49 50 Hendry La Belle 50 00 Washington Caryville 50 30 Washington Chipley 50 40 Washington Ebro 50 50 Washington Vernon 50 60 Washington Vernon 50 60 Washington Vernon 51 00 Holmes Bonifay 51 30 Holmes Bonifay 51 30 Holmes Bonifay 51 30 Holmes Bonifay 51 32 Holmes Ponce De Leon 51 36 Holmes Maclenny 52 50 Baker Stary 52 50 Baker Maclenny 53 52 Charlotte Punta Gorda 53 52 Charlotte Punta Gorda 54 OO Dixie Stary 54 OO Dixie Stary 54 OO Dixie Stary			-	
5000WashingtonCaryville5020WashingtonChipley5030WashingtonEbro5050WashingtonVernon5060WashingtonWausau5100Holmes5130HolmesBonifay5130HolmesEsto5132HolmesEsto5136HolmesPonce De Leon5200BakerSt5350CharlotteVerson5400CharlotteVerson5350CharlottePonce De Leon5350CharlottePonce De Leon5400OtarlotteVerson5460BakerGlen St. Mary5352CharlottePongenout5460DixiePonte Det Nor5460DixiePonte STA5460DixieCross City AF STA5460DixieDixie STA5460DixieHorseshoe Beach5550GilchristHorseshoe Beach5550GilchristFanning Springs5550GilchristTrenton5640HamiltonJasper			•	
50 20 Washington Caryville 50 30 Washington Chipley 50 40 Washington Ebro 50 50 Washington Vernon 50 60 Washington Vernon 51 00 Holmes Bonifay 51 30 Holmes Bonifay 51 30 Holmes Esto 51 32 Holmes Ponce De Leon 52 00 Baker Maclenny 52 50 Baker Maclenny 53 50 Charlotte Ponce De Leon 53 50 Charlotte Ponta Gorda 53 50 Charlotte Ponta Gorda 53 52 Charlotte Pont Charlotte 54 OO Dixie Starda 54 OO Dixie Cross City STA 54 50 Dixie Cross City STA 54				La Belle
50 30 Washington Chipley 50 40 Washington Ebro 50 50 Washington Vernon 50 60 Washington Wasuau 51 00 Holmes Boifay 51 30 Holmes Ponce De Leon 51 36 Holmes Ponce De Leon 52 50 Baker Soco De Leon 52 50 Baker Maccenny 53 50 Charlotte Pont Gorda 53 50 Charlotte Pont Charlotte 54 Charlotte Port Charlotte Socos City AF STA 54 OO Dixie Cross City AF STA 54 50 Dixie Cross City AF STA <t< td=""><td></td><td></td><td></td><td></td></t<>				
50 40 Washington Ebro 50 50 Washington Vernon 50 60 Washington Wausau 51 00 Holmes Holmes STA 51 30 Holmes Holmes STA 51 32 Holmes Esto 51 32 Holmes Westville 51 36 Holmes Vestville 51 36 Holmes Vestville 51 40 Holmes Vestville 51 40 Holmes Vestville 51 40 Baker MacCenny 52 60 Baker MacCenny 53 50 Charlotte Purta Gorda 53 52 Charlotte Port Charlotte 54 40 Dixie Cross City AF STA 54 40 Dixie Cross City AF STA 54 50 Dixie Cross City AF STA 54				•
50 50 Washington Vernon 50 60 Washington Wausau 51 00 Holmes Bonifay 51 30 Holmes Holmes STA 51 32 Holmes Esto 51 32 Holmes Ponce STA 51 32 Holmes Ponce De Leon 52 00 Baker Stany 52 50 Baker Macclenny 53 00 Charlotte Ponta Gorda 53 50 Charlotte Englewood 53 52 Charlotte Englewood 53 52 Charlotte Port Charlotte 54 00 Dixie STA 54 00 Dixie ST			-	
50 60 Washington Wausau 51 00 Holmes Bonifay 51 30 Holmes Bonifay 51 30 Holmes Esto 51 32 Holmes Esto 51 36 Holmes Westville 51 36 Holmes Ponce De Leon 52 00 Baker Macclenny 52 60 Baker Macclenny 53 50 Charlotte Ponta Gorda 53 50 Charlotte Port Charlotte 53 52 Charlotte Port Charlotte 54 00 Dixie So 54 00 Dixie So 54 40 Dixie So 54 40 Dixie So 54 40 Dixie Cross City 54 50 Dixie Koreshoe Beach 55 46 Gilchrist				
5100Holmes5130HolmesBonifay5130HolmesHolmes STA5132HolmesEsto5136HolmesWestville5140HolmesPonce De Leon5200BakerGlen St. Mary5260BakerMacclenny5300CharlotteTotal Gorda5350CharlottePonta Gorda5352CharlotteEnglewood5354CharlottePort Charlotte5440DixieCross City5440DixieCross City5450DixieCross City AF STA5450DixieTorss City AF STA5450DixieTorss City AF STA5450DixieTorss City AF STA5544GilchristBell5550GilchristFanning Springs5550GilchristTrenton5550GilchristGilchrist STA5640HamiltonJasper				
5130HolmesBonifay5130HolmesHolmes STA5132HolmesEsto5136HolmesWestville5136HolmesPonce De Leon5200BakerGlen St. Mary5260BakerMacclenny5300CharlotteImage St. Mary5350CharlottePont Gorda5350CharlottePont Charlotte5352CharlottePort Charlotte5400DixieCross City5440DixieCross City5440DixieCross City AF STA5450DixieHorseshoe Beach5544GilchristBell5544GilchristFanning Springs5550GilchristTrenton5550GilchristGilchrist STA5640HamiltonJasper5640HamiltonHamilton STA				Wausau
5130HolmesHolmes STA5132HolmesEsto5136HolmesWestville5140HolmesPonce De Leon5200BakerSt. Mary5250BakerMacclenny5300CharlottePunta Gorda5350CharlottePunta Gorda5352CharlottePont Charlotte5400DixieCross City5440DixieCross City5440DixieCross City AF STA5450DixieHorseshoe Beach5544GilchristBell5550GilchristFanning Springs5550GilchristTrenton5550GilchristStarta5640HamiltonJasper5640HamiltonHamilton STA				
5132HolmesEsto5136HolmesWestville5140HolmesPonce De Leon5200BakerSt. Mary5250BakerGlen St. Mary5260BakerMacclenny5300CharlotteMacclenny5350CharlotteEnglewood5352CharlotteEnglewood5354CharlottePort Charlotte5400DixieCross City5440DixieCross City5440DixieStA5450DixieHorseshoe Beach5500GilchristBell5544GilchristBell5550GilchristFanning Springs5550GilchristGilchrist STA5640HamiltonJasper5640HamiltonHamilton STA				•
5136HolmesWestville5140HolmesPonce De Leon5200BakerGlen St. Mary5250BakerMacclenny5300CharlotteTotal Gorda5350CharlottePunta Gorda5352CharlotteEnglewood5352CharlottePont Charlotte5400DixieTotal Corda5400DixieStal5400DixieCross City5440DixieCross City AF STA5450DixieCross City AF STA5450DixieBell5544GilchristBell5550GilchristTrenton5550GilchristGilchrist STA5640HamiltonJasper5640HamiltonHamilton STA				
5140HolmesPonce De Leon5200BakerGlen St. Mary5250BakerMacclenny5300CharlottePunta Gorda5350CharlottePunta Gorda5352CharlottePort Charlotte5354CharlottePort Charlotte5400DixieCross City5440DixieCross City5440DixieCross City AF STA5450DixieCross City AF STA5450DixieHorseshoe Beach5546GilchristFanning Springs5550GilchristTrenton5550GilchristTrenton5550GilchristTrenton5640HamiltonJasper				
5200BakerGlen St. Mary5250BakerMacclenny5360CharlottePunta Gorda5350CharlotteEnglewood5352CharlotteEnglewood5354CharlottePort Charlotte5400DixieTorso City5440DixieCross City5440DixieCross City5450DixieCross City AF STA5450DixieTorseshoe Beach5544GilchristBell5546GilchristFanning Springs5550GilchristTrenton5550GilchristFanning Springs5550GilchristFanning Springs5640HamiltonJasper5640HamiltonHamilton STA				
5250BakerGlen St. Mary5260BakerMacclenny5300CharlottePunta Gorda5350CharlotteEnglewood5352CharlottePort Charlotte5400DixieTors City5440DixieCross City5440DixieDixie STA5450DixieHorseshoe Beach5500GilchristStaning Springs5544GilchristFanning Springs5550GilchristTrenton5550GilchristGilchrist STA5640HamiltonJasper				Ponce De Leon
5260BakerMacclenny5300CharlottePunta Gorda5350CharlotteEnglewood5352CharlottePort Charlotte5400DixieCross City5440DixieCross City5440DixieCross City AF STA5450DixieCross City AF STA5450DixieCross City AF STA5450DixieBell5546GilchristFanning Springs5550GilchristTrenton5550GilchristGilchrist STA5640HamiltonJasper5640HamiltonHamilton STA				
5300Charlotte5350CharlottePunta Gorda5352CharlotteEnglewood5354CharlottePort Charlotte5400DixieCross City5440DixieDixie STA5440DixieCross City AF STA5450DixieCross City AF STA5450DixieHorseshoe Beach5544GilchristBell5546GilchristFanning Springs5550GilchristTrenton5550GilchristGilchrist STA5640HamiltonJasper5640HamiltonHamilton STA				•
5350CharlottePunta Gorda5352CharlotteEnglewood5354CharlottePort Charlotte5400DixieT5440DixieCross City5440DixieDixie STA5450DixieCross City AF STA5450DixieT5544GilchristBell5550GilchristFanning Springs5550GilchristTrenton5550GilchristGilchrist STA5640HamiltonJasper5640HamiltonHamilton STA				Macclenny
5352CharlotteEnglewood5354CharlottePort Charlotte5400Dixie5440DixieCross City5440DixieDixie STA5445DixieCross City AF STA5450DixieHorseshoe Beach5544GilchristBell5550GilchristFanning Springs5550GilchristGilchrist5550GilchristGilchrist STA5640HamiltonJasper5640HamiltonHamilton STA				
5354CharlottePort Charlotte5400DixieCross City5440DixieDixie STA5440DixieCross City AF STA5445DixieCross City AF STA5450DixieHorseshoe Beach5500GilchristBell5544GilchristBell5550GilchristTrenton5550GilchristGilchrist STA5640HamiltonJasper5640HamiltonHamilton STA				
5400Dixie5440DixieCross City5440DixieDixie STA5445DixieCross City AF STA5450DixieHorseshoe Beach5500GilchristSell5544GilchristBell5550GilchristTrenton5550GilchristTrenton5550GilchristGilchrist STA5640HamiltonJasper5640HamiltonHamilton STA				-
5440DixieCross City5440DixieDixie STA5445DixieCross City AF STA5450DixieHorseshoe Beach5500GilchristBell5546GilchristFanning Springs5550GilchristGilchrist5550GilchristGilchrist STA5640HamiltonJasper5640HamiltonHamilton STA				Port Charlotte
5440DixieDixie STA5445DixieCross City AF STA5450DixieHorseshoe Beach5500GilchristSell5544GilchristBell5546GilchristFanning Springs5550GilchristTrenton5550GilchristGilchrist5640HamiltonJasper5640HamiltonHamilton STA				
5445DixieCross City AF STA5450DixieHorseshoe Beach5500GilchristSell5544GilchristBell5550GilchristFanning Springs5550GilchristTrenton5550GilchristGilchrist STA5640HamiltonJasper5640HamiltonHamilton STA				
5450DixieHorseshoe Beach5500GilchristBell5546GilchristFanning Springs5550GilchristTrenton5550GilchristGilchrist5640HamiltonJasper5640HamiltonHamilton STA				
5500Gilchrist5544GilchristBell5546GilchristFanning Springs5550GilchristTrenton5550GilchristGilchrist STA5640HamiltonJasper5640HamiltonHamilton STA				
5544GilchristBell5546GilchristFanning Springs5550GilchristTrenton5550GilchristGilchrist STA5640HamiltonJasper5640HamiltonHamilton STA				Horseshoe Beach
5546GilchristFanning Springs5550GilchristTrenton5550GilchristGilchrist STA5640HamiltonJasper5640HamiltonHamilton STA				
5550GilchristTrenton5550GilchristGilchrist STA5600HamiltonJasper5640HamiltonHamilton STA				
5550GilchristGilchrist STA5600HamiltonJasper5640HamiltonHamilton STA				
5600Hamilton5640HamiltonJasper5640HamiltonHamilton STA				
5640HamiltonJasper5640HamiltonHamilton STA				Gilchrist STA
5640HamiltonHamilton STA				
56 42 Hamilton Jennings				
	56	42	Hamilton	Jennings

56	60	Hamilton	White Springs
57	00	Okeechobee	
57	50	Okeechobee	Okeechobee
57	50	Okeechobee	Okeechobee STA
58	00	Calhoun	
58	30	Calhoun	Altha
58	32	Calhoun	Blountstown
58	32	Calhoun	Calhoun STA
59	00	Franklin	
59	30	Franklin	Apalachicola
59	31	Franklin	Eastpoint
59	32	Franklin	Carrabelle
60	00	Glades	
60	40	Glades	Moore Haven
61	00	Flagler	
61	28	Flagler	Beverly Beach
61	30	Flagler	Bunnell
61	40	Flagler	Flagler Beach
61	42	Flagler	Marineland
61	44	Flagler	Painters Hill
61	53	Flagler	Palm Coast
62	00	Lafayette	
62	40	Lafayette	Мауо
62	40	Lafayette	Lafayette STA
63	00	Union	
63	40	Union	Lake Butler
63	40	Union	Union STA
63	41	Union	Raiford
63	50	Union	Worthington Springs
64	00	Collier	
64	40	Collier	Everglades
64	50	Collier	Immokalee
64	52	Collier	Naples
64	52	Collier	Collier STA
64	54	Collier	North Naples
64	56	Collier	East Naples
64	58	Collier	Marco Island
65	00	Wakulla	
65	30	Wakulla	Crawfordville
65	30	Wakulla	Wakulla STA
65	60	Wakulla	Sopchoppy
65	62	Wakulla	St Marks
65	64	Wakulla	Wakulla
66	00	Gulf	
66	40	Gulf	Port St Joe
66	40	Gulf	Gulf STA
66	50	Gulf	Ward Ridge
66	52	Gulf	Wewahitchka
67	00	Liberty	
67	30	Liberty	Bristol
67	30	Liberty	Liberty STA
68	00	Unknown	

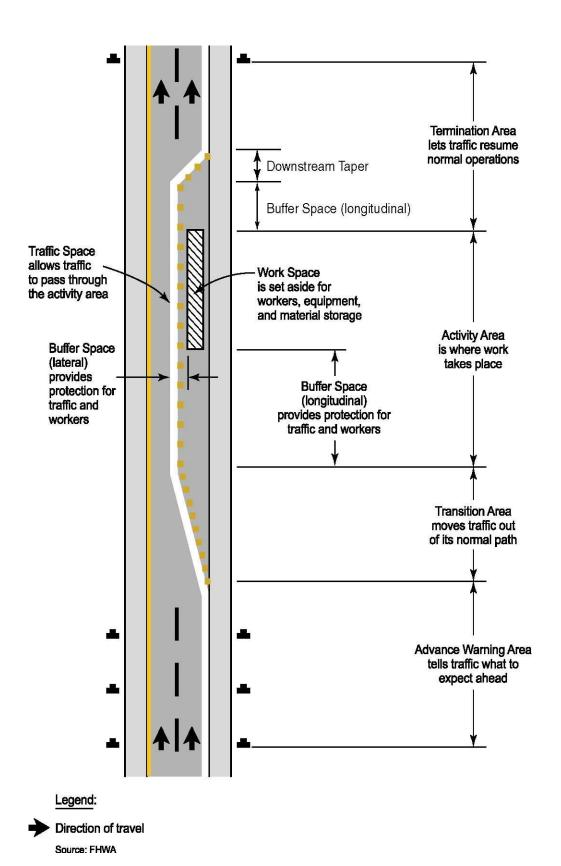
Appendix E: State/Country Abbreviation

State Abbreviation	State Name	United States
AL	Alabama	U
AK	Alaska	U
AZ	Arizona	U
AR	Arkansas	U
CA	California	U
СО	Colorado	U
СТ	Connecticut	U
DE	Delaware	U
DC	District of Columbia	U
FL	Florida	U
GA	Georgia	U
GU	Guam	U
н	Hawaii	U
ID	Idaho	U
IL	Illinois	U
IN	Indiana	U
IA	lowa	U
KS	Kansas	U
KY	Kentucky	U
LA	Louisiana	U
ME	Maine	U
MD	Maryland	U
MA	Massachusetts	U
MI	Michigan	U
MN	Minnesota	U
MS	Mississippi	U
MO	Missouri	U
MT	Montana	U
NE	Nebraska	U
NV	Nevada	U
NH	New Hampshire	U
NJ	New Jersey	U

NM	New Mexico	U
NY	New York	U
NC	North Carolina	U
ND	North Dakota	U
ОН	Ohio	U
ОК	Oklahoma	U
OR	Oregon	U
PA	Pennsylvania	U
RI	Rhode Island	U
SC	South Carolina	U
SD	South Dakota	U
ТХ	Texas	U
UT	Utah	U
VT	Vermont	U
VI	Virgin Islands	U
VA	Virginia	U
WA	Washington	U
WV	West Virginia	U
PR	Puerto Rico	U
TN	Tennessee	U
WI	Wisconsin	U
WY	Wyoming	U
State Abbreviation	State Name	Canada
AB	Alberta	С
BC	British Columbia	С
MB	Manitoba	C
NB	New Brunswick	С
NF	Newfoundland	С
NT	Northwest Territories	С
NS	Nova Scotia	С
ON	Ontario	С
PE	Prince Edward Island	С
QC	Quebec	C
QC SK	Quebec Saskatchewan	C C

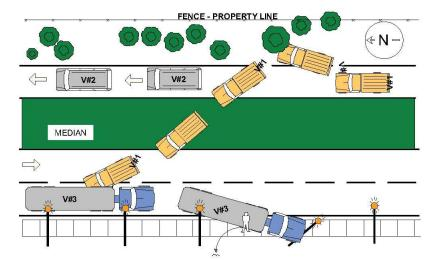
State AbbreviationState NameMexicoState AbbreviationState NameMexicoAGAguascalientesMBABaja California NorteMBJBaja California SurMCMCampecheMCIChiapasMCHChihuahuaMCUCoahuila De ZaragozaMDFDistito FederalMDFDistito FederalMGTGuanajuatoMGRGuerreroMJLJaliscoMJLJaliscoMMXMexicoMMRMorelosMMRMorelosMQUQuerrero De ArteagaMQRQuintana RooMSISinaloaMTATamaulibasMQVVeracruzMYUYucatanMYUYucatanM	CD	Canada	С
AGAguascalientesMBABaja California NorteMBJBaja California SurMCMCampecheMCIChiapasMCHChihuahuaMCUCoahulia De ZaragozaMCLColimaMDFDistito FederalMDODurangoMGTGuanajuatoMGRGuerreroMJLJaliscoMMXMexicoMMRMorelosMNANayaritMQUQuertero De ArteagaMQQQuintana RooMSISinaloaMSSSinaloaMTATamaulibasMTATamaulibasMVUYucatanMVUYucatanM	State Abbreviation	State Name	Mexico
BABaja California NorteMBJBaja California SurMCMCampecheMCIChiapasMCHChihuahuaMCUCoahuila De ZaragozaMCLColimaMDFDistito FederalMDGDurangoMGRGuerreroMHLHidalgoMJLJaliscoMMKMexicoMMRMorelosMMRNayaritMQUQueretor De ArteagaMQUSan Luis PotosiMGSSonoraMSQSonoraMTATamaulibasMTATamaulibasMVCVeracruzMVCVeracruzMVUYucatanM	State Abbreviation	State Name	Mexico
Bjacalifornia SurMCMCampecheMCIChiapasMCHChihuahuaMCUCoahuila De ZaragozaMCLColimaMDFDistito FederalMDODurangoMGTGuanajuatoMHLHidalgoMJLJaliscoMMXMexicoMMRMorelosMMRNayaritMQUQueretor De ArteagaMQUSan Luis PotosiMSISinaloaMSISinaloaMTATamaulibasMTATamaulibasMVCVeracruzMVCVeracruzMVCVeracruzMYUYucatanM	AG	Aguascalientes	Μ
CMCampecheMCIChiapasMCHChihuahuaMCUCoahulia De ZaragozaMCLColimaMCLColimaMDFDistito FederalMDODurangoMGTGuanajuatoMGRGuerreroMHLHidalgoMJLJaliscoMMXMexicoMMRMorelosMNANayaritMOAOaxacaMQUQueretero De ArteagaMSISinaloaMSSOSonoraMTATamaulibasMTLTlaxcalaMYUYucatanM	BA	Baja California Norte	М
CIChiapasMCHChihuahuaMCUCoahulia De ZaragozaMCLColimaMDFDistito FederalMDODurangoMGTGuanajuatoMGRGuerreroMHLHidalgoMJLJaliscoMMXMexicoMMMMorelosMMANayaritMNANayaritMOAOaxacaMQUQuertero De ArteagaMSLSan Luis PotosiMSSSinaloaMTBTabascoMTLTlaxcalaMVCVeracruzMYUYucatanM	BJ	Baja California Sur	Μ
CHChihuahuaMCUCoahuila De ZaragozaMCLColimaMDFDistito FederalMDODurangoMGTGuanajuatoMGRGuerreroMHLHidalgoMJIJaliscoMMXMexicoMMRMorelosMNANayaritMOAOaxacaMQUQuertero De ArteagaMQQQuintana RooMSLSan Luis PotosiMSSSinaloaMTBTabascoMTLTlaxcalaMVCVeracruzMYUYucatanM	СМ	Campeche	М
CUCoahuila De ZaragozaMCLColimaMDFDistito FederalMDODurangoMGTGuanajuatoMGRGuerreroMHLHidalgoMJLJaliscoMMXMexicoMMRMorelosMNANayaritMOAOaxacaMQUQueretero De ArteagaMQRQuintana RooMSLSan Luis PotosiMSSSinaloaMTATamaulibasMVCVeracruzMVUYucatanM	CI	Chiapas	М
CLColimaMDFDistito FederalMDODurangoMGTGuanajuatoMGRGuerreroMHLHidalgoMJLJaliscoMMXMexicoMMCMichoacan De OcampoMMRMorelosMNANayaritMOAOaxacaMQUQueretero De ArteagaMQRQuintana RooMSLSan Luis PotosiMSSSonoraMTBTabascoMTLTlaxcalaMVCVeracruzMYUYucatanM	СН	Chihuahua	М
DFDistito FederalMDODurangoMGTGuanajuatoMGRGuerreroMHLHidalgoMJLJaliscoMMXMexicoMMCMichoacan De OcampoMMRMorelosMNANayaritMOAOaxacaMQUQueretero De ArteagaMQQSan Luis PotosiMSLSan Luis PotosiMSSSonoraMTATamaulibasMVCVeracruzMYUYucatanM	CU	Coahuila De Zaragoza	М
DODurangoMGTGuanajuatoMGRGuerreroMHLHidalgoMJLJaliscoMMXMexicoMMCMichoacan De OcampoMMRMorelosMNANayaritMNAOaxacaMOAOaxacaMQUQueretero De ArteagaMQRSon Luis PotosiMSLSan Luis PotosiMSOSonoraMTATamaulibasMVCVeracruzMYUYucatanM	CL	Colima	М
GTGuanajuatoMGRGuerreroMHLHidalgoMJLJaliscoMMXMexicoMMCMichoacan De OcampoMMRMorelosMNANayaritMOAOaxacaMQUQueretero De ArteagaMQISan Luis PotosiMSISinaloaMSISonoraMTBTabascoMTLTlaxcalaMVCVeracruzMYUYucatanM	DF	Distito Federal	М
GRGuerreroMHLHidalgoMJLJaliscoMMXMexicoMMCMichoacan De OcampoMMRMorelosMNANayaritMOAOaxacaMOAOaxacaMQUQueretero De ArteagaMQRQuintana RooMSISinaloaMSSSonoraMTBTabascoMTLTlaxcalaMVCVeracruzMYUYucatanM	DO	Durango	М
HLHidalgoMJLJaliscoMMXMexicoMMCMichoacan De OcampoMMRMorelosMNANayaritMNLNuevo LeonMOAOaxacaMQUQueretero De ArteagaMQRQuintana RooMSISinaloaMSSOSonoraMTBTabascoMTLTlaxcalaMVCVeracruzMYUYucatanM	GT	Guanajuato	М
JLJaliscoMMXMexicoMMCMichoacan De OcampoMMRMorelosMNANayaritMNLNuevo LeonMOAOaxacaMQUQueretero De ArteagaMQQQuintana RooMSLSan Luis PotosiMSOSonoraMTBTabascoMTLTlaxcalaMVCVeracruzMYUYucatanM	GR	Guerrero	М
MXMexicoMMCMichoacan De OcampoMMRMorelosMNANayaritMNLNuevo LeonMOAOaxacaMQUQueretero De ArteagaMQUQueretero De ArteagaMSLSan Luis PotosiMSSSinaloaMTBTabascoMTLTlaxcalaMYUYucatanM	HL	Hidalgo	М
MCMichoacan De OcampoMMRMorelosMNANayaritMNLNuevo LeonMOAOaxacaMOAOaxacaMQUQueretero De ArteagaMQQQuintana RooMSLSan Luis PotosiMSSSinaloaMTBTabascoMTLTlaxcalaMVCVeracruzMYUYucatanM	JL	Jalisco	М
MRMorelosMNANayaritMNLNuevo LeonMOAOaxacaMOAOaxacaMQUQueretero De ArteagaMQRQuintana RooMSLSan Luis PotosiMSSOSonoraMTBTabascoMTLTlaxcalaMVCVeracruzMYUYucatanM	MX	Mexico	М
NANayaritMNLNuevo LeonMOAOaxacaMPBPueblaMQUQueretero De ArteagaMQRQuintana RooMSLSan Luis PotosiMSSSinaloaMTBTabascoMTATamaulibasMVCVeracruzMYUYucatanM	MC	Michoacan De Ocampo	М
NLNuevo LeonMOAOaxacaMOAOaxacaMPBPueblaMQUQueretero De ArteagaMQRQuintana RooMSLSan Luis PotosiMSISinaloaMSOSonoraMTBTabascoMTLTlaxcalaMVCVeracruzMYUYucatanM	MR	Morelos	М
OAOaxacaMPBPueblaMQUQueretero De ArteagaMQRQuintana RooMSLSan Luis PotosiMSISinaloaMSOSonoraMTBTabascoMTLTlaxcalaMVCVeracruzMYUYucatanM	NA	Nayarit	М
PBPueblaMQUQueretero De ArteagaMQRQuintana RooMSLSan Luis PotosiMSISinaloaMSOSonoraMTBTabascoMTLTlaxcalaMVCVeracruzMYUYucatanM	NL	Nuevo Leon	М
QUQueretero De ArteagaMQRQuintana RooMSLSan Luis PotosiMSISinaloaMSOSonoraMTBTabascoMTLTlaxcalaMVCVeracruzMYUYucatanM	OA	Oaxaca	М
QRQuintana RooMSLSan Luis PotosiMSISinaloaMSOSonoraMTBTabascoMTATamaulibasMTLTlaxcalaMVCVeracruzMYUYucatanM	РВ	Puebla	М
SLSan Luis PotosiMSISinaloaMSOSonoraMTBTabascoMTATamaulibasMTLTlaxcalaMVCVeracruzMYUYucatanM	QU	Queretero De Arteaga	М
SISinaloaMSOSonoraMTBTabascoMTATamaulibasMTLTlaxcalaMVCVeracruzMYUYucatanM	QR	Quintana Roo	М
SOSonoraMTBTabascoMTATamaulibasMTLTlaxcalaMVCVeracruzMYUYucatanM	SL	San Luis Potosi	М
TBTabascoMTATamaulibasMTLTlaxcalaMVCVeracruzMYUYucatanM	SI	Sinaloa	М
TATamaulibasMTLTlaxcalaMVCVeracruzMYUYucatanM	SO	Sonora	М
TLTlaxcalaMVCVeracruzMYUYucatanM	ТВ	Tabasco	М
VCVeracruzMYUYucatanM	ТА	Tamaulibas	М
YU Yucatan M	TL	Tlaxcala	М
	VC	Veracruz	М
ZA Zacatecas M	YU	Yucatan	М
	ZA	Zacatecas	М

State Abbreviation	State Name	Other	
AS	American Samoa	0	
BZ	Belize	0	
CR	Costa Rica	0	
ES	El Salvador	0	
GT	Guatemala	0	
НО	Honduras	0	
NI	Nicaragua	0	
ОТ	Other	0	
PN	Panama	0	
UK	Unknown	0	
(If not listed, State Abbreviation FF may be used for all Foreign Countries)			





SEQUENCE OF EVENTS EXAMPLES



NARRATIVE

V#1, a pickup, was traveling in the right-hand lane of northbound SR7 following V#2, a van. V#2 slowed suddenly. D#1 did not notice V#2 slowing in time and swerved to the right to avoid striking V#2. V#1 struck a tree off the right side of the road. V#1 veered off the tree and proceeded to cross over the center median grass striking V#3 traveling in the right-hand southbound lane injuring the driver of V#1.

After being struck by V#1, V#3 struck the curb on the right-hand side of the road, crossed over the sidewalk, and struck a pedestrian and then a light pole. V#2 did not know the accident had occurred and kept on driving.

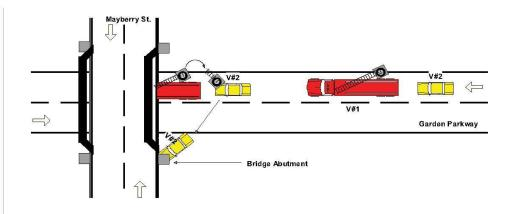
VEHICLE 2 FROM DIAGRAM:

There would be no Sequence of Events recorded for this vehicle as it was a "non-contact" vehicle.

VEHICLE 1 SEQUENCE OF EVENTS (V20): VEHICLE 3 SEQUENCE OF EVENTS (V20):

Ran off Roadway – Right Tree (Standing) Reentering Roadway** Cross Median Motor Vehicle In-Transport Motor Vehicle In-Transport Curb Ran off Roadway – Right** Pedestrian Utility Pole/Light Support

^{**}MMUCC recommends a minimum of four events be recorded on the crash report. For states that record only four, it is recommended that non-harmful events be eliminated first for crashes where more than four events occur in a vehicle's sequence.



NARRATIVE

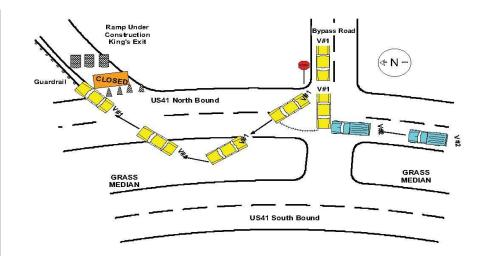
V#1, a fire truck returning from an emergency, was traveling west on Garden Parkway approaching the Mayberry Street underpass when a malfunction in the hydraulic system of its hook and ladder apparatus caused the ladder to raise and swing to the right of the vehicle. When V#1 went under the Mayberry Street overpass the ladder and bucket struck the bottom of the bridge, breaking off the top portion of the ladder. The ladder piece struck the right front quarter panel of V#2, which was following directly behind V#1. V#2 lost control and struck the underpass bridge abutment on the eastbound side of the road.

VEHICLE 1 SEQUENCE OF EVENTS (V20):

Equipment Failure Bridge Overhead Structure Cargo/Equipment Loss or Shift MV In-Transport

VEHICLE 2 SEQUENCE OF EVENTS (V20):

Struck by Falling Shifting Cargo or Anything Set in Motion Cross Centerline Ran off Roadway - Left Bridge Pier/Support



NARRATIVE

D#1 was stopped at the stop sign on the south end of the bypass road around the King's Mine Overpass construction. Upon entering US41 with the intention of crossing over the northbound lanes and then turning to the south, D#1 failed to see V#2 northbound on US41. V#2 struck the front driver's side of V#1 causing it to spin clockwise.

D#1 was either unconscious or disoriented. D#1 apparently had her foot on the accelerator and went approx. 1000 feet to the north in the median and then crossed over northbound US41.

After crossing the northbound lanes, V#1 started up the ramp at the King's Mine Interchange which is currently closed for construction. V#1 went head-on into the guardrail end on the west side of the ramp.

VEHICLE 1 SEQUENCE OF EVENTS (V20):

Motor Vehicle In-Transport Ran off Roadway – Left Reentering Roadway** Ran off Road - Right Guardrail End

VEHICLE 2 SEQUENCE OF EVENTS (V20):

Motor Vehicle In-Transport

^{**}In this example V#1 has more than 4 events in its sequence. If an event was dropped to get to four events, it is recommended that the non-harmful "reentering roadway" be eliminated as leaving the roadway on the left followed by leaving on the right would imply that the vehicle reentered.

1.1 VST FIELD CODES FOR AIRCRAFT

Airplane Engine Description	Jet	Propeller
Single-Engine Jet	1J	1P
Twin-Engine Jet	2J	2P
Tri-Engine Jet	3J	3P
Multi-Engine Jet (4 or more)	MJ	MP
Other Aircraft	Jet	
Blimp	BP	
Helicopter	HP	
Hot Air Balloon	HA	
Sailplane	SA	
Ultra-light (including hang gliders)	UL	

1.2 VST FIELD CODES FOR ALL-TERRAIN VEHICLES, DUNE BUGGIES, GO-CARTS, GOLF CARTS, MOTORIZED RIDE-ON TOYS, AND MOTORIZED WHEELCHAIRS

Style	Code	Comments
Enclosed Body, Removable	EB	
Enclosure		
Enclosed Body, Non-removable	EN	
Enclosure		
Multi-wheeled vehicle	MV	Manufactured for on-or off-road use
Open Body	OP	

1.3 VST FIELD CODES FOR AUTOMOBILES

Style	Code	Comments
Ambulance	AM	
Biohazard	BZ	Decontamination, Haz-Mat (hazardous materials bomb response &
		disposal vehicles)
Coach	CH*	
Convertible	CV	
Coupe	CP*	Use this code when unable to determine if vehicle is a two-door sedan or a two-door hardtop.
Hardtop (1)	HT*	Replace with appropriate sedan code.
Hardtop, 2-door (1)	2T*	
Hardtop, 4-door (1)	4T*	
Hatchback, 2-door	2H*	
Hatchback, 4-door	4H*	
Hatchback/Fastback	HB*	Replace with appropriate sedan code.
Hearse	HR	
Law Enforcement	LV	Police, sheriff, and other vehicles known to the public as "Law
		Enforcement" Vehicles
Limousine	LM	
Retractable Hardtop	RH*	Replace with convertible code.
Roadster	RD*	
Search and Rescue	SQ	
Sedan (2)	SD	Use this code only if the number of doors is unknown or if no other code applies.
Sedan, 2-door, automobile (2)	2D	
Sedan, 4-door, automobile (2)	4D	

Station Wagon	SW
Touring Car	TO*

*Retired codes as of 2002 and are listed for reference only.

(1) A hardtop is a vehicle with a pillar separating the front and rear side windows and with no window frames on the door.

(2) A sedan is a vehicle with a pillar separating the front and rear side windows and with door frames that remain visible when the windows are rolled down. (Also referred to as a pillared hardtop.)

1.4 VST FIELD CODES FOR CONSTRUCTION EQUIPMENT

Style	Code	Comments
Aerial Platform	AE	
Air Compressor	AI	Enter as a part if not permanently mounted.
Asphalt Distributor Backhoe	AD	
Backhoe/Loader	BH BK	
Brush Chipper	BC	
	BG	Also known as a nower cart
Buggy, Concrete Bulldozer	BD	Also known as a power cart.
Construction Signal	CS	Directional signals (arrows), warning lights and electronic message
Construction Signal	CS .	signs
Crane	CR	5.8.0
Drill, Rock	DR	Also known as a drifter drill.
Excavator	EX	Also known as a digger.
Forklift	FL	Also known as a lift truck.
Generator	GE	Enter as a part if not permanently mounted.
Grader	GD	
Hammer	HM	Similar to a pile driver.
Hydraulic Dump	HD	·
Lift Boom	LF	Also known as an orchard or cherry picker
Light Tower	LT	Typically used around or near construction sites and powered by a
-		generator.
Loader	LD	
Log Skidder	LK	Also known as a grappler skidder.
Paver	PV	Also known as a finisher or road surfacer.
Prime Mover	PR	Also known as a road packer.
Roller	RO	Also known as a compactor.
Saw	SZ	Used in cutting asphalt, concrete, or masonry.
Scraper	SC	
Shovel	SH	Also known as a power or stream shovel.
Snow Blower	SO	
Striper	SI	
Sweeper	SS	Also known as a power broom used to clear streets and parking lots.
Tractor, Track-Type	TC	
Tractor, Wheel-type	TF	
Trencher	TH	Also known as a ditcher.
Unlisted Style of	CE	Explain style in the MIS Field
Construction Equipment		
Vacuum Cleaner	VA	Heavy-duty ride-on type; enter as a part if not permanently mounted.
Welder	WE	
Wood Splitter	WS	

Style	Code	Comments
Backhoe	BH	
Backhoe/Loader	ВК	
Brush Chipper	BC	
Bulldozer	BD	
Combine	СО	Also known as a grain harvester.
Corn Picker	CI	
Cotton Picker	СК	
Cotton Stripper	CZ	
Detasseling Equipment	DE	
Fertilizer Spreader	FS	Enter as a part if not permanently mounted.
Field Chopper	FD	Also known as a silage cutter.
Flotation Chassis	FC	Also known as a implement carrier.
Fork Lift	FL	
Generator	GE	Enter as a part if not permanently mounted.
Grader	GD	
Harvester	HV	
Hay Bale Loader	HL	
Hay Baler	НҮ	
Hydraulic Dump	HD	Enter as a part if not permanently mounted.
Lift Boom	LF	Also known as orchard or cherry picker.
Loader	LD	
Log Skidder	LK	
Mower, Riding or Garden Tractor	МО	
Mower-Conditioner	MR	For grass or hay
Potato Digger	DI	
Scraper	SC	
Self-propelled Combine	СО	Also known as a grain harvester.
Sprayer	SY	-
Stump Grinder	SG	Primarily used to remove remainder of trees.
Tractor, Track-type	тс	
Tractor, Wheel-type	TF	
Tree Harvester	ТА	Also known as a feller-buncher.
Trencher	ТН	
Unlisted Style of Farm	MF	Explain style in the MIS Field.
Equipment		
Utility vehicle	UV	Used for farm, garden, & outdoor recreation. flat, convertible, or
		dumb bed. Commonly referred to as: GATOR, MULE, etc.
Welder	WE	Enter as a part if not permanently mounted.
Windrower	WN	
VET FIELD CODEC FOR MOTOR		

1.6 VST FIELD CODES FOR MOTORCYCLES

Style	Code	Comments
Minibike	МК	Any motor-powered cycle with one or more of the following characteristics: less than 10-inch nominal wheel rim size; less than 40- inch wheelbase; a seat height of 25 inches or less measured from the ground to the top of the seat cushion.
Minicycle	MY	A small motor-powered cycle with all capabilities, characteristics, and equipment of a motorcycle, with an engine size of less than 90 cubic centimeters (usually 70 or 75 cc)
Moped	MD	A motor-powered cycle with or without pedals, with a 50 cc piston displacement engine, capable of two brake horsepower, or a speed not exceeding 30 mph.

Motorbike	MB	A motor-powered cycle with or without pedals and a 50 cc cylinder engine capable of 1.5 brake horsepower, but not exceeding 5 brake horsepower.
Motorcycle	МС	A motor-powered cycle, generally powered by a 90 cc or larger engine, having one or two saddles or seats.
Motorscooter	MS	A low, two- or three-wheeled motor-powered cycle, having smaller wheels and less power than a motorcycle, characterized by floor boards and a seat placed so that the operator does not straddle the engine.
Multi-wheel	MV	A three- four- or more wheeled vehicle that was manufactured for on or off-road use.

Comments

1.7 VST FIELD CODES FOR SNOWMOBILES

Style	Codes
Enclosed Body, Non-removable	EN
Enclosure	
Enclosed Body, Removable	EB
Enclosure	
Open Body	OP

1.8 VST FIELD CODES FOR TRAILERS

Style	Codes	Comments
Auto Carrier	AC	
Auto Tow Dolly	TD	Two-wheeled towing equipment.
Auxiliary Dolly	DY	
Biohazard	BZ	Decontamination, Haz-Mat (hazardous materials), bomb response & disposal vehicles.
Boat Trailer	BT	
Bulk Agriculture	BA	Bulk transport of raw vegetables; may have live floor, belt, or tip head.
Cable Reel	CL*	Enter as a part using a Category Field code.
Camping	СТ	Also known as camper or travel trailer.
Converter Gear Trailer	CG	A single-axle unit that converts twin-axle tractor trucks into tri-axle.
Cooking Trailer	SB	Smoker, Bar-B-Que or Rotisserie. Primarily used outdoors.
Dump Trailer	DT	Trailer bed, tilts or raises to release contents.
Flatbed or Platform	FB	
Grain Trailer	GN	
Hopper	HO	
Horse Trailer	HE	
House Trailer	HS	Mobile home.
Law Enforcement	LV	Police, sheriff, and other vehicles known to the public as "Law Enforcement" vehicles.
Livestock Rack	LS	
Lowboy or Lowbed Trailer	LB	
Motorcycle Trailer	MT	
One-Wheel		Use the code most accurately describing the trailer.
Passenger Tram or Trailer	РТ	Use to transport groups of people or patrons (i.e., amusement parks/ large remote parking areas).
Pole Trailer	LP	Also known as logging trailer, used to transport logs and pipes.
Refrigerated Van	RF	Also known as a reefer.
Search and Rescue	SQ	

Semi-trailer	SE
Service Trailer	SR*
Shipping Container	SP*
Snowmobile Trailer	SM
Stake or Rack	ST
Tanker	TN
Tent Trailer	TE
Tow Dolly, Auto	TD
Travel Trailer	СТ
Travel Trailer	TV*
Two-wheel	
Utility Trailer	UT
Van, Van Trailer	VN
Wagon-type Trailer	GA

If code is blank, see comments field. *Retired code – for reference only

1.9 VST FIELD CODES FOR TRUCKS

Style	Code	Comments
3-Door Truck	3D	Some truck makes will have two doors on the driver's side and one on the passenger's side. Other makes will have one door on the driver's side and two doors on the passenger's side.
4-Door	4D	Some truck makes may contain two doors on the driver's side and two doors on the passenger's side of the vehicle, as in pickup trucks and or extended cab pickup trucks.
Ambulance	AM	
Armored Truck	AR	
Beverage Rack	BR	
Biohazard	BZ	Decontamination, Haz-Mat (hazardous materials), bomb response & disposal vehicles.
Bulk Agriculture	BA	Bulk transport of raw vegetables; may have live floor, belt, or tip head.
Bus	BU	
Camper (Truck Mount)	TM*	Enter as a part using a Category Field code.
Carry-all	LL	Rugged trail, pleasure, and sport utility vehicles.
Chassis and Cab (Utility Truck)	СВ	Truck with design that provides for a separation between the driver and load area is considered as having a cab.
Concrete or Transit Mixer	CM	
Dump Truck	DP	
Fire Truck	FT	
Flatbed or Platform	FB	
Trailer		
Flatrack Truck	FR	
Garbage or Refuse	GG	
Truck		
Glass Rack	GR	
Grain Truck	GN	
Hopper (Bottom Dump)	НО	
Law Enforcement	LV	Police, sheriff, and other vehicles known to the public as "Law Enforcement" vehicles.
Lift Boom	LF	Also known as an orchard or cherry picker.
Livestock Rack	LS	
Log	LG	Used to transport logs, poles, or pipe; may be self-loading or may have a grappling arm or jammer.
Lunch Wagon	LW	
Motorized Home	MH	

Use only when the specific body style of the Semi-trailer is unknown. Use the code most accurately describing the trailer. Enter as a part using a Category Field Code.

Two-wheeled towing equipment.

See Camping trailer. Use the code most accurately describing the trailer.

Includes open or closed top box trailers. Also known as gondola, cart, container, or box trailer.

Pallet Pickup Pickup with mounted	PL PK PM
Camper	
Refrigerated Van	RF
Search and Rescue	SQ
Stake or Rack	ST
Tanker	ΤN
Tow Truck/Wrecker	TT
Tractor Truck, Diesel	DS
Tractor Truck, Gasoline	TR
Van	VN
Van Camper	VC
Vanette	VT
Well Driller	WD

Enter the camper as a part.

Truck with design that does not provide for a separation between the driver and load area is considered to be a van. This includes minivan, panel van, and step van.

Appendix NCIC VEHICLE COLOR (VCO) FIELD CODES

Color	<u>Code</u>
Aluminum	SIL
Amethyst (purple)	AME
Beige	BGE
Black	BLK
Blue	BLU
Blue, Dark	DBL
Blue, Light	LBL
Bronze	BRZ
Brown	BRO
Burgundy (purple)	MAR
Camouflage	CAM
Chrome	СОМ
Copper	CPR
Cream	CRM
Gold	GLD
Gray	GRY
Green	GRN
Green, Dark	DGR
Green, Light	LGR
Ivory	CRM
Lavender (purple)	LAV
Maroon	MAR
Mauve (purple)	MVE
Multicolored	MUL/COL
Orange	ONG
Pink	PNK
Purple	PLE
Red	RED
Silver	SIL
Stainless Steel	COM
Tan	TAN
Taupe (brown)	TPE
Teal (green)	TEA
Turquoise (blue)	TRQ
White	WHI
Yellow	YEL
	166

When the vehicle is one color, the appropriate three-character code describing that color should be entered, for example, VCO/RED.

When describing a vehicle of two colors, colors should be listed from top to bottom or front to rear, for example, VCO/WHI/BLU.

When describing a vehicle of more than two colors, the multicolored code should be entered and the actual colors should be listed in the MIS Field, for example, VCO/MUL/COL and MIS/VCO/RED/WHI/BLU, MIS/VCO/RAINBOW COLORS, or MIS/VCO/SEASHORE SCENE.

<u>Terms</u>

Air Bag Deployed: Deployment status of an air bag relative to position of the occupant.

Alcohol: The percent of alcohol concentration.

<u>Alcohol/Drug Involvement</u>: Investigating police officer's assessment of whether alcohol or drug use was suspected or demonstrated to be present by test for any vehicle driver or non-motorist in the crash.

<u>Alcohol/Drug Suspected</u>: Investigating police officer's assessment of whether alcohol or drugs were used by the vehicle driver or non-motorist.

<u>Angle (Manner of Impact</u>): A crash where two vehicles impact at an angle. For example, the left front of one vehicle impacts the side of another vehicle.

Animal: Creatures which have the capacity for movement and motor response to stimulation but are not human beings.

Approaching or Leaving Vehicle: Physical movement in the direction of or in the direction away from the vehicle.

<u>At Intersection But No Crosswalk</u>: At an area which contains a crossing or connection of two or more roadways not classified as a driveway access but without the street crossing distinctly indicated for pedestrian crossing by lines or other rmarkings on the surface of the roadway.

<u>Authorized Emergency Vehicles</u>: Vehicles of the fire department (fire patrol), police vehicles, and such ambulances and emergency vehicles of municipal departments, public service corporations operated by private corporations, the Department of Environmental Protection, the Department of Health, and the Department of Transportation as are designated or authorized by their respective department or the chief of police of an incorporated city or any sheriff of any of the various counties.

<u>Auto Transporter</u>: A single-unit truck, truck/trailer, or tractor/semi-trailer having a cargo body specifically designed to transport other motor vehicles.

Backing: A start from a parked or stopped position in the direction of the rear of the vehicle.

<u>Barrier</u>: A device which provides a physical limitation through which a vehicle would not normally pass and is designed to contain or redirect an errant vehicle.

Bicycle: Every vehicle propelled solely by human power, and every motorized bicycle propelled by a combination of human power and an electric helper motor capable of propelling the vehicle at a speed of not more than 20 miles per hour on level ground upon which any person may ride, having two tandem wheels, and including any device generally recognized as a bicycle though equipped with two front or two rear wheels. The term does not include such a vehicle with a seat height of no more than 25 inches from the ground when the seat is adjusted to its highest position or a scooter or similar device. No person under the age of 16 may operate or ride upon a motorized bicycle.

Bicycle Path: Any road, path, or way that is open to bicycle travel, which road, path, or way is physically separated from

motorized vehicular traffic by an open space or by a barrier and is located either within the highway right-of-way or within an independent right-of-way.

Bridge: A structure, including supports, carrying a roadway, railroad, etc. over an obstruction such as water, a railway, or another roadway, having an opening of 20 feet or more measured along the center of the structure.

Bridge Overhead Structure: Any part of a bridge that is over the reference or subject roadway. In crash reporting, this typically refers to the beams or other structural elements supporting a bridge deck.

<u>Bridge Pier or Abutment</u>: A bridge pier is a support for a bridge structure other than at the ends. A bridge abutment is the end support for a bridge.

Bridge Rail: A barrier attached to a bridge deck or a bridge parapet to restrain vehicles, pedestrians or other users.

<u>Bus</u>: Any motor vehicle designed for carrying more than 10 passengers and used for the transportation of persons and any motor vehicle, other than a taxicab, designed and used for the transportation of persons for compensation.

Business District: The territory contiguous to, and including, a highway when 50 percent or more of the frontage thereon, for a distance of 300 feet or more, is occupied by buildings in use for business.

<u>Cargo Body Type</u>: Coded for buses and trucks over 10,000 pounds GVWR.

<u>Cargo/Loss or Shift</u>: The release of the goods being transported from the cargo compartment of the truck, or the change in the position of the goods within the cargo compartment.

<u>Cargo Released</u>: The goods being transported by truck spilled out of the vehicle cargo compartment.

<u>Cargo Tank</u>: A single-unit truck, truck/trailer, or tractor/semi-trailer having a cargo body designed to transport either dry bulk (fly ash, etc.), liquid bulk (gasoline, milk, etc.), or gas bulk (propane, etc.).

<u>Carrier Identification Number</u>: A unique number, found on the power unit, and assigned by the U.S. Department of Transportation, Interstate Commerce Commission, or by the state to a motor carrier.

<u>Carrier Name</u>: The name of an individual, partnership, or corporation responsible for the transportation of persons or property.

<u>Carrier Name Source</u>: Where the name of the motor carrier was noted, be it the power unit of the truck, the trailer, the shipping papers, or other documents.

Carrier Street Address: The street address of the carrier.

<u>Changing Lanes</u>: A vehicle shift from one traffic lane to another traffic lane moving in the same direction.

<u>Child Safety Seat Used</u>: Child passenger was seated in a child safety seat. This does not imply correct use or placement of the child safety seat.

<u>Cited</u>: Receipt of a motor vehicle citation for actions as a result of a motor vehicle crash.

<u>Clear</u>: Free from clouds, fog, and smoke.

<u>Cloudy</u>: Overcast with clouds. (Cloud- a visible mass of particles of water or ice in the form of fog, mist, or haze suspended usually at a considerable height in the air.)

<u>Collision</u>: A vehicle crash in which the first harmful event is a collision of a vehicle in transport with another vehicle, other property, animal or pedestrian.

<u>Collision With Fixed Object</u>: A collision crash in which the first harmful event is the striking of a fixed object by a vehicle in transport.

<u>Collision With Object Not Fixed</u>: A collision crash in which the first harmful event is the striking by a vehicle in transport of an object that is not fixed.

<u>Commercial Motor Vehicle</u>: Any self-propelled or towed vehicle used on the public highways in commerce to transport passengers or cargo, if such vehicle:

- a) Has a gross vehicle weight rating of 10,000 pounds or more;
- b) Is designed to transport more than 15 passengers, including the driver; or
- c) Is used in the transportation of materials found to be hazardous for the purposes of the Hazardous Materials Transportation Act, as amended (49 U.S.C. ss. 1801 et seq.).

<u>Concrete Mixer</u>: A single-unit truck with a body specifically designed to mix or agitate concrete.

Construction Zone: See Work Zone.

Contributing Circumstances, Driver: The actions of the driver which may have contributed to the crash.

Contributing Circumstances, Environment: Apparent environmental conditions which contributed to the crash.

<u>Contributing Circumstances, Non-Motorist</u>: The actions of the non-motorist which may have contributed to the crash.

Contributing Circumstances, Road: Apparent condition of the road which contributed to the crash.

Crash City/Place: The city/place in which the crash occurred.

<u>Crash County</u>: The County in which the crash occurred.

<u>Crash Date and Time</u>: The date (year, month, and day) and time (hour and minute) at which the crash occurred.

<u>Crash Roadway Location</u>: Exact location on the roadway indicating where the crash occurred.

<u>Crash Severity</u>: The severity of a crash based on the most severe injury to any person in the crash.

<u>Crossover</u>: Area in the median of a divided roadway where vehicles are permitted to travel across the opposing lanes of traffic or do a U-turn.

<u>**Crosswalk</u>**: (a) That part of a roadway at an intersection included within the connections of the lateral lines of the sidewalks on opposite sides of the highway, measured from the curbs or, in the absence of curbs, from the edges of the traversable roadway. (b) Any portion of a roadway at an intersection or elsewhere distinctly indicated for pedestrian crossing by lines or other markings on the surface.</u>

<u>Culvert</u>: An enclosed structure providing free passage of water under a roadway with a clear opening of 20 feet or less measured along the center of the roadway.

<u>Curb</u>: A raised edge or border to a roadway. Curbs may be constructed of concrete, asphalt or wood and typically have a face height of less than 9 inches.

Dark- Lighted Roadway: It is dark, but the roadway is lighted by lights designed and installed to illuminate the roadway.

Dark- Road Not Lighted: It is dark and the roadway is not lighted by the lights designed and installed to illuminate the roadway.

Dark- Unknown Roadway Lighting: It is dark and it is unknown if the roadway was lighted by lights designed and installed to illuminate the roadway.

Dart Out: Pedestrian enters street quickly and is struck by or walks or runs into a moving vehicle.

Date and Time Crash Reported to Police Agency: The date and time at which the call was placed notifying the police agency about the crash.

Date of Birth: Year, month, and day of birth of person involved in the crash.

Dawn: The first appearance of light in the morning.

Daylight: The light of day.

Daytime: The period from a half hour before sunrise to a half hour after sunset. Nighttime means at any other hour.

Debris: The remains of something broken or destroyed.

Deployed Air Bag - Driver: Driver air bag out of its cover and protruding into driver compartment. Bag is fully or partially deflated or inflated.

Deployed Air Bag - Front Seat Passenger: Front seat passenger air bag out of its cover and protruding into front seat passenger compartment. Bag is fully deflated or inflated.

Deployed Air Bag - Side: Air bag on side of vehicle is out of its cover and protruding into driver compartment. Bag is fully or partially deflated or inflated.

Deployment of Air Bag: Air bag out of its cover and protruding into occupant compartment. Bag is fully or partially deflated or inflated.

Deployment of Air Bag Unknown: Not known if air bag is out of its cover and protruding into occupant compartment.

Department: The Department of Highway Safety and Motor Vehicles as defined in s. 20.24. Any reference herein to Department of Transportation shall be construed as referring to the Department of Transportation, defined in s. 20.23, or the appropriate division thereof.

Direction of Travel Before Crash: The direction of a vehicle's normal, general travel on the roadway before the crash. Notice that this is not a compass direction but a direction consistent with the designated direction of the road. For example, the direction of a state designated north-south highway must be either northbound or southbound even though a vehicle may have been traveling due east as a result of a short segment of the highway having an east-west orientation.

Disabling Damage: damage that precludes departure of a motor vehicle from the scene of the accident in its usual manner in daylight after simple repairs

- *Inclusions*: damage to a motor vehicle that could have been driven, but would have been further damaged if so driven.
- Exclusions:
 - . Damage that can be remedied temporarily at the scene of the accident without special tools or parts
 - . Tire disablement without other damage even if no spare tire is available
 - . Headlamp or taillight damage
 - . Damage to turn signals, horn, or windshield wipers that makes them inoperative

Disregarded Traffic Signs, Signals, Road Markings: Driver failed to comply with the instructions directed by traffic signs, signals, or road markings.

<u>Ditch</u>: Channel dug into the ground.

Downhill Runaway: A motor vehicle that is moving down a hill without the ability to stop.

Driver: Any person who drives or is in actual physical control of a vehicle on a highway or who is exercising control of a vehicle or steering a vehicle being towed by a motor vehicle.

Driver Condition: The condition of the driver which may have contributed to the crash.

Driver Distracted: Determination that occupant who is in actual physical control of a vehicle had his/her attention diverted from driving.

Driver License Class: The type of commercial or noncommercial vehicle that a licensed driver has been examined on and/or approved to operate.

Driver License Number: A unique number assigned by the authorizing agent issuing a driver license to the individual.

Driver License Restrictions: restrictions assigned to an individual's driver license by the license examiner.

Driver License State/Province: The geographic or political entity issuing a driver license.

Driver License Status: The current status of an individual's driver license.

Driver Name: The full name of the individual driver.

Driveway: A roadway providing access to property adjacent to a trafficway.

Driveway Access Crosswalk: Crosswalk on roadway providing access to property adjacent to a trafficway.

Driving Too Fast For Conditions: Traveling at a speed that was unsafe for the road, weather, traffic or other environmental condition at the time.

Drugs: Indication of the presence of drugs through drug testing.

Dry: Free from water or liquid.

Dump Truck: A truck which can be tilted or otherwise manipulated to discharge its load by gravity.

Dusk: The darker part of twilight at night.

<u>Ejection</u>: The location of each occupant's body as being completely or partially thrown from the vehicle as a result of a crash.

<u>Electric Personal Assistive Mobility Device</u>: Any self-balancing, two-non tandem-wheeled device, designed to transport only one person, with an electric propulsion system with average power of 750 watts (1 horsepower), the maximum speed of which, on a paved level surface when powered solely by such a propulsion system while being ridden by an operator who weighs 170 pounds, is less than 20 miles per hour. Electric personal assistive mobility devices are not vehicles as defined in this section.

Embankment: A structure of soil or rock above the original ground upon which a structure is constructed.

Emergency Use: Indicates vehicles, such as military, police, ambulance, fire, etc., which are on an emergency response. Emergency refers to a vehicle that is traveling with physical emergency signals in use, siren sounding, etc.

<u>Entering or Crossing Specified Location</u>: Non-occupant went into or crossed over a specific identified area that either was or was not part of the trafficway or roadway.

Entering Traffic Lane: Physical presence in trafficway.

Exceeded Authorized Speed Limit: Driver was operating vehicle faster than posted speed limit at time of crash.

Failure to Keep in Proper Lane or Running off Road: Driver did not maintain position in appropriate travel lane or moved off that part of a trafficway which includes both the roadway and any shoulder alongside the roadway.

Failure to Obey Traffic Signs, Signals, or Officer: Non-motorist did not comply with the instructions directed by traffic signs, signals, or a police officer at the scene.

Failed to Yield Right of Way: Driver did not give way to another vehicle or non-occupant as required.

Farm Tractor: Any motor vehicle designed and used primarily as a farm implement for drawing plows, mowing machines, and other implements of husbandry.

Fatal Injury: any injury that results in death within a 30 day period after the crash occurred.

Fire/Explosion: Fire/explosion which was the cause or product of the crash.

<u>First Event</u>: Occurrence which was the first thing that happened to the vehicle, relevant to the crash.

<u>First Harmful Event</u>: The injury or damage producing event which characterizes the crash type and identifies the nature of the first harmful event.

<u>Flatbed</u>: A single-unit truck, truck/trailer, or tractor/semi-trailer whose body is without sides or roof, with or without readily removable stakes which may be tied together with chains, slats, or panels.

Fog, Smog, Smoke: Fog (a vapor condensed to fine particles of water suspended in the lower atmosphere that differs from a cloud inly in being nearer the ground), Smog (a fog made heavier and darker by smoke and chemical fumes), Smoke (the suspension of solid particles of combustion in the atmosphere).

Followed Too Closely: Driver was positioned too near another vehicle or non-occupant to permit safe response to any change in movement or behavior of the other vehicle or non-occupant.

Front Seat- Left Side: Driver seat for motor vehicle or motorcycle.

Front Seat- Right Side: Passenger seat to right of driver and next to the door.

Front Seat- Middle: Passenger seat between driver and right seat passenger.

Functional Damage: Damage which is not disabling, but affects operation of the vehicle or its parts.

Glare: A harsh uncomfortably bright light.

<u>Golf Cart</u>: A motor vehicle designed and manufactured for operation on a golf course for sporting or recreational purposes.

<u>Grade</u>: The inclination of a roadway, expressed in the rate of rise or fall in feet per 100 feet of horizontal distance.

Grain/Chips/Gravel Truck: Truck with closed sides and bottom to carry grain, chips, gravel, etc.

<u>Gross Vehicle Weight Rating of Power Unit</u>: A gross vehicle weight rating (GVWR) is a value specified by the manufacturer for the power unit of a motor vehicle.

<u>Hazardous Material</u>: Any substance or material which has been determined by the secretary of the United States Department of Transportation to be capable of imposing an unreasonable risk to health, safety and property when transported in commerce and which has been so designed under regulations of the US DOT. This term includes hazardous waste and is defined in s.403.703 (21).

<u>Hazardous Materials Placard (Cargo Only)</u>: A diamond shaped sign that must be affixed to any motor vehicle that carries hazardous materials. Usually contains a four digit number in the middle of the placard and a one digit number at the bottom that indicate the hazardous class and the specific material being carried.

<u>Hazardous Materials Released Involvement (Cargo Only)</u>: Indication whether hazardous materials were released from the cargo compartment.

Head-On -Manner of Impact: A crash where the front end of two vehicles impact.

Helmet Used: Safety helmet was worn by non-motorist or driver.

<u>Highway, Street or Road</u>: A general term denoting a public was for purpose of vehicular travel, including the entire area within the right-of-way.

<u>Highway Traffic Sign Post</u>: A pole, post, or structure constructed to support a highway sign intended to guide, regulate, or inform highway users.

Holes: An opening in the road.

Impact Attenuator/Crash Cushion: A barrier at a spot location, less than 25 feet, designed to prevent an errant vehicle from impacting a fixed object hazard by gradually decelerating the vehicle to a safe stop or by redirecting the vehicle away from the hazard.

Improper Action: Action contrary to motor vehicle rules.

Improper Crossing: Crossing a trafficway against the rules.

In Roadway: Physically located in that part of trafficway designed, improved, and ordinarily used for motor vehicle travel.

Intersection: (a) The area embraced within the prolongation or connection of the lateral curblines; or, if none, then the lateral boundary lines of the roadways of two highways which join one another at, or approximately at, right angles; or the area within which vehicles traveling upon different highways joining at any other angle may come in conflict. (b) Where a highway includes two roadways 30 feet or more apart, then every crossing of each roadway of such divided highway by an intersecting highway shall be regarded as a separate intersection. In the event such intersecting highway also includes two roadways 30 feet or more apart, then every crossing of such highways shall be regarded as a separate intersection.

Injury Description: Type of injury.

Intersection Type: The type of intersection at which two or more roadways intersect at the same level.

Jackknife: An event involving a truck pulling a semi-trailer or semi-trailers and trailers where the trailing unit(s) and the pulling vehicle rotate with respect to each other.

Lane: A strip of roadway used for a single line of vehicles.

Lane Line: A pavement marking used to separate traffic traveling in the same direction. Lane lines are normally 4 to 6 inches wide.

Laned Highway: A highway the roadway of which is divided into two or more clearly marked lanes for vehicular traffic.

Lap Belt Only Used: Use of or presence of only a lap safety belt either because vehicle is equipped only with lap belt or because shoulder belt is not in use.

Light Truck With Only Four Tires: Trucks (van, mini-van, panel, pickup, sport utility) of 10,000 pounds gross vehicle weight rating or less.

Lighting: Non-motorist use of lights on his/her person or on a vehicle not in transport or transport vehicles other than motor vehicle as safety equipment.

<u>Limited Access Facility</u>: A street or highway especially designed for through traffic and over, from, or to which owners or occupants of abutting land or other persons have no right or easement, or only a limited right or easement, of access, light, air, or view by reason of the fact that their property abuts upon such limited access facility or for any other reason. Such highways or streets may be parkways from which trucks, buses, and other commercial vehicles are excluded; or they may be freeways open to use by all customary forms of street and highway traffic.

Logbook: A document carried in the truck cab or bus in which commercial motor vehicle drivers must enter their record of duty status for each 24 hour period using methods proscribed by the US DOT.

Lying/Illegally in Roadway: Person physically located in that part of trafficway designed, improved, and ordinarily used for motor vehicle travel.

Made Improper Turn: Driver turned vehicle incorrectly or not suitably to the circumstances.

Maintenance Zone: See Work Zone

<u>Marked Crosswalk at Intersection</u>: That portion of the roadway at the intersection that is distinctly indicated for pedestrian crossing by lines or other markings on the surface of the roadway.

Median: The portion of a divided highway separating the traveled way for traffic in opposing directions.

Moped: Any vehicle with or without pedals having a seat or saddle for the use of the rider and designed to travel on not more than three wheels; with a motor rated not in excess of 2 brake horsepower and not capable of propelling the vehicle at a speed greater than 30 miles per hour on level ground; and with a power-drive system that functions directly or automatically without clutching or shifting gears by the operator after the drive system is engaged. If an internal combustion engine is use, the displacement may not exceed 50 cubic centimeters.

<u>Most Harmful Event For This Vehicle</u>: Event which produced the most severe injury or greatest property damage for this vehicle.

Motor Home: A van where a frame-mounted recreational unit is added behind the driver or cab area or mounted on a bus/truck chassis.

Motor Vehicle: Any self-propelled vehicle not operated upon rails* or guide way, but not including any bicycle, motorized scooter or electric personal assistive mobility device.

* As a train is operated on rails, for the purposes of a crash report, it is not a motor vehicle.

<u>Motor Vehicle in Transport</u>: Motor vehicle (any motorized, mechanically or electrically powered, road vehicle not operated on rails), In Transport (means in motion or on a roadway. Inclusions: motor vehicle in traffic on a highway, driverless motor vehicle in motion, motionless motor vehicle abandoned on a roadway, disabled motor vehicle on roadway, etc.

Motorcycle: Any motor vehicle having a seat or saddle for the use of the rider, designed to travel on not more than three wheels in contact with the ground, but excluding a tractor or a moped.

Motorist: Any occupant of a motor vehicle in transport.

<u>Motorized Scooter</u>: Any vehicle not having a seat or saddle for the use of the rider, designed to travel on not more than three wheels, and not capable of propelling the vehicle at a speed greater than 30 miles per hour on level ground.

No Access Control: Includes all sections that do not meet the criteria for full or partial access control.

No Improper Driving: Driver operated vehicle in an apparently correct manner.

Non-Fatal Injury: Bodily harm to a person.

Non-Highway Work: Work on the roadside but not related to the roadway. For example, workers mowing the roadside, utility workers working on utility poles adjacent to roadway.

Non-Intersection Crosswalk: A portion of the roadway, not at an intersection, that is distinctly indicated for pedestrian crossing by lines or other markings on the surface of the roadway.

Non-Motorist: Any person other than an occupant of a motor vehicle in transport. This includes pedestrians, occupants of other motor vehicles not in transport and occupants of transport vehicles other than motor vehicles.

Non-Motorist Action: The actions of the non-motorist prior to the crash.

Non-Motorist Location Prior to Impact: The non-motorist's location with respect to the roadway prior to impact.

Non-Motorist Safety Equipment: The safety equipment(s) used by the non-motorist, including retro-reflective clothing, lighting, protective pads, helmet, etc.

Nonpublic Sector Bus: Any bus which is used for the transportation of persons for compensation and which is not owned, leased, operated, or controlled by a municipal, county, or state government or a governmentally owned or managed nonprofit corporation.

Obstruction in Roadway: A blockage in the roadway.

Occupant Protection System Use: The restraint equipment in use by occupant at the time of the crash, or the helmet use by a motorcyclist.

<u>Off Ramp</u>: An auxiliary roadway used for leaving through-traffic lanes.

On Ramp: An auxiliary roadway used for entering through-traffic lanes.

<u>Official Traffic Control Devices</u>: All signs, signals, markings, and devices, not inconsistent with this chapter, placed or erected by authority of a public body or official having jurisdiction for the purpose of regulating, warning, or guiding traffic.

<u>Official Traffic Control Signal</u>: Any device, whether manually, electrically, or mechanically operated, by which traffic is alternately directed to stop and permitted to proceed.

Operating Defective Equipment (Driver): Vehicle in transport or any part or component of vehicle in transport is deficient, faulty, incomplete or incapacitated.

Operator: Any person who is in actual physical control of a motor vehicle upon the highway, or who is exercising control over or steering a vehicle being towed by a motor vehicle.

Operating Vehicle in Erratic, Reckless, Careless, Negligent or Aggressive Manner: Operating the vehicle without regard to the safety of occupants, non-occupants or property.

<u>Other Non-Fixed Object- Collision With</u>: A collision with an object other than a motor vehicle in transit, a pedestrian, another road vehicle in transit, a parked motor vehicle, a railway vehicle, a pedalcycle, an animal, or a fixed object.

<u>Overcorrecting/Over steering</u>: Wide swing of vehicle to right or left because of sliding, etc. or to compensate for obstacle in roadway.

Overhead Sign Support: A pole, post, or structure constructed to support a sign which is over a roadway.

Overtaking/Passing: A vehicle that moves from behind a vehicle to in front of the same vehicle.

Overturn/Rollover: A vehicle that has overturned at least 90 degrees to its side.

<u>**Owner</u>**: A person who holds the legal title of a vehicle, or, in the event a vehicle is the subject of an agreement for the conditional sale or lease thereof with the right of purchase upon performance of the conditions stated in the agreement and with an immediate right of possession vested in the conditional vendee or lessee, or in the event a mortgagor of a vehicle is entitled to possession, then such conditional vendee, or lessee, or mortgagor shall be deemed the owner, for the purposes of this chapter.</u>

Park or Parking: The standing of a vehicle, whether occupied or not, otherwise than temporarily for the purpose of and while actually engaged in loading or unloading merchandise or passengers as may be permitted by law under this chapter.

Parked Motor Vehicle: A motor vehicle not in transport.

Partially Ejected: The location of an occupant's body not completely thrown from the vehicle as a result of a crash.

Passenger: Occupant of vehicle other than the driver of the vehicle.

Pavement Markings: Markings set into the surface of, applied upon, or attached to the pavement for the purpose of regulating, warning, or guiding traffic. Markings are typically paint or plastic but may be devices of various materials.

Pedalcyclist: Any occupant of a pedalcycle (bicycle, tricycle, unicycle, pedal car).

Pedestrian: Any person afoot.

Person: Any natural person, firm, co=partnership, association or corporation.

Physical Impairment: A condition that results in some decrease in a physical ability.

Physical Obstruction- Contributing Circumstances: An object which blocked sight ad contributed to the crash. (For example, bush, tree, etc.)

<u>Placard Number</u>: A number included on the hazardous material placard displayed on trucks that are carrying hazardous materials. Many placards have two numbers, a four-digit number in the middle, and a one digit number at the bottom.

Playing or Working on Vehicle: Non-motorist touching vehicle.

Point of Impact: The portion of the vehicle that impacted first in the crash.

<u>Pole Trailer</u>: Any vehicle without motive power designed to be drawn by another vehicle and attached to the towing vehicle by means of a reach or pole, or by being boomed or otherwise secured to the towing vehicle, and ordinarily used for transporting long or irregularly shaped loads such as poles, pipes, or structural members capable, generally, of sustaining themselves as beams between the supporting connections.

Police Officer: Any officer authorized to direct or regulate traffic or make arrests for violations of traffic regulations, including Florida Highway Patrol officers, sheriffs, deputy sheriffs, and municipal police officers.

Private Road or Driveway: Except as otherwise provided in paragraph (53)(b), any privately owned way or place used for vehicular travel by the owner and those having express or implied permission from the owner, but not by other persons.

Property Damage Only: Crash in which at least one vehicle is damaged but no occupants or non-motorists are injured.

<u>Railroad Sign or Signal</u>: Any sign, signal, or device erected by authority of a public body or official, or by a railroad, and intended to give notice of the presence of railroad tracks or the approach of a railroad train.

<u>Railway Crossing Device</u>: Any sign, signal, or gate which warns of on-coming trains or train tracks crossing the roadway.

<u>Railway Grade Crossing</u>: An intersection between a roadway and train tracks which cross each other at the same level (grade).

<u>Railway Vehicle</u>: Any land vehicle (e.g., train, engine) that is (1) designed primarily for, or in use for, moving persons or property from one place to another on rails and (2) not in use on a land way other than a railway.

<u>Railway Vehicle- Collision With</u>: A collision crash in which the first harmful event is the collision of a road vehicle in transport and railway vehicle (e.g., train, engine).

<u>Raised Pavement Marker</u>: An individual unit marker, reflectorized or non-reflectorized, generally less than one-inch in height, attached to and extending above the normal pavement surface for the purpose of regulating, warning, or guiding traffic.

<u>Ran Off Road</u>: Failure of the driver to keep the vehicle within the roadway traffic lanes.

<u>Rear-End – Manner of Impact</u>: A crash where the front of one vehicle impacts the back of another vehicle.

<u>Relation to Roadway</u>: The location of the first harmful event as it related to its position within or outside the trafficway.

<u>Residence District</u>: The territory contiguous to, and including, a highway, not comprising a business district, when the property on such highway, for a distance of 300 feet or more, is, in the main, improved with residences or residences and buildings in use for business.

Riding on Vehicle Exterior: Person outside of vehicle (on hood, running board, trunk, non-trailing unit, etc.) while riding.

<u>**Right-of-Way</u>**: The right of one vehicle or pedestrian to proceed in a lawful manner in preference to another vehicle or pedestrian approaching under such circumstances of direction, speed, and proximity as to give rise to danger of collision unless one grants precedence to the other.</u>

<u>Road Tractor</u>: Any motor vehicle designed and used for drawing other vehicles and not so constructed as to carry any load thereon, either independently or as any part of the weight of a vehicle or load so drawn.

Road Surface Condition: The roadway surface condition at the time and place of a crash.

Road Under Construction/Maintenance: Roadway being constructed or resurfaced.

<u>Roadside</u>: The outermost part of the trafficway from the property line to other boundary in to the edge of the first road.

<u>Roadway:</u> That portion of a highway improved, designed, or ordinarily used for vehicular travel, exclusive of the berm or shoulder. In the event a highway includes two or more separate roadways, the term 'roadway' as used herein refers to any such roadway separately, but not to all such roadways collectively.

Roadway- Crash On: (1) a collision crash in which the initial point of contact between colliding units in the first harmful

event is within a roadway or (2) a non-collision crash in which the road vehicle involved was partly or entirely on the roadway at the time of the first harmful event.

<u>Roadway Lighting</u>: The type of roadway illumination on the roadway.

Roadway Surface Condition: The roadway surface conditions at the time and place of a crash.

Rut: Track worn by wheel or by habitual passage in the road.

<u>Saddle Mount</u>: An arrangement whereby the front wheels of one vehicle rest in a second position upon another vehicle. All of the wheels of the towing vehicle are upon the ground and only the rear wheels of the towed vehicle rest upon the ground.

<u>Safety Zone</u>: The area or space officially set apart within a roadway for the exclusive use of pedestrians and protected or so marked by adequate signs or authorized pavement markings as to be plainly visible at all times while set apart as a safety zone.

<u>Sand, Mud, Dirt, Oil, Gravel</u>: Sand (loose granular material resulting from the disintegration of rock on the road), Mud (slimy sticky mixture of soil and water on the road), Dirt (loosed or packed soil on the road), Oil (substance that is liquid and soluble in ether but not in water), Gravel (loose rounded fragments of rock on the road).

<u>School Bus</u>: Any motor vehicle that complies with the color and identification requirements of chapter 1006 and is used to transport children to or from public or private school or in connection with school activities, but not including buses operated by common carriers in urban transportation of school children. The term 'school' includes all pre-elementary, elementary, secondary, and postsecondary schools.

<u>School Zone Signs</u>: Signs which change the speed limit on road adjacent to schools on school days, signs which give advance warning of school and signs which warn of children crossing the road.

Seating Position: Location of occupant in, on, or outside of the motor vehicle prior to the impact of a crash.

Second Event: Occurrence which was the second thing that happened to the vehicle in question that was relevant to the crash.

<u>Semitrailer</u>: Any vehicle with or without power, other than a pole trailer, designed for carrying persons or property and for being drawn by a motor vehicle and so constructed that some part of its weight and that of its load rests upon, or is carried by, another vehicle.

<u>Separation of Units</u>: When the truck or truck tractor becomes separated from the semi-trailer and/or trailer(s) they are pulling.

Sequence of Events: The events in sequence for this vehicle.

<u>Shipping Papers</u>: The documents carried in the cab of the truck or truck tractor that indicates the cargo being carried and other motor carrier responsible for the movement of the cargo.

<u>Shoulder</u>: That part of a trafficway contiguous with the roadway for emergency use, for accommodation of stopped road vehicles, and for lateral support of the roadway structure.

<u>Shoulder and Lap Belt Used</u>: In a two part occupant restraint system, only the shoulder belt portion is connected to a buckle.

Shoulders Low, Soft, or High: A shoulder with a different height than that of the roadway.

<u>Sideswipe, Same Direction- Manner of Impact</u>: A crash where two vehicles traveling the same direction and impact on the side.

<u>Sideswipe, Opposite Direction- Manner of Impact</u>: A crash where two vehicles traveling the opposite direction and impact on the side.

<u>Sidewalk</u>: That portion of a street between the curb line, or the lateral line, of a roadway and the adjacent property lines, intended for use by pedestrians.

<u>Single-Unit Truck (2 Axle, 6 Tire)</u>: A power unit that includes a permanently mounted cargo body (also called a straight truck) that has only two axles and at least six tires on the ground.

<u>Single-Unit Truck (3-or-More Axles)</u>: A power unit that includes a permanently mounted cargo body (also called a straight truck) that has three or more axles.

<u>Slope</u>: The change in the elevation of an element of the roadway per unit of horizontal length may be expressed as a percent or a ratio.

Special Mobile Equipment: Any vehicle not designed or used primarily for the transportation of persons or property and only incidentally operated or moved over a highway, including, but not limited to, ditch digging apparatus, well-boring apparatus, and road construction and maintenance machinery, such as asphalt spreaders, bituminous mixers, bucket loaders, tractors other than truck tractors, ditchers, leveling graders, finishing machines, motor graders, road rollers, scarifiers, earthmoving carryalls and scrapers, power shovels and draglines, and self-propelled cranes and earthmoving equipment. The term does not include house trailers, dump trucks, truck-mounted transit mixers, cranes or shovels, or other vehicles designed for the transportation of persons or property to which machinery has been attached.

<u>Stand or Standing</u>: The halting of a vehicle, whether occupied or not, otherwise than temporarily, for the purpose of, and while actually engaged in, receiving or discharging passengers, as may be permitted by law under this chapter.

<u>State Road</u>: Any highway designated as a state-maintained road by the Department of Transportation.

<u>Stop</u>: When required, complete cessation from movement.

Stop or Stopping: When prohibited, any halting, even momentarily, of a vehicle, whether occupied or not, except when necessary to avoid conflict with other traffic or to comply with the directions of a law enforcement officer or traffic control sign or signal.

<u>Stopped in Traffic</u>: Vehicle stopped in traffic at the time of the crash.

<u>Straight Truck</u>: Any truck on which the cargo unit and the motive power unit are located on the same frame so as to form a single, rigid unit.

<u>Street or Highway</u>: (a) The entire width between the boundary lines of every way or place of whatever nature when any part thereof is open to the use of the public for purposes of vehicular traffic; (b) The entire width between the boundary lines of any privately owned way or place used for vehicular travel by the owner and those having express or implied permission from the owner, but not by other persons, or any limited access road owned or controlled by a special district, whenever, by written agreement entered into under s. 316.006(2)(b) or (3)(b), a county or municipality exercises traffic control jurisdiction over said way or place; (c) Any area, such as a runway, taxiway, ramp, clear zone, or parking lot, within the boundary of any airport owned by the state, a county, a municipality, or a political subdivision, which area is used for vehicular traffic but which is not open for vehicular operation by the general public; or (d) Any way or place used for vehicular traffic on a controlled access basis within a mobile home park recreation district which has been created under s. 418.30 and the recreational facilities of which district are open to the general public.

<u>Swerving or Avoiding Due to Wind, Slippery Surface, Vehicle, Object, Non-Motorist in Roadway, Etc.</u>: Defensive driver action to defend against an apparent danger in, on, or due to the condition of the roadway or the presence of vehicle or object or non-motorist in the roadway in order to avoid a crash.

Tandem Axle: Any two axles whose centers are more than 40 inches but not more than 96 inches apart and are individually attached to or articulated from, or both, a common attachment to the vehicle, including a connecting mechanism designed to equalize the load between axles.

Tandem Trailer Truck: Any combination of a truck tractor, semitrailer, and trailer coupled together so as to operate as a complete unit.

Tandem Trailer Truck Highway Network: A highway network consisting primarily of four or more lanes, including all interstate highways; highways designated by the United States Department of Transportation as elements of the National Network; and any street or highway designated by the Florida Department of Transportation for use by tandem trailer trucks, in accordance with s. 316.515, except roads on which truck traffic was specifically prohibited on January 6, 1983.

Test Given, Results Unknown: Person administered test for drug/alcohol presence, but outcome of test not known.

<u>Test Refused</u>: Person refused to take drug/alcohol test.

Test Result: Outcome of test for drug presence indicating, if drugs present, which type is present.

Through Highway: Any highway or portion thereof on which vehicular traffic is given the right-of-way and at the entrances to which vehicular traffic from intersecting highways is required to yield right-of-way to vehicles on such through highway obedience to either a stop sign or yield sign, or otherwise in obedience to law.

<u>Through Traveled Way</u>: The portion of the roadway for the movement of vehicles, exclusive of shoulders and auxiliary lanes.

Tractor/Semi-Trailer: A truck tractor that is pulling a semi-trailer.

<u>Tractor/Triples</u>: A truck tractor that is pulling a single semi-trailer and two full trailers.

<u>Traffic</u>: Pedestrians, ridden or herded animals, and vehicles, streetcars, and other conveyances either singly or together while using any street or highway for purposes of travel.

<u>Traffic Circle/Roundabout</u>: An intersection of roads where vehicles must travel around a circle to continue on the same road or to any intersecting road.

Traffic Control Device- Inoperative or Missing: A traffic control device which is not working or is not present.

<u>**Traffic Control Signal**</u>: A device which controls traffic movements by illuminating systematically a green, yellow, or red light.

<u>Trafficway</u>: Any land way open to the public as a matter of right or custom for moving persons or property from one place to another.

<u>Trailer</u>: Any vehicle with or without motive power, other than a pole trailer, designed for carrying persons or property and for being drawn by a motor vehicle.

<u>Trailer License Plate Number</u>: The number or other characters, exactly as displayed, on the registration plate or tag affixed to the trailer.

<u>Trailer Registration State and Year</u>: The State, commonwealth, territory, foreign country, Indian nation, U.S. Government, etc. issuing the registration plate and the year of registration as indicated on the registration plate displayed on the trailer.

Transported to Medical Facility By: Type and identity of unit providing transport to medical facility receiving patient.

<u>Truck</u>: Any motor vehicle designed, used, or maintained primarily for the transportation of property.

Truck/Trailer: Any motor vehicle combination consisting of a single unit truck and a trailer (a vehicle designed for carrying property and so constructed that no part of its weight rests upon or is carried by the towing road vehicle.

<u>Truck Tractor</u>: Any motor vehicle designed and used primarily for drawing other vehicles and not so constructed as to carry a load other than a part of the weight of the vehicle and load so drawn.

Truck Tractor (Bobtail): A motor vehicle consisting of a single motorized transport device designed primarily for pulling semitrailers.

<u>Underride/Override</u>: An underride refers to a vehicle sliding under another vehicle during a crash. An Override refers to a vehicle riding up over another vehicle. Both can occur with a parked vehicle.

<u>Utility Pole</u>: A pole or post constructed for the primary function of supporting an electric line, telephone line or other electrical-electronic transmission line or cable.

Utility Zone: See Work Zone.

Van/Enclosed Box: A single-unit truck, truck/trailer, or tractor/semi-trailer having an enclosed body integral to the frame of the vehicle.

<u>Vehicle</u>: Every device, in, upon, or by which any person or property is or may be transported or drawn upon a highway, excepting devices used exclusively upon stationary rails or tracks.

<u>Vehicle Authorized Speed Limit</u>: Authorized speed limit for the vehicle at the time of the crash. The authorization may be indicated by the posted speed limit, blinking sign at construction zones, etc.

<u>Vehicle Body Type</u>: The general configuration or shape or a vehicle distinguished by characteristics such as number of doors, seats, windows, roof line, hard top or convertible.

Vehicle Configuration: Indicates the general configuration of vehicle.

<u>Vehicle Identification Number</u>: A unique combination of alphanumeric characters assigned to a specific vehicle and formulated by the manufacturer.

<u>Vehicle License Plate Number</u>: The number of other characters, exactly as displayed, on the registration plate or tag affixed to the vehicle. For combination trucks, vehicle plate number is obtained from the power unit or tractor.

<u>Vehicle Make</u>: The distinctive (coded) name applied to a group of vehicles by a manufacturer. This information also can be obtained separately from the Vehicle Registration File.

<u>Vehicle Model Year</u>: The year which is assigned to a vehicle by the manufacturer. Usually it is the year in which the model change occurs. This information also can be obtained separately from the Vehicle Registration File.

<u>Vehicle Registration State and Year</u>: The State, commonwealth, territory, foreign country, Indian nation, U.S. Government, etc. issuing the registration plate and the year of registration as indicated on the registration plate displayed on the vehicle.

Warning Signs: Signs used to warn traffic of existing or potentially hazardous conditions on or adjacent to a road.

Water (Standing, Moving): Water in the road either standing still or moving which is there because of flooding.

Weather Condition: The prevailing atmospheric conditions that existed at the time of a crash.

<u>Work Zone Area</u>: A section of road marked to warn motorists that construction, maintenance, repair or utility work is being done. A work zone extends from the first warning sign to the end construction (work) sign or the last traffic control device. Work zones may or may not involve workers or equipment on or near the road. A work zone may be stationary (such as repairing a water line) or moving (such as re-striping the centerline); it may be short term (such as pothole patching) or long term (such as building a new bridge.)

<u>Work Zone Related</u>: A crash that occurs in or near a work zone or involves vehicles slowed or stopped because of the work zone even if the first harmful event was before the first warning sign.

Worn, Travel-Polished Surface: A road surface which is well used and shinny.

Updated on 03/2015

Page 72

Canada and Mexico State and Country Codes Corrected to match Federal naming convention.

Updated on 12/2014

Page 3

It is important that those who investigate and complete traffic crash reports do so uniformly to ensure accuracy. <u>A crash</u> report must include a motor vehicle.

Page 23

Emergency Vehicle Use: This space indicates operation of any motor vehicle that is legally authorized by a government authority to respond to emergencies with or without the use of emergency warning equipment, such as a police vehicle, fire truck or ambulance while actually engaged in such response. Select '1: No' if the motor vehicle authorized by a government authority to respond to emergencies was not on an emergency response when involved in a crash. Select '2: Yes' only if the motor vehicle involved in the crash was on an emergency response, regardless of whether the emergency warning equipment was in use.

- Enter the Emergency Vehicle Use code in the space provided.

Emergency Vehicle Use		
1	No	
2	Yes	
88	Unknown	

Page 94

Moped: Any vehicle with <u>or without</u> pedals to permit propulsion by human power_having a seat or saddle for the use of the rider and designed to travel on not more than three wheels; with a motor rated not in excess of 2 brake horsepower and not capable of propelling the vehicle at a speed greater than 30 miles per hour on level ground; and with a power-drive system that functions directly or automatically without clutching or shifting gears by the operator after the drive system is engaged. If an internal combustion engine is use, the displacement may not exceed 50 cubic centimeters.

Page 95

Motor Vehicle: Any self-propelled vehicle not operated upon rails<u>*</u> or guide way, but not including any bicycle, motorized scooter, electric personal assistive mobility device, or moped.

* As a train is operated on rails, for the purposes of a crash report, it is not a motor vehicle.

Updated on 03/2014

Page 72

Canada and Mexico State and Country Codes Corrected to match Federal naming convention.